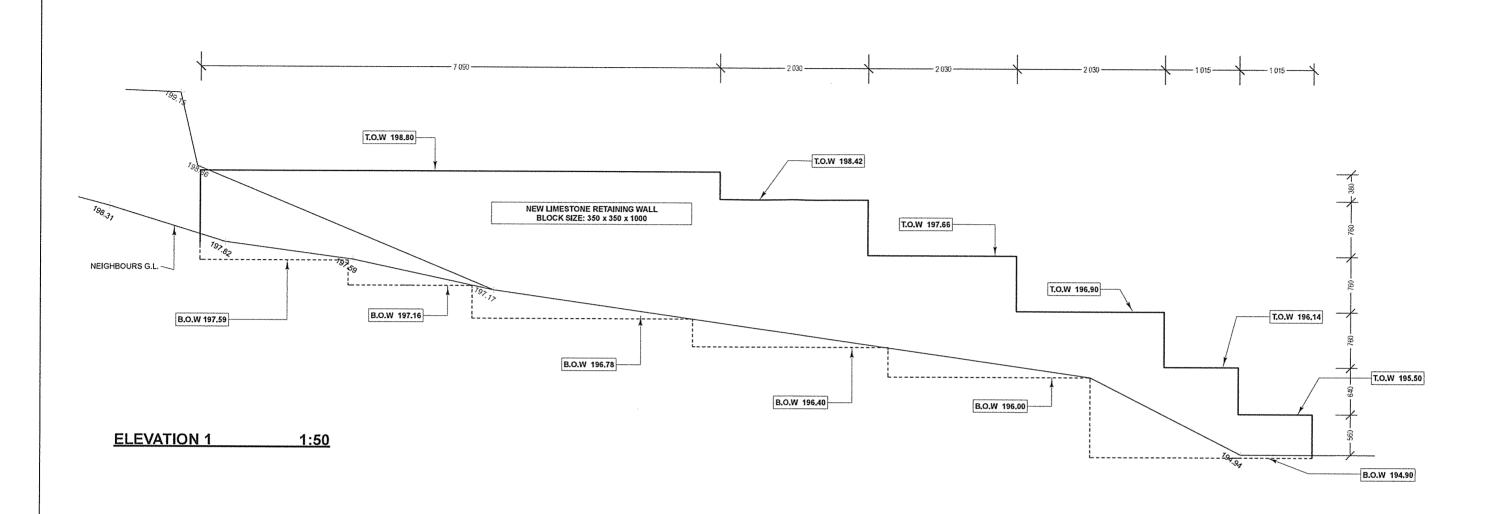

Ordinary Council Meeting - 28 August 2018 Attachments
10.1.1. Lot 95 (26) Sundew Road, Gooseberry Hill - Proposed Limestone Retaining
Wall3
10.1.1.1 Site Plan & Elevations
10.1.1.2. Site Photos5
10.1.2. Proposed Amendment No.100 - Lot 500 (27) Wandoo Road, Forrestfield -
'No Zone' (Road Reserve) to Residential R207
10.1.2.1. Scheme Amendment7
10.1.2.2. Applicant Scheme Amendment Request14
10.1.2.3. Existing Deposited Plan20
10.1.2.4. Proposed Deposited Plan - Subsequent Subdivision21
10.1.3. Local Planning Policy P-DEV 64 - Requirements for Local Planning Scheme
Amendments: Adoption for Public Advertising22
10.1.3.1. July 2018 Local Planning Scheme Policy22
10.1.4. Proposed Tavern - Lot 1 (21) Haynes Street, Kalamunda37
10.1.4.1. Development Plans37
10.1.5. Proposed Outbuilding (Shed) - Lot 16 (28) Davies Crescent, Gooseberry
Hill49
10.1.5.1. Development Plans49
10.1.5.2. Streetscape Views
10.1.6. Suburb Naming of the Forrestfield North District Structure Plan Area and
Future Train Station56
10.1.6.1. Forrestfield North District Strucure Plan Map56
10.1.6.2. 1574- Geographic-names-policies57
10.2.1. Quarterly Progress Report Against KPIs - April - June 2018197
10.2.1.1. Quarterly Report Progress Report Apr- Jun 2018197
10.2.1.2. KPI Scorecard July 17 - June 18219
10.4.1. Monthly Financial Statement to July 2018220
10.4.1.1. Statement of Financial Activity 31 July 2018220

10.4.1.2. Statement of Net Current Funding Position 31 July 2018	222
10.4.2. Debtors and Creditors Report for the Period Ended July 2018	223
10.4.2.1. Creditor Payments for the period ending 31 July 2018	223
10.4.2.2. Summary of Debtors for month of July 2018	260
10.4.2.3. Summary of Creditors for month of July 2018	262
10.4.3. Rates Debtors Report for the Period Ended July 2018	263
10.4.3.1. Rates Report July 2018	263
10.4.5. Kalamunda Bushfire Advisory Committee: Recommendations - July 2018	264
10.4.5.1. Bush Fire Advisory Committee Minutes 19 July 2018	264
10.4.5.2. File Note - Response to Council Resolution 26 June 2018	
(OCM111/2018)	270
10.4.5.3. Kalamunda Bush Fire Brigade Officer Group 2018	272
10.4.5.4. City of Kalamunda - Bush Fire Control Officer Appoinments	273
10.4.7. City of Kalamunda Submission: Perth Airport Major Development Plan	-
New Runway	274
10.4.7.1. City of Kalamunda Submission Summary Table	274
16.1. Tabled Documents	280
16.1.1. Kalamunda Aged Care Advisory Committee - Minutes 1 August 2018	280
16.1.2. Bush Fire Advisory Committee Minutes 19 July 2018	286
16.1.3. Written Planning Advice Form	292
16.1.4. Kalamunda Environmental Advisory Committee Minutes August 2018.	296
16.1.5. Letter from Mr Barrie Jones - Item 10.1.1 Lot 95 (26) Sundew Road,	
Gooseberry Hill – Proposed R	304











City of Kalamunda

Local Planning Scheme No.3

AMENDMENT NO. TBA

To rezone portion of Lot 500 Wandoo Road, Forrestfield from 'No Zone' to 'Residential' with an R20 density code

FORM 2A

Planning and Development Act 2005

RESOLUTION TO PREPARE AMENDMENT TO LOCAL PLANNING SCHEME

Local Planning Scheme No. 3 Amendment Number TBA

Resolved that the Local Government pursuant to section 75 of the *Planning and Development Act* 2005, amend the above Local Planning Scheme by:

To rezone portion of Lot 500 Wandoo Road, Forrestfield from No Zone to Residential R20.

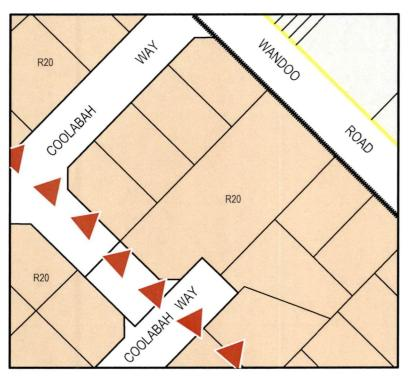
The amendment is standard under the provisions of the *Planning and Development (Local Planning Schemes) Regulations* 2015 for the following reason(s):

- The propsed amendment would have minimal impact on land in the scheme area that is not the subject of the amendment;
- The proposed amendment does not result in any significant environmental, social, economic or governance impacts on land in the scheme area;
- The proposed amendment is neither complex nor basic, as defined under Part 5 of the Planning and Development (Local Planning Schemes) Regulations 2015.

Dated this	_ day of	_ 20	
			(Chief Executive Officer)

SCHEME AMENDMENT MAP

CITY OF KALAMUNDA LOCAL PLANNING SCHEME No.3 AMENDMENT No.X



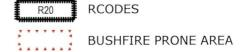
EXISTING ZONING

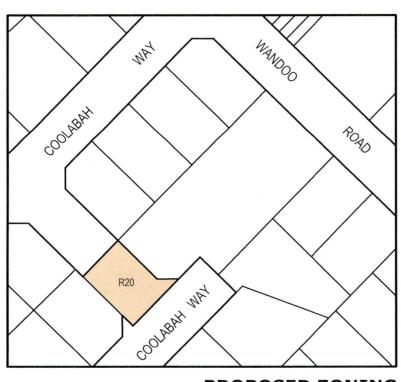
LEGEND

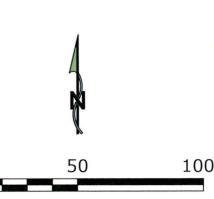
LOCAL SCHEME ZONES



OTHER CATERGORIES







PROPOSED ZONING

Planning and Development Act 2005 RESOLUTION TO SUPPORT LOCAL PLANNING SCHEME AMENDMENT

City of Kalamunda Local Planning Scheme No. 3 Amendment Number TBA

Resolved that the Local Government pursuant to section 75 of the *Planning and Development Act* 2005 support the above Local Planning Scheme by:

Rezoning a portion of Lot 500 (No. 27) Wandoo Road, Forrestfield from 'No Zone' to 'Residential' with an applicable density code of R20.

Planning and Development Act 2005 RESOLUTION TO SUPPORT LOCAL PLANNING SCHEME AMENDMENT

City of Kalamunda Local Planning Scheme No. 3 Amendment Number TBA

Resolved that the Local Government pursuant to section 75 of the *Planning and Development Act* 2005 support the above Local Planning Scheme by:

Rezoning a portion of Lot 500 (No. 27) Wandoo Road, Forrestfield from 'No Zone' to 'Residential' with an applicable density code of R20.

FORM 6A
COUNCIL ADOPTION
This standard Amendment was adopted by resolution of the Council of the City of Kalamunda at the Meeting of the Council held on the day of, 20
MAYOR
CHIEF EXECUTIVE OFFICER
COUNCIL RESOLUTION TO ADVERTISE
by resolution of the Council of the City of Kalamunda at the Meeting of the Council held on the day of, 20 proceed to advertise this Amendment.
MAYOR
CHIEF EXECUTIVE OFFICER
COUNCIL RECOMMENDATION
This Amendment is recommended for support by resolution of the City of Kalamunda at the Meeting of the Council held on the day of, 20 and the Common Seal of the City of Kalamunda was hereunto affixed by the authority of a resolution of the Council in the presence of:
MAYOR

WAPC ENDORSEMENT (r.63)

DELEGATED UNDER S.16 OF THE P&D ACT 2005

.....

CHIEF EXECUTIVE OFFICER

	DATE
	FORM 6A - CONTINUED
APPROVAL GRANTED	
	MINISTER FOR PLANNING
	DATE



Chief Executive Officer City of Kalamunda PO Box 42 Kalamunda WA 6926

1st June 2018

ATTENTION: PLANNING DEPARTMENT

Dear Sir / Madam,

RE: PROPOSED SCHEME AMENDMENT - LOT 500 (No. 27) WANDOO ROAD, FORRESTFIELD

On behalf of the owners of the above property, we seek the City's initiation of an Amendment to Local Planning Scheme No. 3 to rezone a 570m² portion from 'No Zone' (road reserve) to Residential R20.

The proposed rezoning is consistent with advice contained in WAPC's subdivision approval reference number 155121 for the subject property which states that the land identified as road reserve is no longer required. The rezoning will remove an anomaly of a proposed subdivided lot having a portion zoned Residential and another portion identified as road reserve, in favour of a single Residential zoning.

The 570m² portion of land identified as road reserve is owned by our clients. This portion is surplus to the current and future requirements of Coolabah Way and the lots within it which were created over 40 years ago. As a result there will be no impact on adjoining and nearby owners.

In support of the Amendment we enclose a report detailing the proposed in further detail in accordance with the City's requirements.

Can you please provide us with an invoice for the City's fee made out to Norman & Susan Wong c/- The Land Division.

Regards.

loel Carter



APPLICANT'S SCHEME AMENDMENT REPORT

1. INTRODUCTION

The landowners of Lot 500 (No. 27) Wandoo Road, Forrestfield seek to initiate an amendment to the City of Kalamunda's Local Planning Scheme No. 3 ('LPS 3') by:

Rezoning a portion of Lot 500 (No. 27) Wandoo Road, Forrestfield from 'No Zone' (identified as road reserve in LPS 3) to 'Residential' with an applicable density code of R20 as shown in the Scheme Amendment Map (Appendix 1).

The amendment will enable a proposed new subdivided lot to be entirely zoned Residential R20, rather than a complicated Residential R20 zoning / No Zone classification.

The proposed new subdivided lot is described as Lot 501 in draft Deposited Plan 412868 (**Appendix 2**).

Note: the land identified as road reserve in LPS 3 has never previously been created and forms part of Lot 500. This amendment is therefore not a road closure.

2. BACKGROUND

2.1 Location

Lot 500 is located in the eastern portion of Forrestfield in close proximity to Lesmurdie Falls Natinal Park. Land to the north and east of the subject site is zoned 'Special Rural' and land to the south and west is categorised by Residential zoned land. The surrounding land is established and has been developed according to applicable zoning / density classifications.

2.2 Land Description & Ownership

The subject land is legally described as Lot 500 on Deposited Plan 46029 on Certificate of Title Volume 1465, Folio 458 and is owned in fee simple by Norman & Susan Wong (see **Appendix 3** – Record of Certificate of Title).

14

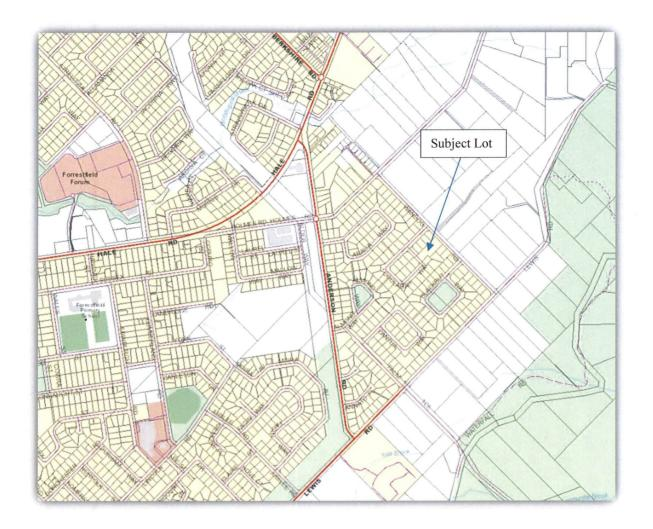


Figure 1 – Location Plan

2.3 Subdivision Approval

On the 2nd August 2017 the Western Australian Planning Commission ('WAPC') conditionally approved a subdivision of the subject land into 5 lots.

The submitted subdivision plan proposed the creation of 570m² of road reserve (extension of Coolabah Way) and a 500m² residential lot.

During the subdivision assessment process the Applicants for the subdivision (The Land Division) were advised by the WAPC that the City no longer required the 570m² road reserve. Consistent with this advice the following Conditions and Advice Notes were imposed in the WAPC's subdivision approval reference 155121:

Condition 1. The plan of subdivision be modified to amalgamate proposed Lot 1 and the proposed 570m² road to form a balance lot.

Advice Note 1. In regard to Condition 1, the landowner/applicant is advised that the proposed road reserve as identified on the approved plan of subdivision is no longer required by the Shire of Kalamunda. The applicant should discuss the possibility of a Local Planning Scheme Amendment with the City of Kalamunda. (emphasis added in bold).

Local Planning Scheme No.3 Amendment No.TBA

2.4 Physical Characteristics & Current Land Use

Lot 500 is generally rectangular in shape and comprises a total area of 3,555m². The land enjoys frontage to both Wandoo Road and Coolabah Way (see **Appendix 4** – Deposited Plan 46029).

The land has been developed with a residential house and various incidental outbuildings and improvements.

The 570m² portion of land to be rezoned is relatively flat and devoid of native vegetation. Dial Before You Dig investigations have concluded that there are no services located within this portion.



Figure 2 – Aerial Image

3 STRATEGIC AND STATUTORY FRAMEWORK

3.1 State Planning Context

3.1.1 Metropolitan Region Scheme

Lot 500 is classified 'Urban' zone under the Metropolitan Region Scheme (MRS). The proposal is therefore consistent with the zoning classification under the MRS.

3.1.2 State Planning Policies

3.1.2.1 SPP 3.7 – Planning in Bushfire Prone Areas

A portion of Lot 500 is identified as being within a 'Bushfire Prone Area' however this is not considered relevant to the proposal given that this was previously addressed as part of the subdivision assessment process prior to subdivision approval being issued.

More relevantly the 570m² portion of land to be rezoned is not identified as being within a 'Bushfire Prone Area'.

3.2 Local Planning Context

3.2.1 Local Planning Scheme

Under the terms of the City of Kalamunda's current operative Local Planning Scheme No.3 (LPS 3) the majority of Lot 500 is classified 'Residential' zone with a density coding of R20. The south eastern portion of the site (approx. 20m in width and 570m² in area) is identified for Road Reserve purposes.

4 AMENDMENT PROPOSAL

4.1 Proposed Rezoning

This amendment to LPS 3 proposes to rezone a portion of Lot 500 (No. 27) Wandoo Road, Forrestfield from 'No Zone' (road reserve) to 'Residential R20'.

4.2 Planning Justification

Based on the City's of Kalamunda's directive that the 570m² portion of land identified as Road Reserve is no longer required, the amendment will essentially remove an anomaly under LPS 3 where a proposed subdivided lot would have a dual Residential zoning / Road classification in favour of a standard Residential zoning across the entire lot. This will in turn simplify consideration and assessment for any future Building applications for the land.

Existing lots in Coolabah Way were created in 1975 & 1977 and therefore the existing road network has functioned in its current state for over 40 years without a 'short cut' through Lot 500. Given the relatively short length of Coolabah Way, it is agreed that the minor road extension (which would introduce intersections) is not necessary. The 570m² portion of land to be rezoned is therefore considered to be surplus to the current and future requirements of the established road network.

The 570m² portion of land to be rezoned is cleared and physically capable of being developed for residential purposes at the proposed density. Parent Lot 500 enjoys good access to the local and regional road network and is served by essential service infrastructure.

17

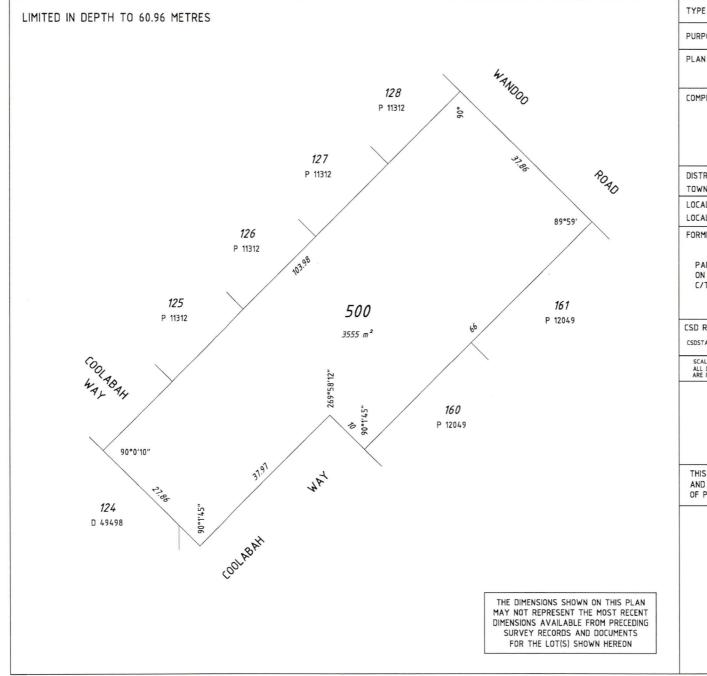
5 CONCLUSION

Pursuant to Section 75 of the Planning and Development Act we request Council adopt a standard amendment to LPS 3 by:

• Rezoning a 570m² portion of Lot 500 (No. 27) Wandoo Road, Forrestfield from 'No Zone' (road reserve) to 'Residential R20'.

The amendment will enable the proposed new subdivided lot to have a standard Residential zoning across the entire lot.

The amendment will have no impact on the amenity or character of the locality and is considerered to be consistent with orderly and proper planning.



TYPE	FREEH	HOLD		
PURPOSE	CONV	ERSION		
PLAN OF	LOT	500		
COMPILED FROM		a		
	D 153 D 514 P 113	23		HELD BY DLI IN DIGITAL FORM ONLY
DISTRICT TOWNSITE	SWAN	FILE		
LOCAL AUTHORITY LOCALITY		SHIRE OF KALAMUI FORRESTFIELD	NDA	
FORMER TENURE	1	RECORDED		
PART LOT 1449 ON D 15339 C/T 1465-458		ON INDEX BG34 (2) 23.21	R.B. PREPARED BY	21.6.2006 DATE
CSD REFERENCE		PUBLIC	P.W.K.	21.6.2006

THIS PLAN CREATED FOR CERTIFICATE OF TITLE LAND DESCRIPTION PURPOSES

1:500

THIS PLAN PROVIDES A GRAPHIC REPRESENTATION OF THE EXISTING LOT(S) AND ALLOCATES A WHOLE LOT(S) AND DESCRIPTION FOR THE CONVERSION OF PAPER CERTIFICATES OF TITLE TO THE DIGITAL REGISTER.



CSDSTATS\DP46029.CSD

SCALE @A3: ALL DISTANCES ARE IN METRES



CHECKED BY

10

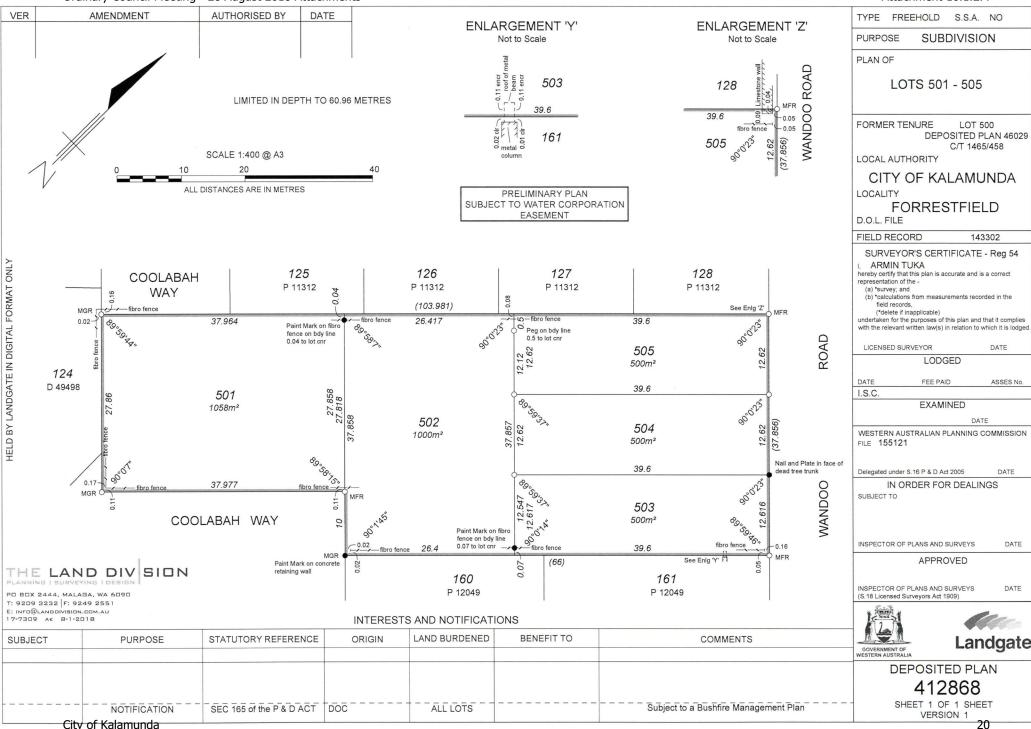
DATE

20 25

DEPOSITED PLAN

46029

SHEET 1 OF 1 EDITION 1 VERSION 1



Planning Policy P-DEV 64 - Requirements for Local Planning Scheme Amendments		
Management Procedure	Relevant Delegation	

Adopted	XXXX 2018	Next Review Date	XXXX 2019	

Purpose

The purpose of this Policy is to provide guidance on the level of detail the City requires as part of a Standard or Complex Amendment to the Local Planning Scheme.

1. Background and Introduction

In response to an increasing trend and demand for Local Planning Scheme Amendments, the City seeks to establish policy guidance with respect to the level of detail and information provided as part of a Local Planning Scheme Amendment Application. The Policy also establishes the timing in which the City and Council reviews, and then decides regarding the suitability of amending the Scheme.

2. Application of Policy

Local Planning Policy P-DEV 64 Requirements for Local Planning Scheme Amendments is operative throughout the City of Kalamunda.

3. Statutory Authority / Legal Status

This Policy has been prepared in accordance with Part 2, Clause 3 of the Schedule 2 of the *Planning and Development (Local Planning Scheme) Regulations 2015* (The Regulations)

(a) Relationship to Local Planning Scheme No.3

This policy is a planning policy prepared, advertised and adopted pursuant to Part 2 of the Regulations. The policy augments and is to be read in conjunction with the provisions of Local Planning Scheme No.3 (the Scheme) relating to development.

If there is a conflict between this local planning policy and the Scheme, then the Scheme shall prevail.

1

(b) Relationship to other state planning/ development control policies.

This policy has due regard to and should be read in conjunction with state planning policies. Of particular relevance to this policy are:

- i. State Planning Policy 1 State Planning Framework.
- ii. State Planning Policy 3.7 Planning in Bushfire Prone Areas
- (c) Relationship to other local planning policies

This policy has due regard to and should be read in conjunction with the City of Kalamunda's other local planning policies. Of particular relevance to this policy is:

 Local Planning Policy P-DEV 45 – Public Notification of Planning Proposals.

4. Policy objectives

- a) To provide guidance in respect to the process and level of detail required for a Local Planning Scheme Amendment based on whether the amendment is Basic, Standard or Complex as defined by the Regulations.
- b) To recognise the balance between the need for the community to be informed of, and to have reasonable opportunity to provide input into Local Planning Scheme Amendments, and the timely and accurate determination of those amendments.
- c) To provide a consistent approach on the circumstances when the City receives a Local Planning Scheme Amendment, the level of detail required and at what stage of the process this information will be requested to be submitted.
- d) To ensure applicants provide sufficient detail so that the City and Council can understand the likely extent of any proposed development and amenity impacts, and therefore determine whether a Local Planning Scheme Amendment is deemed appropriate.
- e) To provide a practical administrative process of Local Planning Scheme Amendments.

5. Policy Measures

a) Part 5 of the Regulations establishes the provisions for amending the Local Planning Scheme and distinguishes the following:

- Basic Amendment
- Standard Amendment
- Complex Amendment

Appendix B outlines the differences between the three different Scheme Amendment types.

b) The Regulations outline the specific process for the various types of amendments, the mechanisms for advertising and the requirements of when the application is required to be forwarded to the Western Australian Planning Commission (WAPC).

The requirement of this policy applies to Standard and Complex Amendments only and does not apply to Basic Amendments.

c) The Scheme provides the ability for landowners to apply for additional or special uses in accordance with Clause 4.5 "Additional Uses" and Clause 4.7 "Special Use Zones"

'An additional use is a land use that is permitted on a specific portion of land in addition to the uses already permissible in that zone that applies to the land.'

'A Special Use Zone applies to specific categories of land use which do not comfortably sit within any other zone within the Scheme.'

For example, in Rural Zones, "Place of Worship" is an "X" land use which means that it is prohibited within that zone. LPS 3 provides an ability for an applicant to apply for a Local Planning Scheme Amendment for an Additional or Special Use which provides the City with the ability to assess the merits of that use. The provisions of this policy provide further clarification regarding the level of detail and information submitted with an application to amend the Scheme for the purposes of an Additional Use or a Special Use Zone.

This Policy only applies to applications for a Scheme amendment where there is a change of use to the land and/or where there is the potential for new built form and associated activities and where these changes are likely to have an impact on the amenity of the existing and future local community.

Policy Statement

2. Land Use Scoping Statement and Concept Master Plan

a) Land Use Scoping Statement.

When considering a Scheme Amendment which seeks to change a land use or apply an additional land use, the Council may be faced with a decision whether to support the amendment without knowing what the anticipated built form or amenity outcome for that site, or the impact the amendment may have in terms of the surrounding community. To improve the decision-making process, the City will require an applicant to provide a Land Use Scoping Statement. This document is required to be submitted upon initial lodgement of the amendment application and will form part of the application information presented to Council when it is request to adopt the amended for the purposes of public advertising.

The Land Use Scoping Statement is a report which is intended to provide the City with a level of background information addressing core land use planning issues and to provide Council with a greater level of detail regarding intended outcomes. The Statement is required to address but is not limited to the following land use and planning related issues:

i. Scale and Intensity of Use

The extent of the proposed use in terms of the types of proposed activities, the number of people occupying and/or attending the development, any proposed major fixtures or events during the calendar year, the likely hours of operation, and the proximity to other habitable land uses.

ii. Streetscape

The extent to which any subsequent future development will likely alter the desired and/or existing streetscape of the immediate area of the proposed Scheme Amendment. It is noted that *Applications for development which include new buildings will be assessed in accordance with the Scheme and in accordance with the R Codes where abutting or within a residential zoned area.*

iii. Tree Preservation.

The extent to which the proposed amendment and any subsequent future development will result in the loss of any significant trees or other natural vegetation which will be required to be cleared. Where trees are proposed to be removed, details are to be provided on a site plan, showing where the tree or vegetation is native and above 300mm in trunk diameter. A report shall be provided by a suitably qualified environmental consultant to determine the health of the tree and if it hosts any natural fauna, and where there is clearing of natural vegetation proposed, a flora and fauna study will also be required.

iv. Open Space

Where relevant, the extent of preservation of areas of useable on-site open space to be maintained as part of the proposal and any subsequent future development.

v. Site Limitation or Constraints

Outline and address any special limitations on the development of the land by its size, shape or environmental/geographical feature.

vi. Prevailing Amenity

The likely amenity impacts that could arise from approval of the application, including noise, any proposed traffic and parking issues, or scale of any proposed development.

The applicant is required to analyse the context in which the application for Scheme Amendment will impact on prevailing amenity as it relates to anticipated land use outcomes. This may include such factors as:

- Noise Attenuation
- Dust and Odour
- Environmental Impact
- Traffic Impact
- Safety and security

b) Concept Master Plan

Applicants are also required to include written details in their application regarding the likely future staging of any development or growth of activities in the form of an illustrative Concept Master Plan upon initial lodgement.

When applying for an additional use or special use via a Scheme Amendment, a Concept Master Plan shall be submitted with the request to amend the Scheme outlining the likely or desired overall development of the site and including each relevant stage as applicable.

The details of the Concept Master Plan may include but is not limited to the following:

i) Location of Buildings

Indicative location of all proposed buildings, car parking and access on a scaled plan.

ii) Incidental and Additional Uses

Proposed likely incidental or additional uses. The applicant is required to specify those uses, and if details are known, provide a list of those uses and likely operating timeframes.

iii) Concept Drawings

Conceptual drawings for any proposed buildings, or modifications to any existing buildings. Concept plan for the entire property including any staging.

iv) Traffic Assessment

A preliminary Traffic Impact Statement to be provided undertaken by a suitably qualified traffic engineering consultant.

v) Effluent Disposal

An effluent management statement is to be provided, where not connected to reticulated sewer. Where applicable, the applicant is required to provide a statement and/or plan demonstrating effluent disposal can be achieved.

vi) Stormwater Disposal

Where applicable the applicant is required to provide a statement and/or plan demonstrating stormwater disposal can be achieved.

vii) Car Parking

A preliminary car parking strategy, including overflow parking provisions contained on-site, where applicable, is to be provided.

viii) Bushfire Management

Bushfire Contour mapping or Bushfire Attack Level Assessment (BAL) for the site or the area subject to Scheme amendment. (Note that depending on the land uses proposed and the future/anticipated development outcomes a Bushfire Management Plan and Emergency Evacuation Plan may form part of a Condition of approval for the Scheme Amendment.)

ix) Noise Management

A noise impact assessment may be required to be provided undertaken by a suitably qualified acoustic consultant where the City deems that the proposed land use may conflict with or affect surrounding or adjacent existing and proposed land uses. A Noise Management Plan may be required to be submitted.

c) It is noted that the Concept Master Plan and Land Use Scoping Statement relate to preliminary and indicative proposals only. As such the submitted details may be amended through the Development Application Stage. It is noted however, that where a proposal for development deviates significantly from the Concept Master Plan and the Land use Scoping Statement, the City is unlikely to support the development without substantial reasoning and sound planning justification.

3. Matters to be Considered

The following matters will be given consideration in the assessment of applications for a Local Planning Scheme Amendment.

a) The likely impact of the proposed scheme amendment on the prevailing amenity and character of the immediate and surrounding area based on established planning principles.

- b) Any structure plan, activity centre plan or local development plan that relates to the development.
- c) Whether adequate provision has been made for the landscaping of the land to which the application relates and whether any trees or other vegetation on the land should be preserved.
- d) The amount of traffic likely to be generated by the development, particularly in relation to the capacity of the road system in the locality and the probable effect on traffic flow and safety.
- e) Any report of the review of the local planning scheme that has been published under the Regulations.

4. Variations to the Policy

Where a variation is applied consideration to Clause 3 "Matters to be considered" shall be referenced.

Any variation to the requirements of this policy or items contained in Clause 2 will require the applicant to provide additional justification demonstrating how the proposal will not adversely affect adjoining property owners, the streetscape or the amenity of the locality, with reference to Clause 3 – 'Matters to be Considered' of this policy.

Explanatory Notes

(1)

Related Local Law			
Related Policies	State Planning Policy 1 – State Planning Framework. State Planning Policy 3.7 Planning in Bushfire Prone Areas Local Planning Policy P-DEV 45 – Public Notifications of Planning Proposals		
Related Budget Schedule			
Legislation	Planning and Development Act 2005, Planning and Development Act (Local Planning Schemes) Regulations 2015		
Conditions			
Authority			
Adopted	Next Review Date		

APPENDIX A – EXPLANATORY INFORMATION

WHAT IS A TOWN PLANNING SCHEME?

Local Planning Schemes are made under Part 5 of the *Planning and Development Act 2005*, which sets out the general objectives of schemes, the matters which may be addressed and the requirements for review.

Where schemes involve the zoning or classification of land, they are required to reflect the *Planning and Development (Local Planning Scheme) Regulations 2015*. Importantly, there are some sections of the scheme which are 'deemed provisions' and cannot be changed.

Schemes include a variety of zones and accompanying statutory planning provisions which combine to provide for control of land use and development. This combination reflects a set formula of land use possibilities and zoning arrangements, with the intent being that the formula achieves the aims of the Scheme, which itself is derived from the strategic vision of the Local Planning Strategy.

WHAT IS A SCHEME AMENDMENT?

From time to time, it becomes necessary to amend the City's Local Planning Scheme No. 3 (the Scheme). When a change is proposed or made to the Scheme, it is referred to as a Scheme Amendment. These changes can be proposed by landowners, the City itself or State Government agencies. The decision to initiate a Scheme Amendment is however at the discretion of the City (which has no appeal rights), and once initiated the City becomes responsible for progressing a Scheme Amendment through to the Western Australian Planning Commission and ultimately the Minister for Planning.

Scheme amendments occur for a variety of different reasons including:

- a change in zoning to accommodate development;
- a change in the residential density coding to increase residential density;
- a change in the Scheme's wording to ensure more effective planning;
- to implement the strategic vision of the Local Planning Strategy; or
- to ensure orderly and proper planning.

SPOT REZONING

The planning system has a general presumption against changing the zoning of individual lots ('spot rezoning') independent of a broader zoning or local planning strategy. Scheme Amendment requests should relate to a broader, more logical area, or be considered as part of a major Scheme review in the interests of orderly and proper planning.

SHOULD I ENGAGE A TOWN PLANNING CONSULTANT?

Given the complexity of the Scheme Amendment process, it is usually advisable for an applicant to engage a suitably experienced Planning Consultant who can fully address all relevant issues in the initial Scheme Amendment request and subsequent stages including the requirements of the Scheme amendment report as outlined in **Appendix A**.

SCHEME AMENDMENT FEE

Fee estimates are calculated in accordance with the *Planning and Development Regulations 2009*. Upon lodgement of a Scheme Amendment and prior to a Scheme Amendment being initiated by Council at an Ordinary Meeting the minimum fee is to be paid to the City of Kalamunda. The applicable fee is calculated by estimating the staff time and resources necessary to process and consider the Scheme Amendment. The applicant will be provided with an appropriate acknowledgment letter and invoice by the City at this stage.

The following minimum fees apply to each type of Scheme Amendment:

Standard Amendment: \$2,500Complex Amendment: \$5,000

Please note that the fees may vary according to the complexity of the amendment proposed and any additional hours logged by City staff.

A record of costs will be kept in accordance with the *Planning and Development Regulations 2009*.

SCHEME AMENDMENT PROCESS

Section 75 of the *Planning and Development Act 2005* provides for local governments to amend a local planning scheme. A Scheme Amendment becomes operative when approved by the Minister for Planning and published in the Government Gazette.

The procedure for amending a Town Planning Scheme is set out in the State Government's *Planning and Development (Local Planning Schemes) Regulations 2015.*

There are different timeframes applicable depending on whether the amendment is categorised as a Basic, Standard or Complex amendment. The descriptions of these amendments are described in **Appendix B.**

The Scheme Amendment process and timelines are set out in **Appendix C.**

APPENDIX A

RECOMMENDED TABLE OF CONTENTS FOR SCHEME AMENDMENT REPORT

The following 'Table of Contents' and 'Table of Figures' aims to guide applicants in the preparation of their Scheme Amendment proposal report. The City strongly recommends that applicants follow this standard format, as it will assist in ensuring that all relevant information is included within the report. It should be noted however that this list is not definitive and additional sections and/or figures may be required in relation to specific amendment proposals. In some cases, the information may not be required if it has no relevance to the proposed scheme amendment. If uncertain, please contact Strategic Planning to discuss. *Note: Five (5) copies of Scheme Amendment document are required should Council resolve to initiate the Amendment.

Table of Contents

1. Introduction

- 1.1. Site Details1.2. Proponent1.3. Land Ownership
- 2. Strategic and Statutory Framework
 - 2.1. State Planning Context
 - 2.1.1. Metropolitan Region Scheme
 - 2.1.2. State Planning Policies
 - 2.1.3. State Planning Strategies
 - 2.2. Local Planning Context
 - 2.2.1. Local Planning Scheme
 - 2.2.2. Local Planning Policies
 - 2.2.3. Local Planning Strategies

3. Site Analysis

- 3.1. Topographical Features
- 3.2. Land Capability
- 3.3. Native Vegetation
- 3.4. Native Fauna
- 3.5. Conservation Areas
- 3.6. Watercourses and Wetlands
- 3.7. Hydro-geological Conditions
- 3.8. Aboriginal and European Heritage
- 3.9. Infrastructure Availability

4. Amendment Proposal and Type

- 4.1. Amendment Specifications/Type (Basic/Standard/Complex)
- 4.2. Rationale for Amendment
- 4.3. Future Development Proposal

5. Conclusions

References

Table of Figures

- Figure 1: Location Map
- Figure 2: Land Ownership
- Figure 3: Metropolitan Region Scheme Zoning Figure 4: Town Planning Scheme No.3 Zoning
- Figure 6: Topographical and Environmental
 - Features
- Figure 7: Aboriginal and European Heritage Sites
- Figure 8: Opportunities and Constraints
- Figure 9: Proposed Amendment(s) to Town Planning Scheme No. 3 Mapping
- Figure 10: Proposed Future Development or
 - Subdivision

10

APPENDIX B

Extracted from Regulation 34 of the Planning and Development (Local Planning Schemes) Regulations 2015

CATEGORIES OF SCHEME AMENDMENTS

basic amendment means any of the following amendments to a local planning scheme —

- a) an amendment to correct an administrative error;
- b) an amendment to the scheme so that it is consistent with the model provisions in Schedule 1 or with another provision of the local planning scheme;
- c) an amendment to the scheme text to delete provisions that have been superseded by the deemed provisions in Schedule 2;
- d) an amendment to the scheme so that it is consistent with any other Act that applies to the scheme or the scheme area;
- e) an amendment to the scheme so that it is consistent with a State planning policy;
- f) an amendment to the scheme map to include a boundary to show the land covered by an improvement scheme or a planning control area;
- g) an amendment to the scheme map that is consistent with a structure plan, activity centre plan or local development plan that has been approved under the scheme for the land to which the amendment relates if the scheme currently includes zones of all the types that are outlined in the plan;
- h) an amendment that results from a consolidation of the scheme in accordance with section 92(1) of the Act;
- i) an amendment to the scheme so that it is consistent with a region planning scheme that applies to the scheme area if the amendment will have minimal effect on the scheme or landowners in the scheme area;

complex amendment means any of the following amendments to a local planning scheme

- a) an amendment that is not consistent with a local planning strategy for the scheme that has been endorsed by the Commission;
- b) an amendment that is not addressed by any local planning strategy;
- c) an amendment relating to development that is of a scale, or will have an impact, that is significant relative to development in the locality;
- d) an amendment made to comply with an order made by the Minister under section 76 or 77A of the Act;
- e) an amendment to identify or amend a development contribution area or to prepare or amend a development contribution plan;

11

standard amendment means any of the following amendments to a local planning scheme

- a) an amendment relating to a zone or reserve that is consistent with the objectives identified in the scheme for that zone or reserve;
- b) an amendment that is consistent with a local planning strategy for the scheme that has been endorsed by the Commission;
- c) an amendment to the scheme so that it is consistent with a region planning scheme that applies to the scheme area, other than an amendment that is a basic amendment;
- d) an amendment to the scheme map that is consistent with a structure plan, activity centre plan or local development plan that has been approved under the scheme for the land to which the amendment relates if the scheme does not currently include zones of all the types that are outlined in the plan;
- e) an amendment that would have minimal impact on land in the scheme area that is not the subject of the amendment;
- f) an amendment that does not result in any significant environmental, social, economic or governance impacts on land in the scheme area;
- g) any other amendment that is not a complex or basic amendment.

32

APPENDIX C

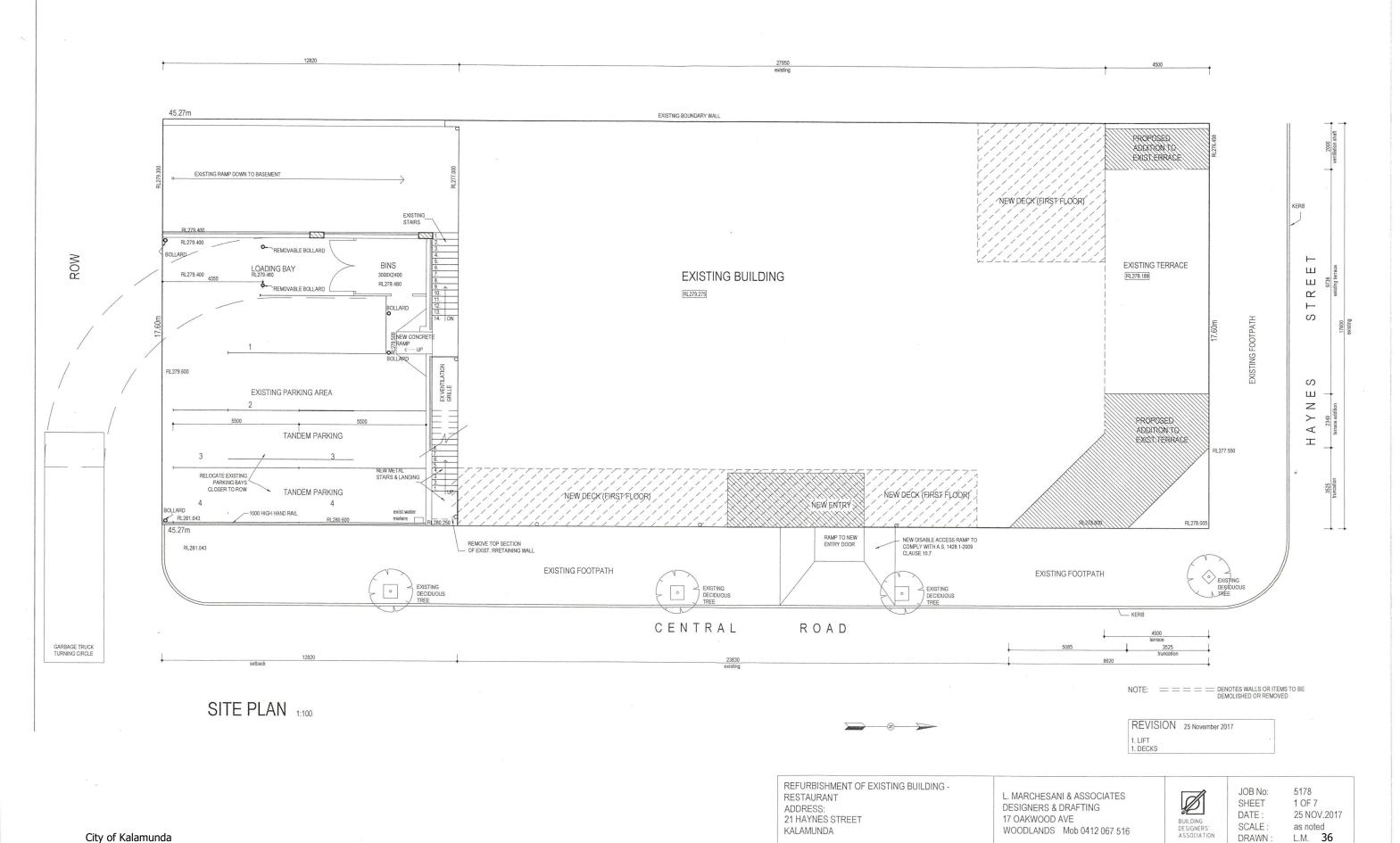
LOCAL PLANNING SCHEME AMENDMENTS PROCESS AND INDICATIVE TIMELINES

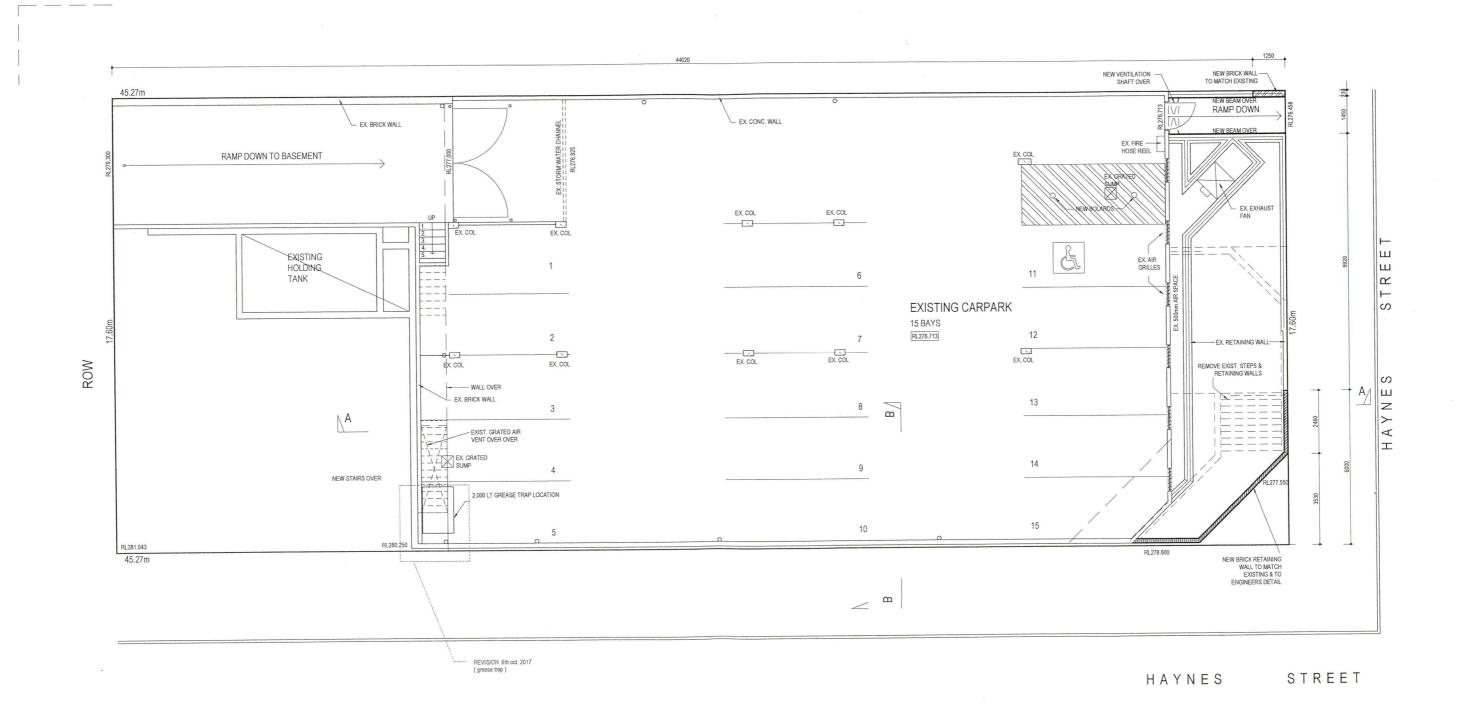
Action			Approximate timeframe		
		Basic	Standard	Complex	
1.	Preliminary discussion Applicant and City officers discuss merits of proposal prior to formal lodgement	(not included in this timeframe estimate)			
2.	Scheme Amendment request lodged Request acknowledged, registered electronically, allocated to officer and fee determined	1 week			
3.	Internal Assessment Subject to receipt of fee, Scheme Amendment request referred to internal departments for comment. Officer to consolidate comments and provide response to applicant requesting modifications/more information (if required)		3 weeks		
4.	Council Report and Resolution Officer prepares report to Council for consideration to initiate Scheme Amendment. Council resolve whether to initiate Amendment (with or without modifications) or not to proceed with the Amendment. (Note: Ordinary Council Meetings are held on a monthly basis except January)	4 weeks			
5.	Referral to Environmental Protection Authority (EPA) and Western Australian Planning Commission (WAPC) Upon receipt of satisfactory documents, Scheme Amendment referred to EPA for comment and approval to advertise. All amendments are sent to WAPC, if complex for consent to advertise (others as FYI)	4 weeks	4 weeks	6 weeks	
6.	Advertising Following receipt of consent to advertise from EPA, Scheme Amendment is advertised via local newspaper, letters to affected landowners and service	N/A	42 days	60 days	

Act	Action Approximate timeframe			ne
		Basic	Standard	Complex
	authorities/government agencies, on City's website, within City buildings and signs on site (if required).			
7.	Assess Submissions			
	Officer assesses any submissions received during advertising period and	N/A	1 w	eek
	prepares a schedule of submissions to supplement report to Council.			
8.	Council Report			
	Officer prepares report to Council with recommendation to either proceed with final approval, proceed with modification, not to proceed.	N/A	4 we	eeks
9.	Council Decision			
	Council resolve to either adopt, adopt with modifications or refuse Scheme		1 week	
	Amendment. Officer notifies applicant and submitters of Council resolution.			
10	Referral to WAPC			
	Scheme Amendment referred to WAPC for Minister for Planning consideration.		1 week	
11	Minister for Planning Decision			
•	Minister for Planning may approve, approve with modification or refuse Scheme Amendment. If major modifications are required, re-advertising of Scheme Amendment may occur at this stage.	42 days	60 days	90 days
12	Final Approval and Gazettal			
	If Minister for Planning grants approval, Scheme Amendment is published in the Government Gazette (date when amendment legally comes into effect). Officer notifies applicant and submitters of Scheme Amendment gazettal.		3 weeks	
Tat		23 weeks	32 weeks	41 weeks
Tot	al	(<6mths)	(8mths)	(~10mths)

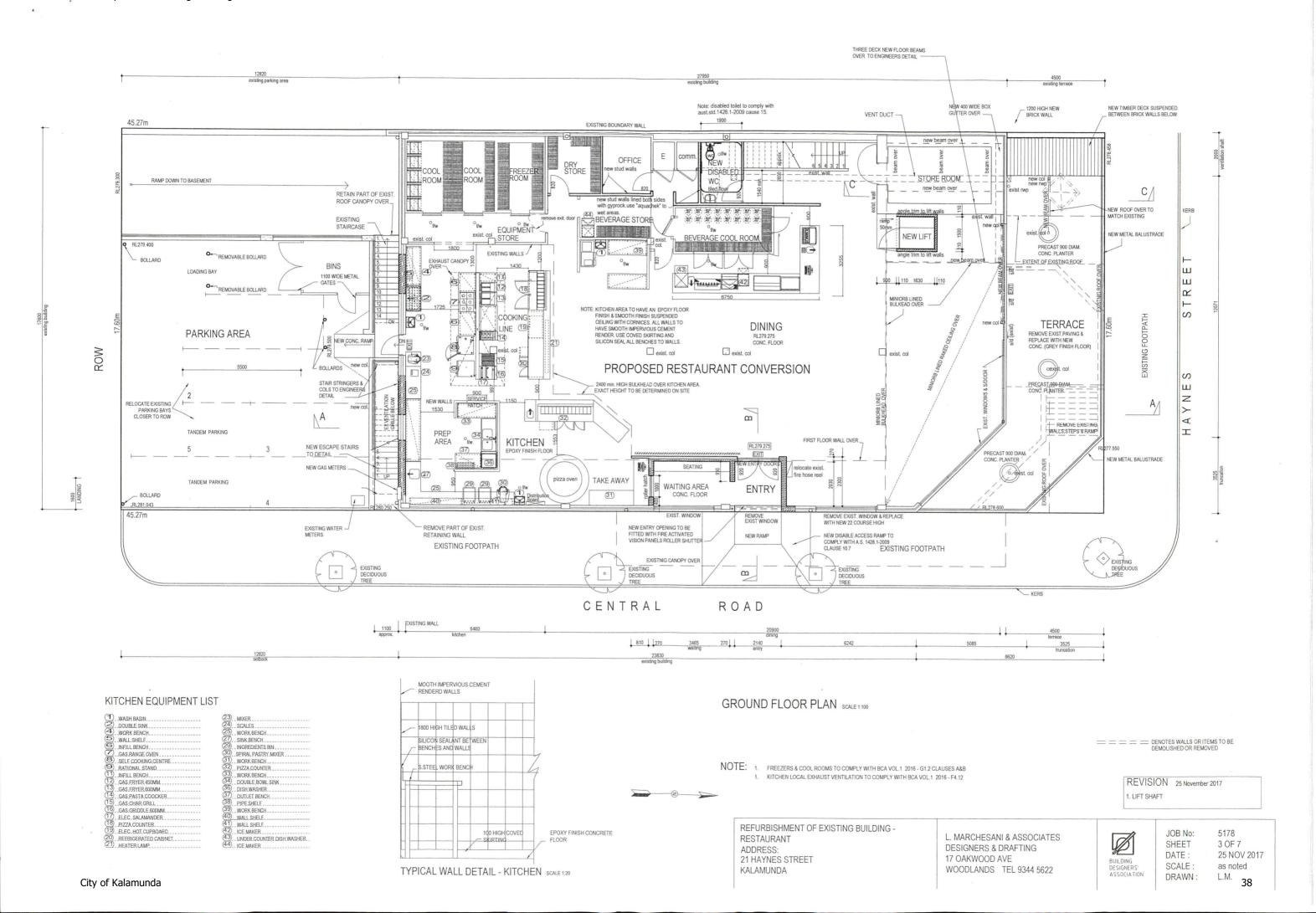
PLEASE NOTE:

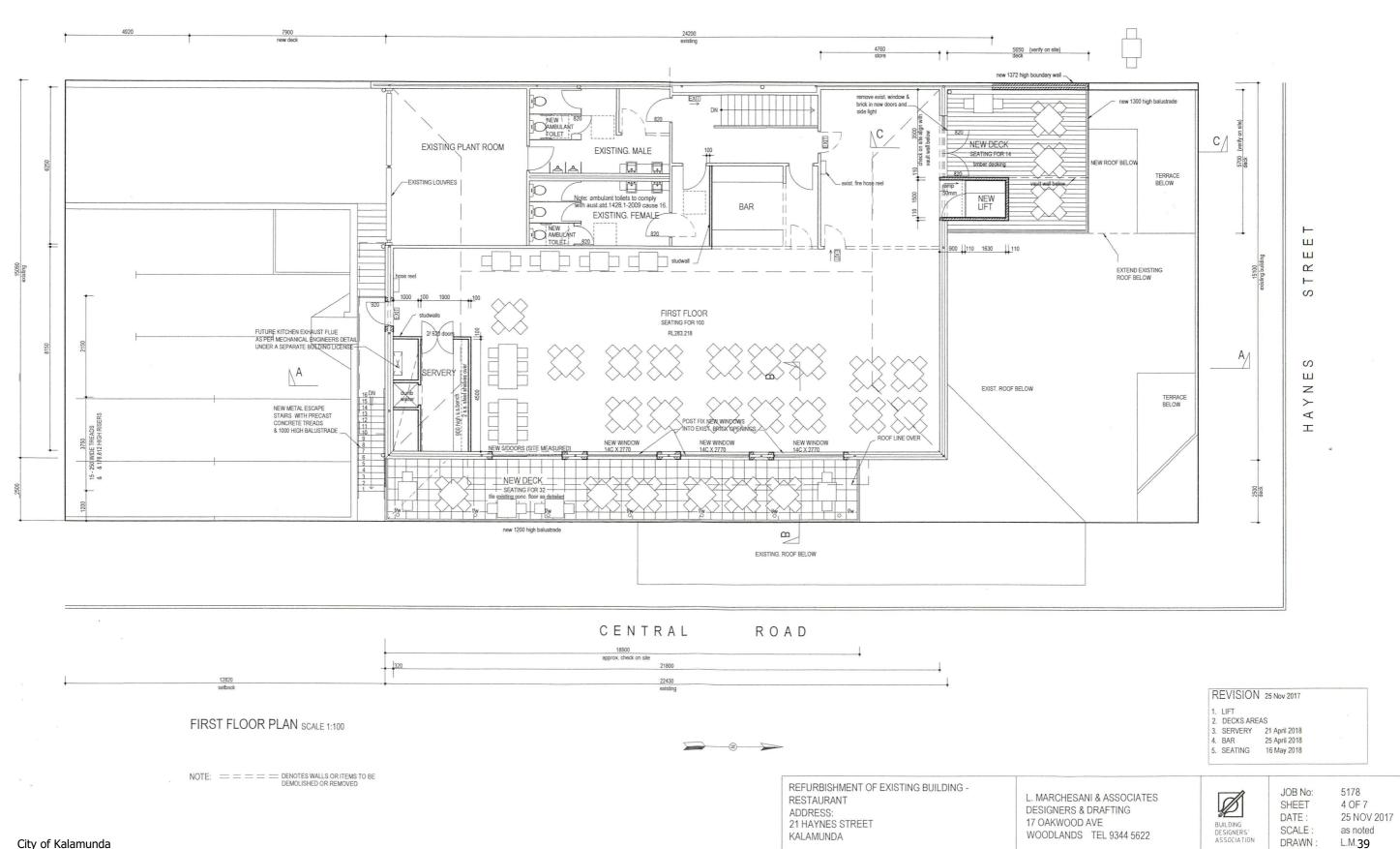
The information contained herein is a guide only. It is recommended that the advice and assistance of the City's Approval Services be sought in conjunction with any enquiries concerning proposals to amend Local Planning Scheme No. 3 or rezone land within the City. Some timeframes may vary if complex issues arise or where applicants do not return information in a timely manner.

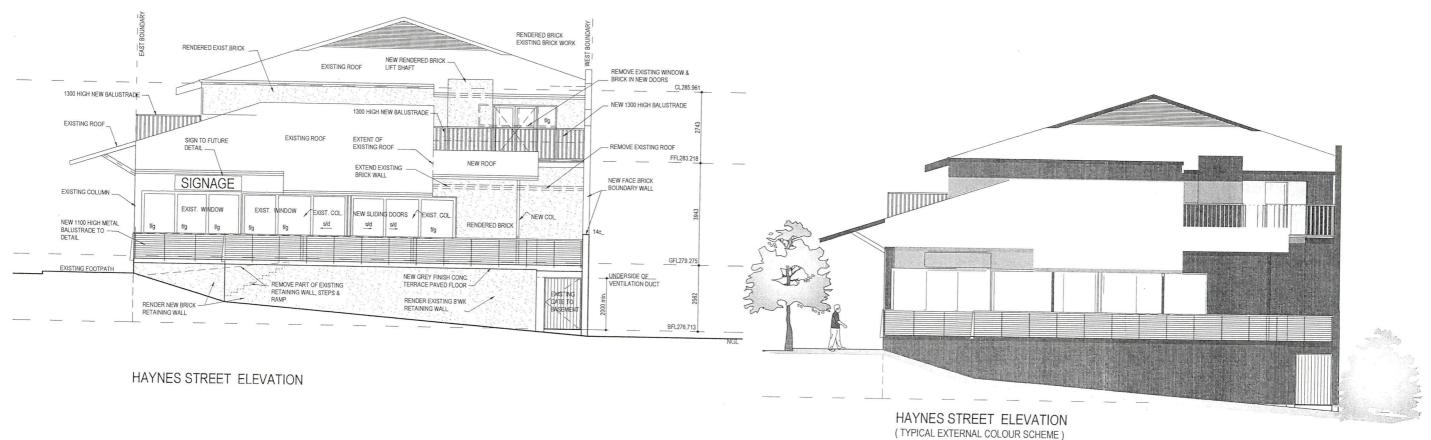


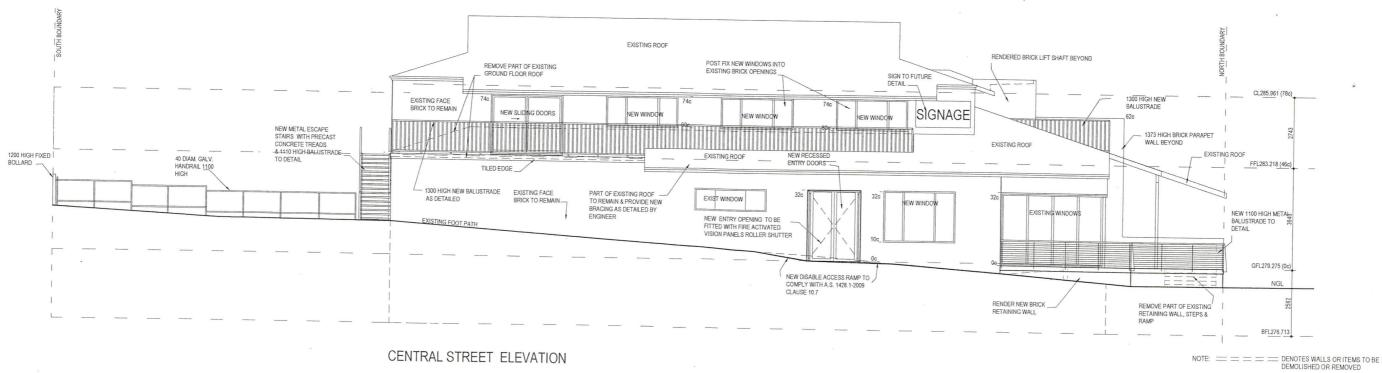


17 OAKWOOD AVE









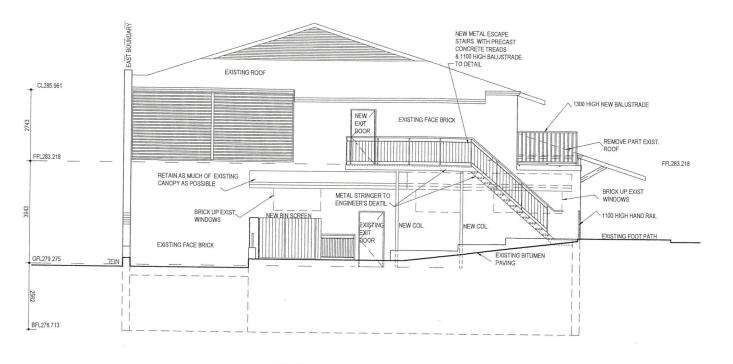
REFURBISHMENT OF EXISTING BUILDING RESTAURANT
ADDRESS:
DESIGNERS & DRAFTING
175 MAIN STREET
KALAMUNDA
OSBORNE PARK
TEL 9344 5622

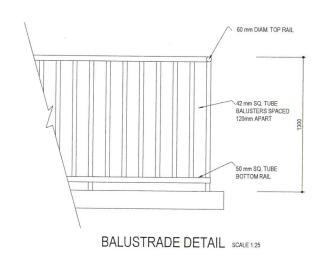
BUILDING DESIGNERS' ASSOCIATION

1. LIFT SHAFT 2. DECKS

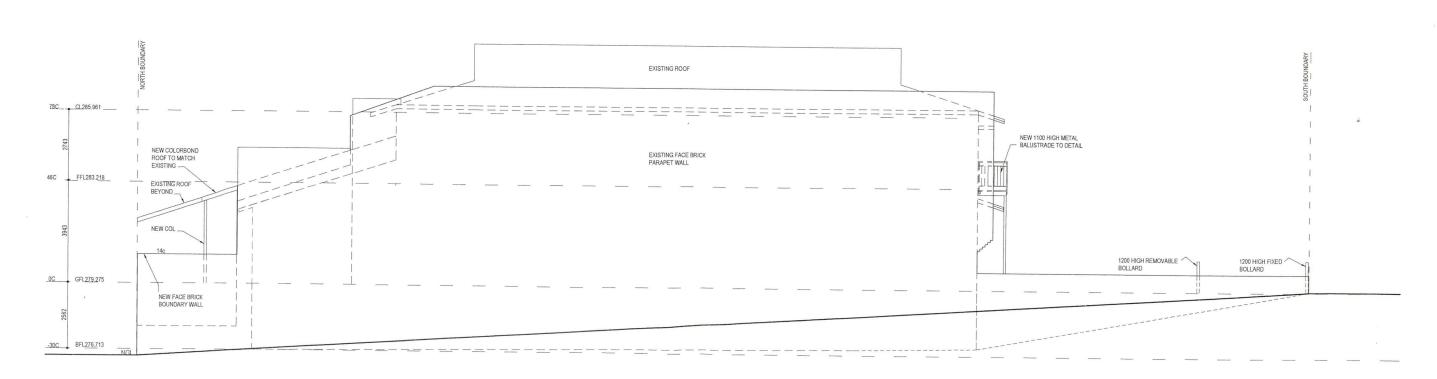
JOB No: 5178
SHEET 5 OF 7
DATE: 25 NOV 2017
SCALE: 1:100
DRAWN: L.M. 40

REVISION 25 November 2017





SOUTH ELEVATION SCALE 1:100



WEST ELEVATION SCALE 1:100

NOTE: ___ _ _ DENOTES WALLS OR ITEMS TO BE DEMOLISHED OR REMOVED

REVISION 25 November 2017

1. LIFT SHAFT
2. DECKS

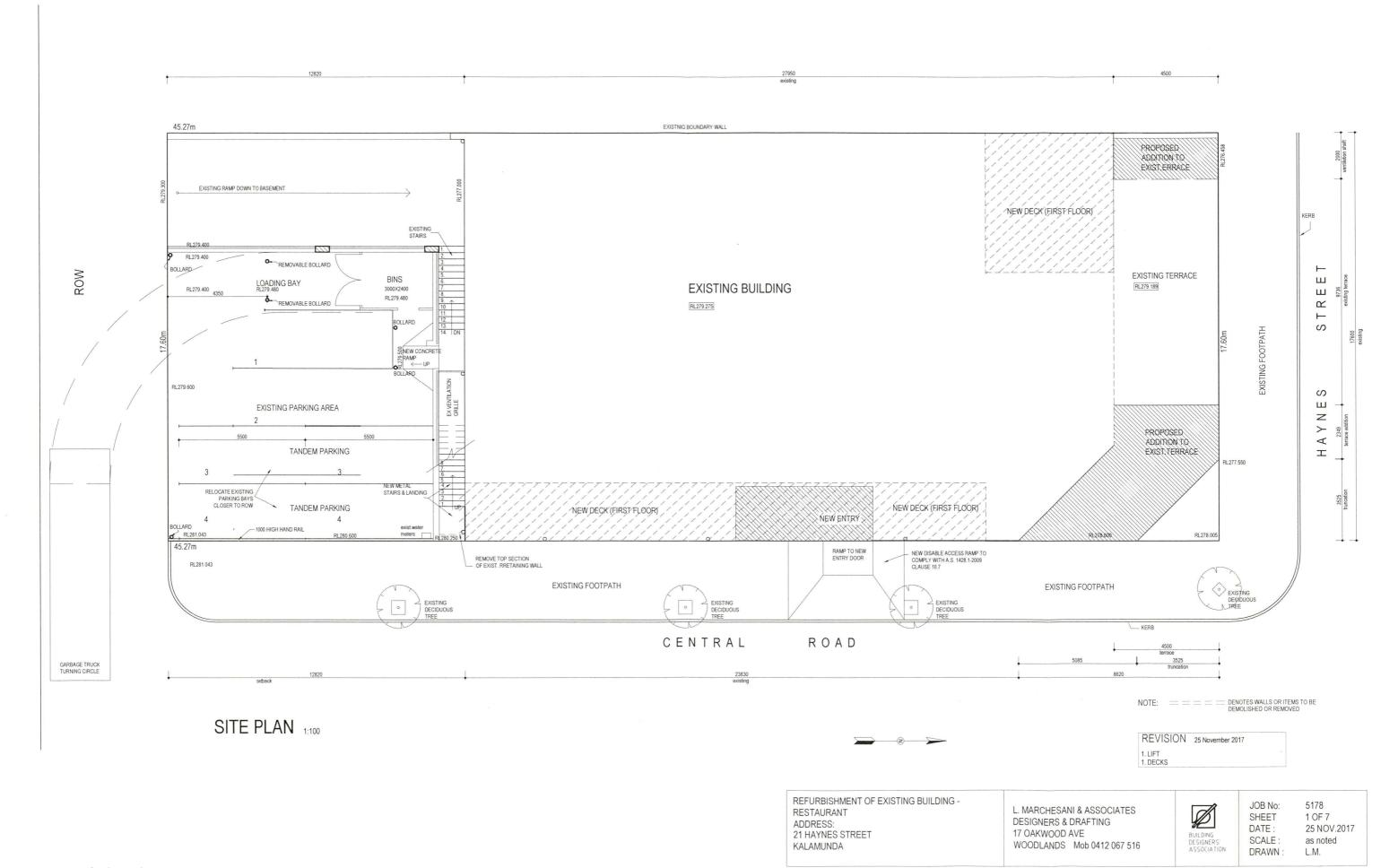
REFURBISHMENT OF EXISTING BUILDING -RESTAURANT ADDRESS: 21 HAYNES STREET KALAMUNDA

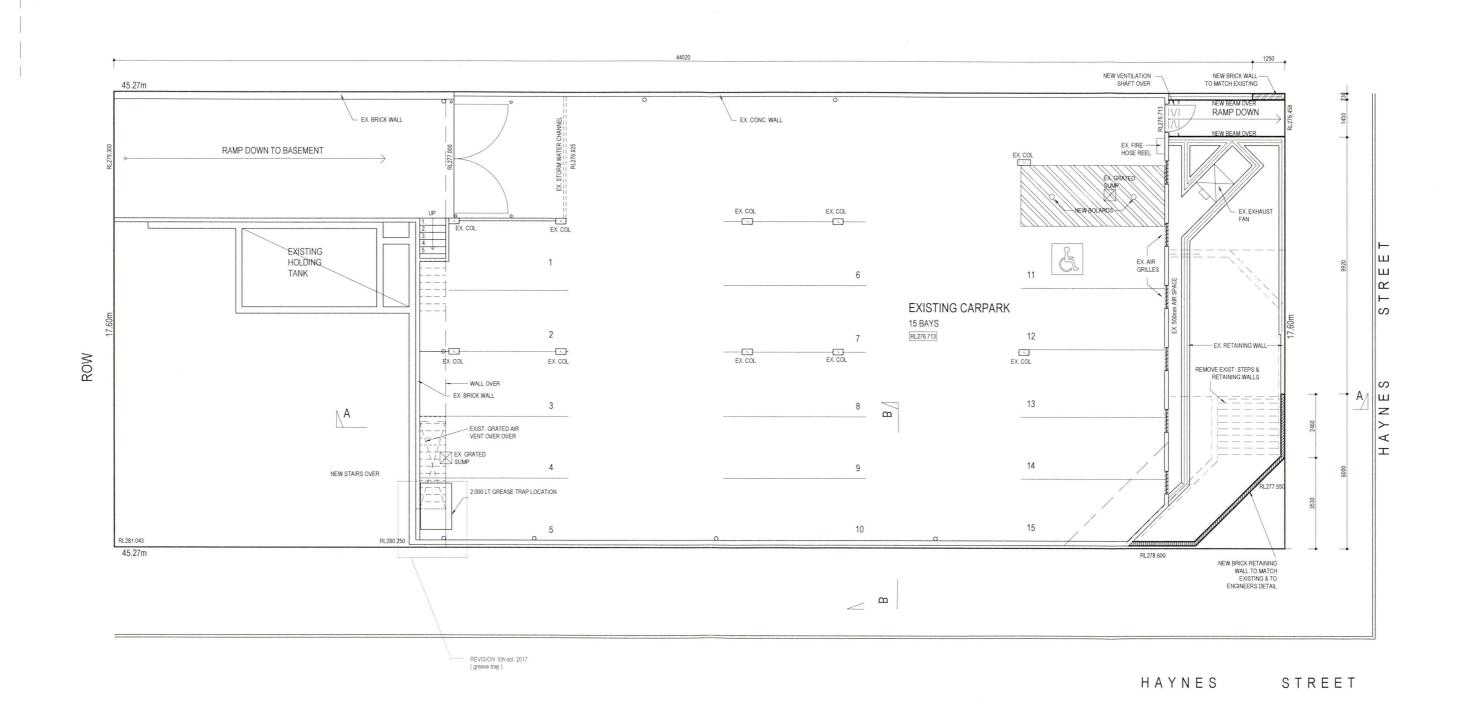
L. MARCHESANI & ASSOCIATES
DESIGNERS & DRAFTING
175 MAIN STREET
OSBORNE PARK
DESIGNERS:

TEL 3344 5622



JOB No: 5178
SHEET 6 OF 7
DATE: 25 NOV 2017
SCALE: as no**1.1**DRAWN: L.M.



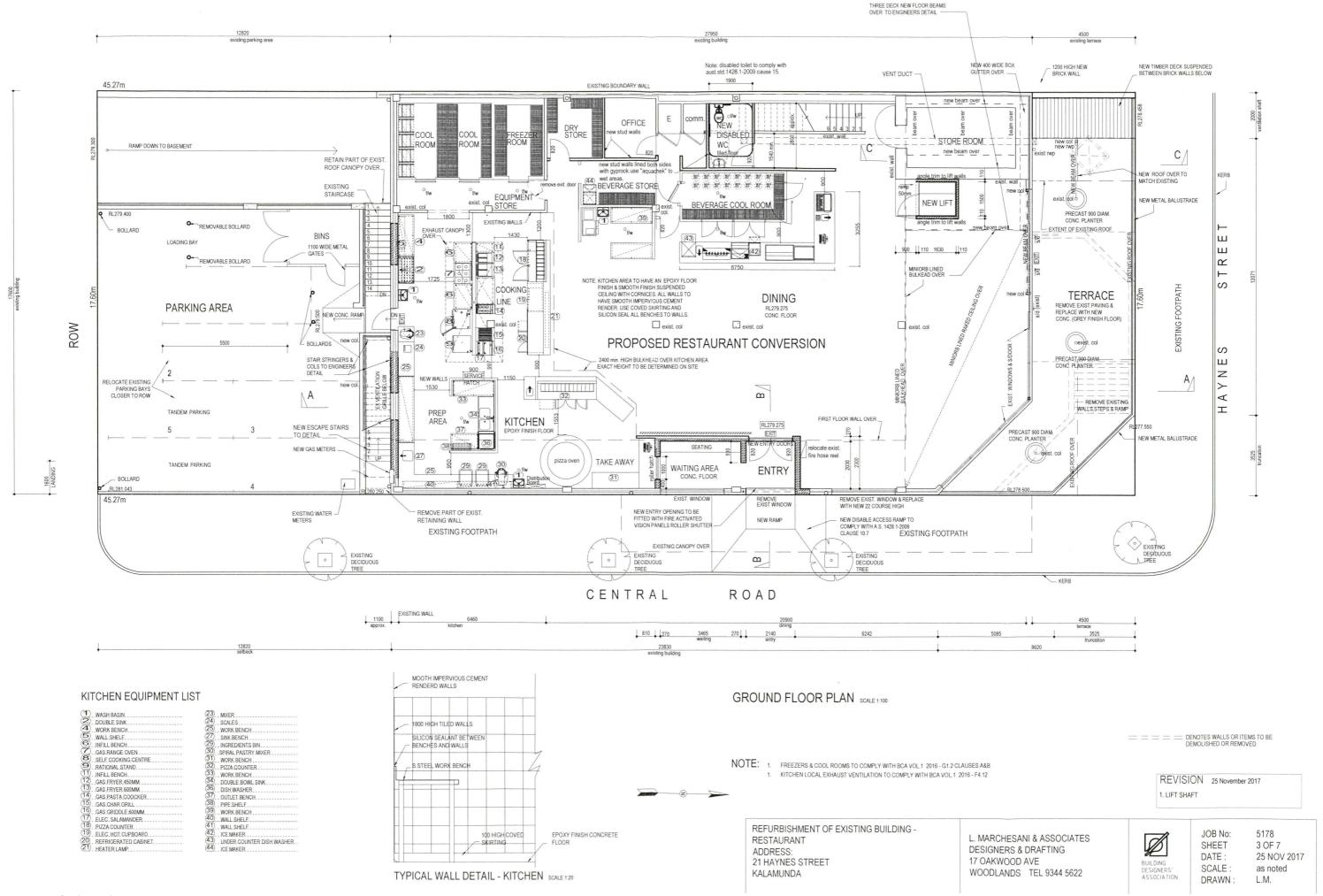


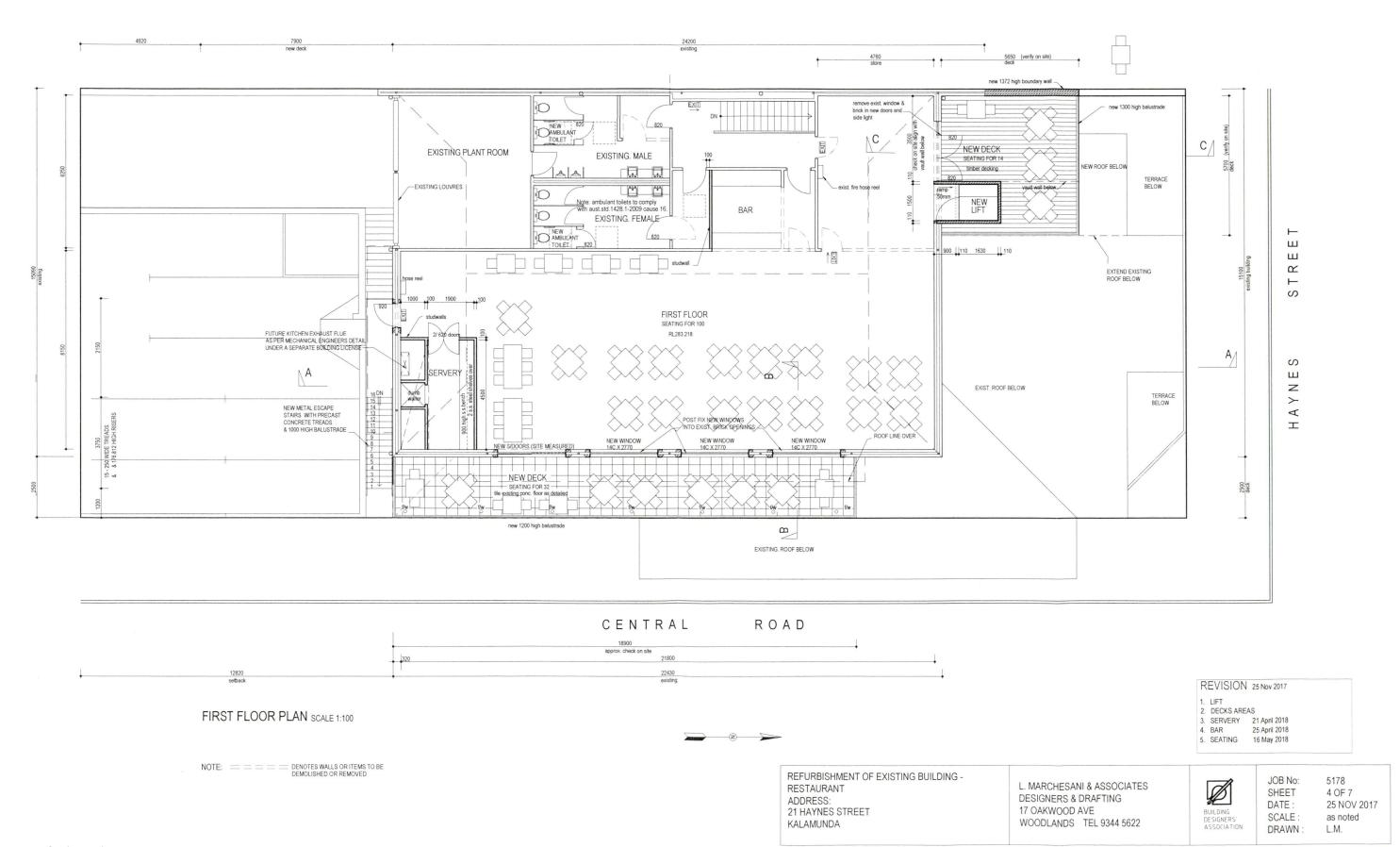
 \geq \geq \geq

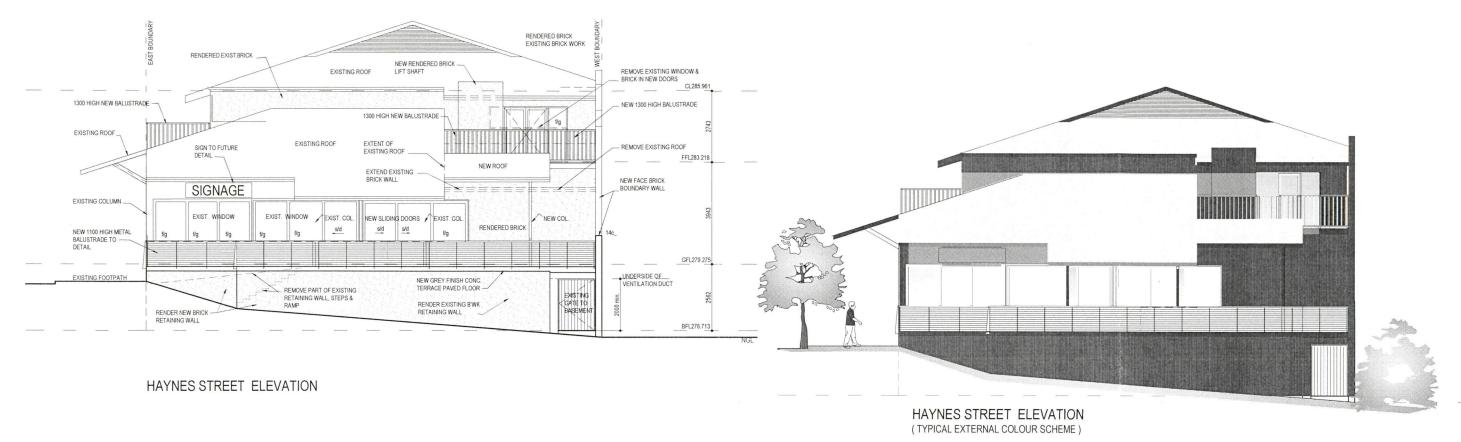
City of Kalamunda

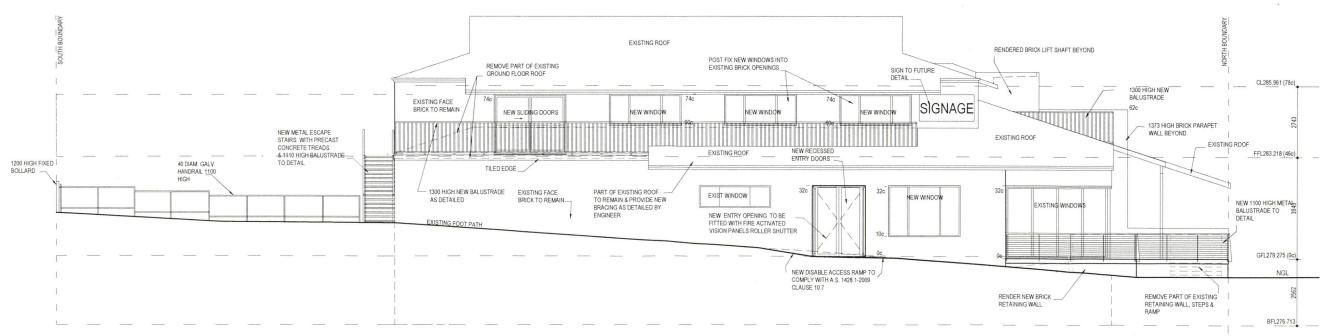
KALAMUNDA

JOB No: 5178 SHEET 2 OF 7 DATE: 25 NOV 2017 SCALE: 1:100 DRAWN: 43.M.









REFURBISHMENT OF EXISTING BUILDING -

RESTAURANT

21 HAYNES STREET

ADDRESS:

KALAMUNDA

CENTRAL STREET ELEVATION

5178

5 OF 7

1:100

25 NOV 2017

NOTE: ___ _ _ DENOTES WALLS OR ITEMS TO BE DEMOLISHED OR REMOVED

REVISION 25 November 2017

JOB No:

SHEET

DATE:

SCALE

DRAWN

1. LIFT SHAFT

Ø

L. MARCHESANI & ASSOCIATES

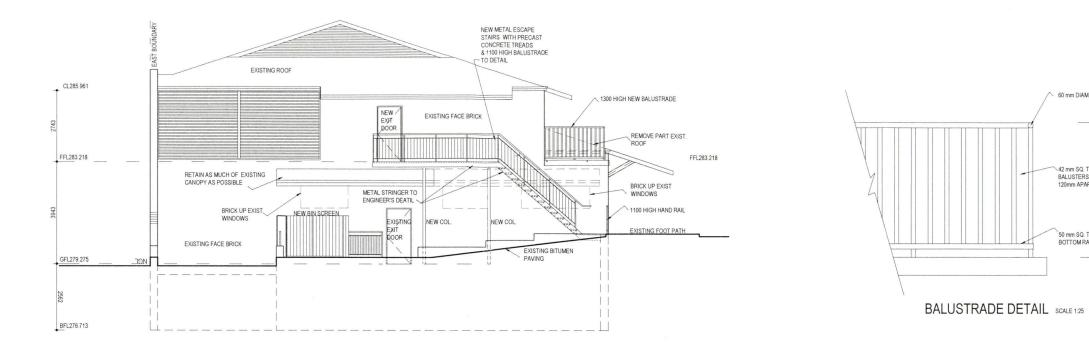
TEL 9344 5622

DESIGNERS & DRAFTING

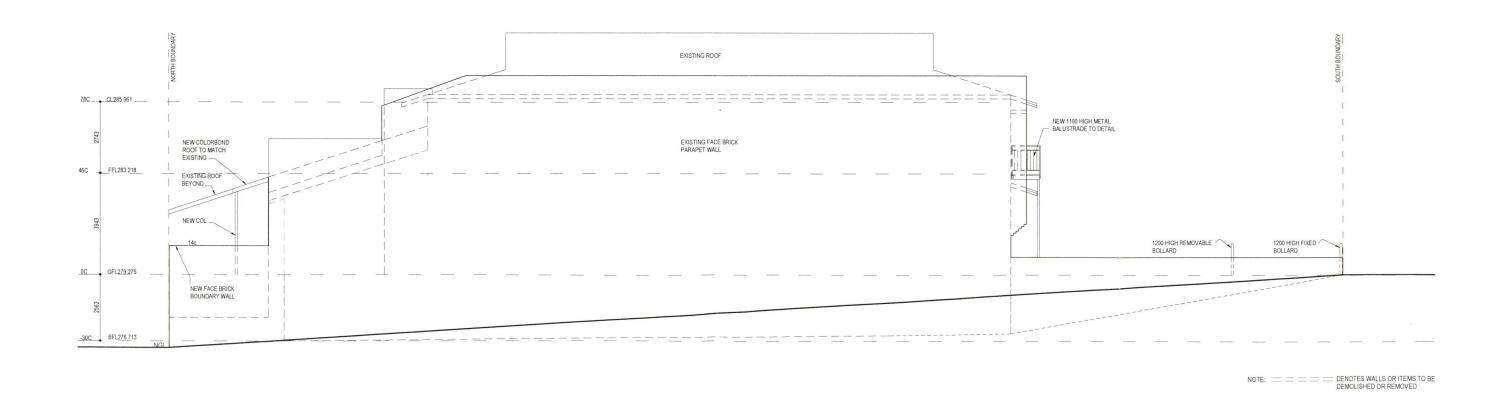
175 MAIN STREET

OSBORNE PARK

50 mm SQ. TUBE BOTTOM RAIL



SOUTH ELEVATION SCALE 1:100



WEST ELEVATION SCALE 1:100

REFURBISHMENT OF EXISTING BUILDING -RESTAURANT ADDRESS: 21 HAYNES STREET KALAMUNDA

L. MARCHESANI & ASSOCIATES L. MARCHESANI & ACCUPATION AND ACCUPATION OF THE CONTROL OF THE CO OSBORNE PARK TEL 9344 5622 Ø

1. LIFT SHAFT 2. DECKS

JOB No: 5178 SHEET 6 OF 7 25 NOV 2017 DATE: SCALE: as noted DRAWN: L.M.

REVISION 25 November 2017

CONCRETOR/

BRICK LAYER Nordinary Council Meeting - 28 August 2018 Attachments

REFER TO FLOOR PLAN FOR EXTENT OF BUILD UP AND DROP FOOTINGS.

CONCRETOR /

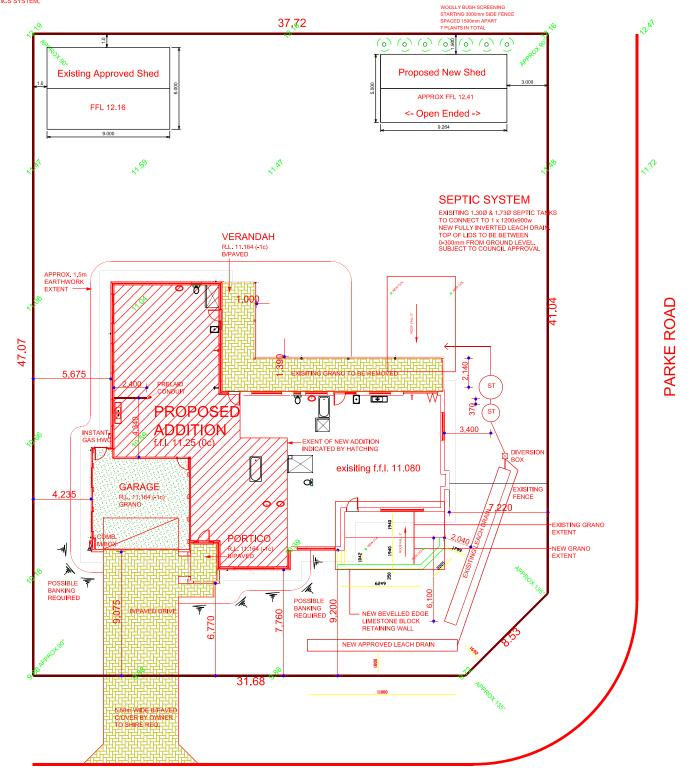
ELECTRICIAN NOTE

1. CONDUIT IN SLAB IN KITCHEN AREA

PLUMBER NOTE

- CONNECT ALL DOWNPIPES TO STORMWATER SOAKWELLS AS PER SHIRE REQUIREMENTS.
 CONNECT ALL NEW FIXTURES TO EXISTING SEPTICS SYSTEM.

DO NOT SCALE FROM THIS DRAWING Attachment 2004 5 theck dimensions & notes prior to initiating works. Any discrepancies to be notified to the Site Supervisor without delay ALL DIMENSIONS TO BRICKWORK



DAVIES CRESCENT



48

B. SHERIDAN

28 DAVIES CRESCENIA munda GOOSEBERRY HILL.

SITE PLAN SHEET NUMBER : 01



All Dimensions shown are measured from outside of frame (including purlins and girts). Dimensions shown are for illustrative purposes only and should not be used for assembly.

Please refer to the colevant installating quides or detailed drawings provided for site preparation, portal frame toyout and slab dimensions.

He state to let 16 distant Strate didde hispanial centre, also interenced 34/0K to Devid Bris & Attocases on 10 Homestack since In certification relationed 2013 626 by 856 for 201 Homestack Langu, Certifications are applicable to attacked shad designs only

Elevations

Job Reference Sales Person

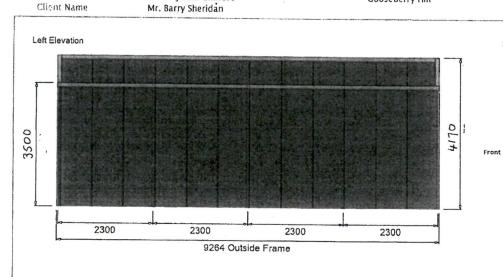
Mr Benjamin Gilmore Mr. Barry Sheridan

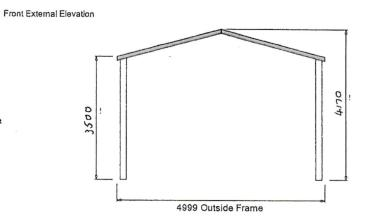
Site Address

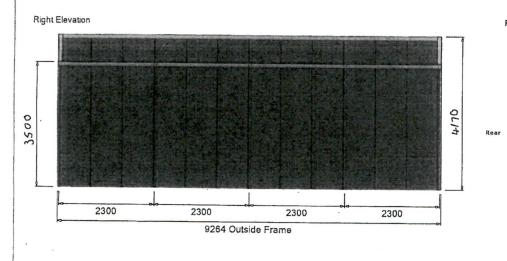
28 daives Crescent Gooseberry Hill

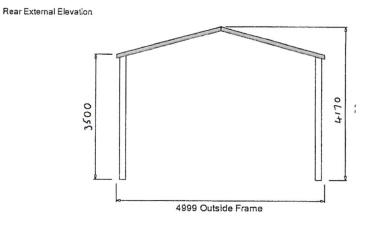
Design Number Date

SQ147713 05/08/2017 Customer Signature




















The only structures within the street setback have been appropriately designed to blend with the existing house





Ordinary Council Meeting - 28 August 2018 Attachments Attachment 10.1.6.1



Structure Plan

Forrestfield North District Structure Plan





Drawn: OP Scale: 1:5.000 @ A3









Policies and Standards for Geographical Naming in Western Australia

Version 01:2017

Foreword

A society cannot function without reliable location information. One of the earliest and most enduring examples of this is place names. Names not only help people find locations, they provide an interesting insight into the history and culture of areas. In Western Australia we have a rich array of names for landmarks, towns, suburbs and streets. They recognise our Aboriginal culture, colonial past, the contributions of important Western Australians and so much more. Our place names are an important part of who we are and what we value.

The Geographic Names Committee (GNC), based at Landgate, has the responsibility of collecting, approving and registering place names in Western Australia. The GNC, previously known as the Nomenclature Advisory Committee, has been providing this important service for more than 80 years. By ensuring the state's place names meet national and international standards, the GNC preserves our cultural heritage and protects life and property by making sure emergency services can find people who need help.

This document, 'Policies and standards for geographical naming in Western Australia', outlines how the GNC approves names and what principles guide the committee's decisions. It has been updated to include the latest information and policies. It is a valuable resource to people involved in naming decisions and applications including local governments, property developers and businesses, as well as people interested in why and how places are named.

Hon Rita Saffioti MLA

Minister for Transport; Planning; Lands

Foreword		ii
Section 1: 0	General naming policies and standards	1
Backgrou	und	1
The bene	fits of naming	1
Why is th	nere a need for these policies and standards?	1
How do t	hese policies and standards work?	2
	on and standards	
Land	I Administration Act 1997	2
	I Information Authority Regulations 2007	
	ralian Standard AS/NZS 4819:2011 Rural and urban addressing es covered by other legislation or regulations	
Requesti Mem	ng and processing submissionsbers of the public	3 ദ
	eholders	
	I Governments and other government authorities	3
	Cooperation between agencies	3
Minis	ster responsible for the Land Administration Act 1997	3
	Australian Gazetteer	
	of official names	
	etteer of Australia	
Policies .		4
1.1	Purpose of the geographic naming policies	
	Retrospective application of policies	
	In the public interest and safety	
	Names on private land	
4.0	·	
1.2	Language and spelling Australian English	
	Recognition and use of Aboriginal names	
	Dual naming	
	Consultation	
	Pronunciation and use	
	Spelling of geographic names	
	Discriminatory, derogatory and inappropriate names	
	Names in general use	8
	Alternate or alternative names	
	Dissemination of sensitive or secured names	
1.3	Characteristics of geographic names	8
	Specifics and generics	
	Names starting with 'The' Use of prepositions	
	Use of the words 'city', 'town' or 'shire'	
	Accepted use of capitalisation	
	Possessive apostrophe	
	Use of hyphens and the word 'and'	
	Diacritical marks Punctuation	
	Symbols and logograms	
	Numbers in names	۱۱ 11

1.4	Commemorative names	
	New commemorative naming proposals	
	Use of personal names	
	Honouring living people by the Minister	
	Use of initials	
	Titles, honorifics and post nominals	
	Use of animal names	
	Commemorating events	
	Use of the word 'Bicentennial'	
	Use of the word 'Royal'	
	Abbreviations	
	Defence words and acronyms	
	Protection of the word Anzac	
	Uses which are allowed under the regulations	16
1.5	Naming places of state significance	16
1.6	Government, residential and commercial names and facilities	
	Nomenclature governed by other statutory authorities	
	Uses which are allowed under the regulations	
	Naming of government facilities	
	Naming buildings, infrastructure and facilities	
	Business and commercial names	
	Exceptions allowed due to historical context	
	Use of 'Limited' or 'Proprietary' in a name	
	Estate, promotional, neighbourhood and regional names	
1.7	Name assignment, duplication and extents	18
	Names associated to a place	
	Ensuring names are not duplicated	19
	Consideration of proposed duplicated names	
	Close proximity to existing names	
	Topographical feature names near state boundaries	19
	Locality names	
	Assigning extents to a feature, administrative boundary or road	
	Features which cross state and territory borders	
	Coastal and maritime features	
	Coastal waters and high water features	
	Undersea features and maritime names	
	Limits of oceans and seas	20
1.8	Community consultation and lodging objections	21
1.0	Consulting with the community	
	Lodging and considering objections	
	Lodging objections	
	Considering objections	
1.9	Referenced documents	
1.10	Definitions, terminology and acronyms – Sections 1-9	
-		
1.11	Updating these policies and procedures	26 26

Section 2: Roads		27
Introduct	ion	27
Using this	s section of the policy	27
Who can	officially name roads?	27
Public r Private	ads can be named? roads roads and rights-of-wayed road names	28 28
Road nan	ning policies	29
2.1	Australian Standards AS/NZS 4819:2011 Rural and urban addressing	
	Road extents	
	Contiguous navigable roads	29
	Laneways and short roads	
	Naming malls and pedestrian access ways	
2.2	Components of a road name	30
	Name element requirements Road types	
	Other road types suitable for use in Western Australia	
	Unacceptable names	
2.3	Name duplication Existing duplicated or similar sounding names	
2.4	Naming amendments	31
2.5	Naming roundabouts and rotaries	32
	Roundabouts	32
	Rotaries	32
2.6	State roads	33
2.7	Government managed land	33
2.8	Private, residential and commercial developments	33
	Roads on private property	34
	Compliance	
2.9	Tourist drives / routes	
	State tourist drives	
	Local scenic drives	
	Submission process to recognise tourist route	
	Review of current state tourist drives and routes	
	Identification of state scenic drives, tourist drives and routes	
Poad nan	no submission process	36

Section 3: T	opographic features	38
Introduct	ion	38
Using this	s section of the policy	38
	officially name topographic features?	
	atures can be named?	
	phic feature naming policies	
3.1	Components of a topographic feature name	
J. 1	Name element requirements	39
	Feature classes (generics)	39
	Unacceptable names	
	Recommended sources for new or changes to names	
3.2	Name duplication	
	Existing duplicated or similar sounding names	
3.3	Assigning named extents	
	Point featuresLinear features	
	Area features	
3.4	Naming amendments	41
3.5	Topographical feature names crossing or near state bound	
3.6	Government managed land	
3.7	Private, residential and commercial developments	
0.7	Features on private property	
	Compliance	
3.8	Topographic features of greater than local significance	
	omission process	
Section 4: L	ocalities	44
Introduct	ion	44
Using this	s section of the policy	44
Who can	officially name localities?	44
Locality r	naming policies	44
4.1	Components of a locality name	45
	Name element requirements	45
	Unacceptable names	
	Recommended sources for new or changes to names	
	Boundary delineation	
4.2	Name duplication	
7.4	Existing duplicated or similar sounding names	
4.3	Assigning named extents	47
	Locality sizes	
4.4	Naming and boundary amendments	48
	Proposed boundary amendments	
4.5	Locality names crossing local government and state bound	laries .48
4.6	Assignment of postcodes	48
4.7	Government managed land	49

4.8	Private, residential and commercial developments Compliance	
4.9	Review of localities	
Name and	d extent submission process	
	ocal parks and recreational reserves	
	ion	
	s section of the policy	
	officially name local parks and recreational reserves?	
	cal parks and recreational reserves can be named?	
	ks and recreational reserve naming policies	
5.1	Components of a local park or recreational reserve name	
J. I	Name element requirements	
	Acceptable feature classes (generics)	52
	Unacceptable names Recommended sources for new names	
	Use of Aboriginal names	
	Boundary delineation	
5.2	Name duplication	54
	Existing duplicated or similar sounding names	54
5.3	Assigning named extents	
	Local park or recreational reserve sizes Naming of pavilions and other structures	
5.4	Naming amendments	
	•	
5.5	Local park or recreational reserves near state boundaries	
5.6	Government managed land	
5.7	Private, residential and commercial developments Compliance	
5.8	Local park or recreational reserve of greater than local signif	
Name sub	omission process	
	Administrative boundaries	
	ion	
_	s section of the policy	
	officially name administrative boundaries?	
	rative boundary naming policies	
6.1	Components of an administrative boundary name	
	Name element requirements Feature classes (generics)	
	Unacceptable names	59
	Recommended sources for new names or changes to names	
	Use of Aboriginal names Boundary delineation	
6.2	Name duplication	
V. <u> </u>	Existing duplicated or similar sounding names	
6.3	Assigning named extents	61
	Administrative boundary sizes	

6.4	Naming and boundary amendments Proposed boundary amendments	
6.5	Local government and state boundaries	62
6.6	Government managed land	62
6.7	Private, residential and commercial developments	62
Name and ex	ktent submission process	62
Section 7: App	ropriate use of Aboriginal names and dual naming	64
Who can offi	icially name topographic features?	64
	res can be named?	
Aboriginal a	nd dual naming policies	64
7.1	Components of an Aboriginal or dual name	65
	Orthography for the language Name element requirements	
	Aboriginal names	
	Dual names	
	Feature classes (generics)	
	Depiction and order of names	
	Unacceptable names	
7.2	Name duplication Existing duplicated or similar sounding names	
7.3	Assigning named extents	67
7.4	Naming amendments	67
7.5	Aboriginal and dual names crossing or near state boundaries	68
7.6	Government managed land	68
7.7	Private, residential and commercial developments	68
	Features on private property	
	Compliance	69
7.8	Aboriginal and dual names of greater than local significance	69
7.9	Recording the name as 'historical'	69
Name submi	ssion process	69
Aboriginal c	ommunity consultation	70
	of the Minister for Lands, Landgate and the Geographic Names	71
	ection of the policy	
_	for Lands' role and responsibilities	
Landgate an	d the delegation of authority	71

Geographic Names Committee	72
GNC History	72
Committee membership	72
Responsibilities of the GNC	73
GNC recommendations	
Naming submission presented to the GNC	
Review of a GNC decision	
Presentation policy for the GNC	74
Other naming groups and organisations	74
Permanent Committee on Place Names (PCPN)	
United Nations Group of Experts on Geographical Names (UNGEGN	
International naming uniformity	
Pacific South-West Division	
Section 9 Consulting with the wider community	76
Introduction	76
Using this section of the policy	76
The consultation process	77
•	
Step 1: Prepare a naming proposal	
Step 2: Develop a consultation strategy	
Step 3: Determine who should be consulted	
Step 4: Build awareness of the proposal and invite feedback	
Letters	
Surveys	
Internet	
Public meetings	
Step 5: Analyse feedback from the community	
Confirming responses from written submissions	
Confirming responses from survey material	
• • •	
Consulting with Aboriginal groups	
Groups who should be consulted include the following:	83
Traditional owner groups:	
Broader Aboriginal groups:	83
The consultation process	83
Determining the Aboriginal group(s) for consultation	84
Selecting a consultative group	
Building awareness within the Aboriginal community	
Media	
Notices	86
Meetings	86
Letters	
Feedback from the Aboriginal community	
Endorsement of name(s)	
Building awareness of the proposal	87

Appendix 1A: Naming submission process	88
Who may submit a naming application?	
General public	
Emergency response or other public service providers	
Local government	
Step 1 Check information	
Step 2 Apply the policies	
Step 3 Consult with Aboriginal communities	
Step 4 Consult with emergency service response and other stakeholders.	
Step 5 Consult with the public	
Step 6 Council consideration	
Step 7 Lodgement of submission to Landgate	
Notification of approvals	
Appendix 2A:	
Road types suitable for use in Australia	
Appendix 3A:	95
Topographic feature classes suitable for use in Western Australia	95
Appendix 3B:	117
Topographic feature naming checklist	117
Appendix 4A:	119
Locality naming and boundary checklist	119
Appendix 5A:	121
Local park and recreational reserve naming worksheet	121
Appendix 6A:	123
Administrative boundary feature classes suitable for use in Western Australia	123
Appendix 6B:	125
Administrative boundary naming worksheet	125
Appendix 7A:	
Other policy documents relating to Aboriginal and dual naming	
Appendix 7B:	
Aboriginal and dual naming worksheet	
Abonginal and dual naming workshoot	120

Section 1: General naming policies and standards

Background

For Western Australia, features on the surface of the earth, man-made or built structures and political/administrative boundaries are considered collectively according to their form (feature class), for example, roads, localities, river, desert, forest, lake etc. Within this policy, these are referred to collectively as geographic features.

The *Policies and Standards for Geographical Naming in Western Australia* includes a number of fundamental requirements for the naming of roads, administrative boundaries, cultural and topographical features. They include legislative considerations, external policies and cultural factors to ensure a sound toponymic heritage for future generations of Western Australians.

The benefits of naming

Geographic nomenclature or toponyms are usually the first point of reference used when referring to a spatial location and are a fundamental component of culture. They are indispensable when used as public and personal references for location description and identification for example defence, emergency service responders and postal services, addresses, navigation.

Benefits of recording and preserving geographic names are associated with the past, present and future of a community. They form an integral part of personal identity by defining where people were born, live, have lived and from where their ancestors have come from. Such names are key elements of maps and charts and their practical benefits include the intelligence relating to the location of a place.

Why is there a need for these policies and standards?

In order to comply with relevant legislation and to provide an open and transparent naming process, policies and standards are required. This document has been developed to provide a basis on which the assignment of names to places, features, administrative boundaries and roads can be undertaken. They serve the long-term interests of the community by identifying, protecting and reflecting our culture, heritage and landscape, and apply to all nomenclature within Western Australia.

The benefits of a consistent writing system (or orthography) of geographic naming is important to a wide range of local, national and international communities who engage in:

- communications such as postal and news services
- emergency service response and natural disaster relief
- environmental management
- map and atlas production
- navigation and tourism
- property determinations and cadastre
- road maintenance and development
- statistic and census information
- trade and commerce
- urban and regional planning
- vegetation and mineral mapping.

How do these policies and standards work?

In Western Australia the practice of officially naming features, localities and roads is covered under Section 26 and 26A of the *Land Administration Act 1997*. The legislation is supported by policies and processes which provide the necessary information for any person or group interested in the naming and the determination of extents for roads, topographical features, points of interest, administrative boundaries and localities.

The use of these standards and policies is mandatory and they have been developed through consultation with local government, government departments, emergency service responders, public service providers and the wider community.

The information in this document has been divided into the following sections

Section 1: General naming policies and standards

Section 2: Roads

Section 3: Topographic features

Section 4: Localities

Section 5: Local parks and recreational reserves

Section 6: Administrative boundaries

Section 7: Appropriate use of Aboriginal and dual naming

Section 8: Role of the Minister for Lands, Landgate and the Geographic Names Committee

Section 9: A guide to consultation

Section 1 includes general information about the naming processes and details the principles and standards which apply to all naming, renaming or changing the position or boundary of a feature, locality or road. The information in Section 1: General Naming Policies and Standards must be used in combination with the various policies and procedures as outlined in the other sections of this document.

Legislation and standards

Land Administration Act 1997

These policies and standards are provided for under the Land Administration Act 1997, Part 2 – General administration, Division 3 – General; 26. Constitution, etc. of land districts and townsites; 26A Names of roads and areas in new subdivisions.

Land Information Authority Regulations 2007

These policies and standards are also provided for under the Land Information Authority Regulations 2007; 3 – Information prescribed as fundamental land information

Australian Standard AS/NZS 4819:2011 Rural and urban addressing

All Western Australian rural and urban address allocations are recorded by Landgate is in accordance with *AS/NZS 4819:2011*. This Standard was prepared by the Street Address Working Group of the Intergovernmental Committee on Surveying and Mapping (ICSM).

Names covered by other legislation or regulations

The naming of local government authorities and wards - *Local Government Act 1995*. The naming of Electoral Districts - *Electoral Act 1907*.

Requesting and processing submissions

Any person, community group, organisation, government department or local authority can request a new name or an amendment to an existing name or boundary by contacting Geographic Names within Landgate in the first instance.

Consultation with the relevant local authority is required in each case. To expedite the process, such requests should be put to the relevant local authority for their comment and/or endorsement prior to the submission being sent to Landgate for consideration.

Further information on the process of submitting naming requests can be found in Appendix 1A of this section.

Members of the public

Members of the public are welcome to participate in the naming process. They may do so by submitting such proposals to the relevant local government or other government authority responsible for the feature, locality or road they are interested in naming/renaming or adjusting the position/boundaries of.

Further specific details of the naming proposal procedures, and the information that should be provided in such submissions, are outlined in the relevant sections of this document.

Stakeholders

Stakeholders such as emergency service responders and other service providers may request a naming action in three ways:

- propose a name or boundary for a feature, locality or road to the responsible local government or other government authority
- alert the responsible local government or other government authority and Landgate to an issue with an existing name or boundary for a feature, locality or road and request that the matter be investigated
- assist Landgate in providing advice in the determination of whether a naming request conforms to these policies.

Local Governments and other government authorities

Local Government and government departments/authorities responsible for the administering of land within Western Australia are required to make submissions to Landgate for any naming proposals for place names, features, administrative boundaries, localities or roads within their jurisdiction.

Cooperation between agencies

Geographic information and the systems which use such data are ever present and of constant interest to the general public, developers, surveyors, state and commonwealth government agencies, and of particular importance to emergency service responders.

All such agencies and groups are encouraged to collaborate on naming issues when necessary. This is particularly important when naming issues extend across local government boundaries or are of great significance to the wider community.

Minister responsible for the Land Administration Act 1997

The Minister for Lands (the Minister) is responsible for the *Land Administration Act 1997*. Through delegated authority, the Minister enables Landgate to review submissions and identify, capture and maintain new place names, features, administrative boundaries, localities and roads within Western Australia and formally approve these actions on the Minister's behalf.

The Minister appoints the Geographic Names Committee (GNC) to provide expert advice on submissions considered to be controversial, of state significance or those seeking special consideration due to their non-compliance with the naming policies. Further information on the role of the Minister, Landgate and the GNC can be found in Section 8: Role of the Minister for Lands, Landgate and the Geographic Names Committee.

Western Australian Gazetteer

Landgate is responsible for maintaining the State's Gazetteer and nomenclature database which is known as GEONOMA. This information system contains official, recorded, historical and administrative names and geographical coordinates of places, localities, features, points of interest, public and private roads for all of Western Australia and its territories. Information (attributes) considered to be essential to these names such as the official spelling of the name, feature type, classification, derivation, map number, coordinates and if known, any alternative and historical names is also recorded.

GEONOMA is recognised by the Western Australian government as the primary source of truth and the official register for all approved names for topographic features, administrative boundaries and roads, including their positions and extents. Names added to or amended within GEONOMA are automatically propagated to features in other linked government systems.

Use of official names

Names that have been formally approved by the executive officer, chairman of the GNC or the Minister are deemed to be 'official' or 'approved' names. Such names are recorded within the State Gazetteer as approved and these names must be used for all official maps and spatial data products within Western Australia.

Gazetteer of Australia

The Gazetteer of Australia is a composite database which contains recorded geographical names within Australia. This database is maintained in cooperation with ICSM and the Permanent Committee on Place Names (PCPN). The information within this gazetteer is provided by the jurisdictions. The copyright for the information resides with the relevant state, territory or Australian jurisdiction that remains the official custodians of this information. Further information about the Australian Gazetteer can be obtained from Geoscience Australia

Policies

1.1 Purpose of the geographic naming policies

The following policies must be used in conjunction with the relevant policies outlined in the other relevant sections of this document. They have been established to ensure that no confusion, errors or discrimination may be caused by the naming, renaming or boundary change process.

1.1.1 Retrospective application of policies

These policies are not intended to be applied retrospectively except in those instances where the application of these are considered to be in the public's best interest for the provision of essential and emergency service responders.

They do, however, set new, and reinforce existing, policies and standards for geographic naming in Western Australia. The intent of this document is to ensure that past issues and problems resulting from little or no regulation of the naming process are not repeated.

1.1.2 In the public interest and safety

Any new, or change to existing, names for topographic features, administrative boundaries or roads shall not risk public and operational safety, interfere with emergency service responders, or cause confusion for transport, utility, communication and mail services. Any submissions to change existing names will only be considered when the long-term benefits to the community can be shown to outweigh any private or corporate interests, or short-term effects.

1.1.3 Names on private land

Any topographic feature, locality or administrative boundary within a private property, retirement village, mining town or any other non-public area shall be named in accordance with these policies and standards.

It is recommended that all roads on private land are named in accordance with these policies however those that are used for addressing or accessing services must adhere to these policies for reasons of public safety.

1.1.4 Unnecessary name changes

Any change to an existing approved name is discouraged. As all official names are meant to be enduring, any proposals to change the name of a feature, administrative boundary or road must include evidence of a compelling reason for such a change, for example the proposal is deemed to be in the public interest for safety reasons.

The changing of a name merely to correct or re-establish historical usage shall not be considered in itself a reason to change a name.

Evidence of community consultation and feedback from all relevant agencies and jurisdictions must be included with the submission. All such requests will be required to be presented to Landgate for consideration.

If Landgate determines that the name change is unnecessary or non-essential, yet there is enough community support for the change and it is compliant with the relevant naming policies and standards, it may be approved but it shall incur a service charge.

1.2 Language and spelling

1.2.1 Australian English

Names in Western Australia shall only be adopted in a single language form, although it is acknowledged that other forms may be pre-existing and in use. All new submissions will require a single language form only and shall only be written in standard Australian English.

A name derived from languages other than Australian English should be written according to the considered opinion of linguistic specialists and be acceptable to the appropriate language communities concerned.

1.2.2 Recognition and use of Aboriginal names

The use of Aboriginal names and words for naming features, administrative boundaries and roads are a way of recognising the different enduring cultural and language groups. Names originating from an Australian Aboriginal language local to the area of the topographical feature, locality or road, must be written in a standard recognised format and their use is subject to agreement from the relevant Aboriginal communities

Named features may remain in their traditional language without translation of the generic descriptor. A descriptive term may be added to indicate the true nature of the feature.

Dual naming

In Western Australia, the use of dual naming is supported as a means of giving concurrent and shared recognition of two cultures. Dual names shall always consist of two distinct name parts; usually one part of Australian English and the other of Aboriginal Australian language origin. Dual names may not be applied to most administrative boundaries, infrastructure or constructed features such as roads, bridges or communication towers. They may be applied to natural topographic features, bounded areas such as state forests, national parks and crown land reserves.

Further information regarding the use of Aboriginal languages and the dual naming policy can be found in Section 7: Appropriate use of Aboriginal and dual naming.

Consultation

Consultation with the relevant Aboriginal communities should be undertaken prior to any public consultation on the proposed name(s). In instances when there is more than one relevant Aboriginal group, consultation with all parties must be undertaken. Further information regarding an Aboriginal consultation process is included in Section 7: Appropriate use of Aboriginal and dual naming.

1.2.3 Pronunciation and use

Names should be easy to pronounce, spell and write. They shall not exceed more than three (3) words including the generic for a topographical feature; two (2) words including the road type for roads; and one (1) word for localities. Names used for roads and localities should be short.

An exception to this policy is in the use of Aboriginal words. It is accepted that whilst the traditional names may appear to be complex at first, they will over time become familiar and easier to use within the community.

_

^{* (}Australian English is a variety of the English language and was recognised as being different from British English by 1820.)

1.2.4 Spelling of geographic names

Spelling of names should conform to Australian English where possible. When determining the spelling of names, it is recognised that spelling rules that apply to other words in the English language may not apply. Although these standard spellings generally conform to rules of Australian English, they may reflect historical spellings or forms commonly used, or preferred, by the community and may therefore include what appear to be grammatically incorrect, misspelled, improperly combined, or clipped words.

1.2.5 Uniformity of spelling

Names of the same origin applying to various service facilities in a community shall conform in spelling with the official name of the community. Associated features with the same specific shall also agree in form and spelling.

Associated names, such as Balgowlah and Balgowlah Heights, or names deriving from the same source such as McLaren Flat and McLaren Vale, should have the same spelling, rather than for example Girraween and Girrawheen.

1.2.6 Discriminatory, derogatory and inappropriate names

Discriminatory or derogatory names are those perceived, at a given point in time, to be offensive, demeaning, or harmful to the reputation of individuals, or to social, ethnic, religious, or other groups. It is recognised that the perception of discriminatory or derogatory may vary through time and from place to place. In response to requests from the public, and on a case by case basis, Landgate will investigate the appropriate status of any existing names deemed to be discriminatory or derogatory.

All new names submitted for official use shall be recognisable words or acceptable combinations of words which must be euphonious, in good taste and are found in present-day local usage. Exceptions to this occur when a name is shown to be offensive or derogatory to a particular group, gender or religion. In such instances, Landgate will not approve the use of these names for official purposes.

Names that are composed from unnatural or inappropriate combinations of words, including combinations of words of different languages and fusions of forename and surname elements shall not be accepted.

Any request to change a currently used name on the grounds that the name is derogatory or patently offensive shall be forwarded to Landgate in the form of an official application and must include the reasons why the present name should not remain in use.

In considering a change proposal, careful consideration will be given to all relevant factors, including the extent and distribution of usage, historical context, user perceptions and intent, and lexical meanings.

1.2.7 Names in general use

Preference shall be given to the names with extensive usage on official maps, to names in government records and names which have been proven to be of direct historical and/or local significance. Where long-established forms on maps and in records conflict with extensive, preferred local usage, the matter shall be referred to Landgate for resolution.

Names which have geographical significance or are names of early explorers, discoverers, settlers, naturalists, surveyors etc are generally acceptable. They will be deemed appropriate where they are relevant to the history of Western Australia, its discovery by Europeans and the location in which they are to be applied.

The changing of long established place names shall not be accepted. Consideration may be given where it is necessary to avoid ambiguity or duplication.

1.2.8 Alternate or alternative names

An alternate or alternative name is any current or historical name or spelling for a topographic name other than its official name.

The use of such names shall not be allowed for official purposes and will be resolved by establishing one official name as outlined in these policies.

1.2.9 Dissemination of sensitive or secured names

There may be some instances where the details and location of a topographical feature name may need to be held back from appearing in the public domain. In these instances, Landgate will decide if it is in the state's interest to have the details of such names suppressed from public access. Examples of such instances may include the location of Aboriginal heritage sites where there may be state or national security implications or where Landgate has identified other reasons such as public safety concerns.

These names and their locations will still be registered within the State's Gazetteer, but they will be assigned the name type of 'sensitive/secured' name and will only be released to individuals, agencies or groups who make a written formal request to Landgate justifying access to such information.

1.3 Characteristics of geographic names

Geographic names (toponyms) originated in, and continue to be, influenced by spoken language; therefore, consideration must be given to this when adopting them into a written form. Often emphasis is placed on the written forms of names, including matters of spelling, capitalisation, word form, and writing marks, when these may have very little to do with the way names are to be spoken.

1.3.1 Specifics and generics

A geographical name usually includes both a specific (also known as a proper name) and a generic (an entire group or class) element. For example, Cannington (Canning – town), Israelite Bay or Lake Argyle. The generic part tells the kind of place, feature, or area to which the name refers, and the specific part uniquely identifies the particular place, feature, or area.

The specific part may consist of one or more words such as Meharry, 80 Mile and Nallah Nallah. The generic part of the name is usually a single topographic term such as brook, hill, bay, peak, or lake. If a watercourse is smaller than named 'rivers' nearby, the use of another term, such as 'brook', 'creek', or 'stream' would be more appropriate.

The binomial (two-part) form is strong, and in written usage often leads to combining words in the specific part of the name, such as Arnold Park Brook and Cairnhill Park. The names of some features can be long, especially if that specific part is a prepositional phrase: Archipelago of the Recherche, Diamond of the Desert Spring, Champ de Mars and St Alouarn Island Nature Reserve.

Some names have rare generic forms; for example, Shinbone Alley (valley), Imorogu Tabletop (hill), Devils Elbow (place name), and Rundle Patch (reef). New names shall contain the generic term appropriate to the nature of the feature. The generic term shall be recorded in English, or in an Aboriginal language appropriate to the area in which the feature is located.

In English, the generic normally follows the specific. However, 'lake', 'mount', 'cape', and 'point' may either precede or follow. 'Mount' generally precedes a personal name, as in Mount Meharry and Mount Augustus. All generics shall be recorded in full, for example, Mount not MT or Mt and Point not PT or Pt.

Occasionally a name of Aboriginal origin, when fused with the specific, has a generic term that is similar in meaning to the French or English generic of the toponym. Examples are Badjirrajirra Creek, Whingawarrena Hill and Mount Gnurdungning. Whilst names such as these are quite acceptable the use of a generic term with an Aboriginal name is not mandatory.

1.3.2 Names starting with 'The'

A definite article is a part of speech which is used in front of a noun. They are sometimes used in reference to certain types of topographic locations. 'The' is the only definite article used in Australian English. Some examples where one-word names required a capitalised article include, The Arrows, The Causeway, The Deadwater and De Grey.

New road and locality names shall not include the definite article 'The', for example, The Avenue, The Esplanade or The Strand.

The use or retention of the definite article 'The' will only be considered in exceptional circumstances and then only where necessary to give emphasis to a unique or outstanding topographical feature.

1.3.3 Use of prepositions

Prepositions shall not be used when naming topographical features, administrative boundaries or roads. Common prepositions include, 'about', 'above', 'between', 'inside', 'near', 'of', 'onto', etc.

1.3.4 Name extensions, destinations, suffixes or prefixes

The use of name extensions, qualifying terminology, cardinal indicators, prefixes or suffixes (for example, Upper, New, North, South, Park, Grove, Heights, Waters etc.) shall not be permitted for new road and locality names.

Suffixes for roads, localities and topographic feature names shall not be used, for example, Babakin North West Road, Dead Horse Hill West Road, Wyening West Road. The use of directional or other similar devices as suffixes to uniquely define a name can lead to confusion and unnecessary duplication and therefore will not be approved for use.

New destination-to-destination names, for example, Midland-Perth Road, shall not be permitted.

Pre-existing road names that include a hyphen in the official name shall remain and be shown with the hyphen in all usage, for example, Miling-Moora Road.

The use or retention of name extensions, cardinal indicators, prefixes or suffixes will only be considered in exceptional circumstances and then only where necessary to give emphasis to a unique or outstanding topographical feature.

1.3.5 Use of the words 'city', 'town' or 'shire'

The use of the words 'city', 'town' or 'shire' shall not be approved as part of a road, administrative boundary, locality or topographic feature, alone or in combination with other words unless assigned under the *Local Government Act 1995* or the *Land Administration Act 1997*.

1.3.6 Accepted use of capitalisation

Capitalisation is writing a word with its first letter as a capital letter (upper-case) and the remaining letters in lower case. Words considered to be a part of a proper topographic name shall be capitalised, including all the adjectives, common nouns, and the definite article.

Examples include:

Aurillia Creek Racecourse Branch Big Ti Tree Creek De La Poer Range Nature Reserve

Exceptions to the rule of capitalisation include articles and prepositions within multiple word names. When the generic part of a name is purposely omitted, the definite article preceding the specific name shall not be capitalised.

Archipelago of the Recherche King of the West Lake Pass of the Abencerrages

Proper names of topographic entities such as regions, political divisions, populated places, localities, and physical features shall be capitalised in both the singular and plural.

Beaufort Plains (Homestead)
Badgingarra Ward, Dandaragan (local government ward boundary)
Samson Brook Catchment Area

1.3.7 Possessive apostrophe

When naming roads, administrative boundaries or topographical features the possessive apostrophe shall not be used. The use of such an apostrophe in the English language denotes ownership, possession, or reflects association or affiliation to something.

In all cases of topographic features, localities and roads which have been named in the past containing an element that has historically been written with a final –'s or –s', the apostrophe is to be removed completely, for example St Georges Terrace, Gentles Corner, Keanes Point.

An apostrophe forming part of a name may be included, for example O'Connor, A'Dale, D'Orlando.

Á

1.3.8 Use of hyphens and the word 'and'

The use of hyphens to connect parts of names shall not be used. However, hyphens used in administrative names, for example, City of Kalgoorlie-Boulder, Shire of Augusta-Margaret River, may be used.

In all cases of topographic features and roads which have been named in the past containing an element that has historically been written with a hyphen, the hyphen as part of the name shall be retained, for example, Bee-Eater Creek, Baulu-Wah Community, Minilya-Exmouth Road.

The word 'and' is not to be used

1.3.9 Diacritical marks

Diacritical marks, also known as diacritics, are not used in Australian English names. In the case of names derived from languages other than English, any diacritical marks shall not be carried over to the English form, for example, Géographe Bay becomes Geographe Bay and Cape Péron is Cape Peron.

1.3.10 Punctuation

The following types of punctuation as used in Australian English, shall not be included as part of a geographic name: period (full stop), comma, colon, semi-colon, quotation marks, exclamation mark, question mark, ellipsis, hyphen, dash, apostrophe and parenthesis.

Á

1.3.11 Symbols and logo grams

Symbols or logograms are used in written language to represent an entire word or unit of speech. Examples in English include numerals and symbols such as &, @, @, &,m or @ # and %.

When naming roads, administrative boundaries or topographical features symbols or logograms shall not be used.

Á

1.3.12 Numbers in names

Numbers or roman numerals included as all or part of a road, administrative boundary or topographical feature name shall be written in full, for example, One Arm Point and not 1 Arm Point, Seventh Avenue and not 7th Avenue or VII Avenue.

1.4 Commemorative names

In the past, many topographical features and places in Western Australia were often named after living persons, an event or another place. It was common practice to bestow the names of benefactors, members of the Royal Family, international and national figures, crews of vessels, members of expeditions, survey assistants, and family members left at home, many of whom had no connection with the feature that was named after them. This practice is no longer supported.

A commemorative name applied to a road or locality shall only use the surname of a person posthumously.

A commemorative name applied to a topographic feature may use the first name and surname of a person; although, it is preferred that only the surname is used.

A commemorative name applied to local parks and recreational reserves may use the first name and surname of a person; although, it is preferred that only the surname is used.

1.4.1 New commemorative naming proposals

Landgate recognises the significance of historic commemorative naming and encourages the continued recognition of outstanding achievements, contributions to the community and significant events.

The following policies shall apply to all commemorative naming proposals:

- all commemorative name proposals shall meet the same criteria required of any other name proposal
- all commemorative naming proposals must include evidence of support by the wider community and reach beyond a single local government, person or special interest group
- a commemorative name shall not be used to commemorate victims of, or mark the location of, accidents or tragedies
- prior or current ownership of land does not confer the right or entitlement to apply a commemorative name
- the use of unofficial commemorative names in publications, or in landscape dedications or markers, is no assurance that they will be adopted into official names records
- a commemorative name shall not be considered for adoption if a well-established and acceptable name already exists for the feature.

1.4.2 Use of personal names

Landgate will not accept a commemorative naming proposal of a person whilst they are still alive for a road or locality.

Requests to approve names that commemorate, or that may be construed to commemorate, living persons will also not be accepted.

The approval of a name to commemorate an individual will only be considered;

- posthumously
- permission of the immediate family must be obtained. Where the person has been deceased for more than 10 years and contact with the immediate family could not be established appropriate consultation must be carried out
- based on a demonstrated record of achievement

- having had a direct and long-term association with the location and made a significant contribution to the area
- the proposal commemorating an individual with an outstanding national or international reputation has had a direct association with the area in which it is to be located
- such application is in the public interest
- there is evidence of broad community support for the proposal.

The following will not be considered as appropriate grounds for a commemorative naming request:

- current or past ownership of the land is not considered sufficient grounds
- precedence of existing names
- past or ongoing public service within all levels of government
- names will not be supported after a person who has sponsored the development of the area, or was a commercial developer.

Use of nicknames, epithets or informal names

The use of nicknames or other informal names may also be used but only in combination with the surname, for example, Snow Bennett Park. The approval of such names will be at the GNC's discretion as the preference is for only the surname to be used. The use of elongated names such as Harold 'Snow' Bennett Park will not be considered.

Alternate commemorative naming options

If a local government or community group wishes to commemorate a living person, they should consider an alternative option. Section 5: Local parks and recreational reserves, may meet their needs for commemorative naming of living people.

The local government may prefer to commemoratively name buildings and/or other community infrastructure after living people. It is however requested that the normal naming policies and standards should still be applied to avoid duplications and any possible confusion with other such facilities.

Á

1.4.3 Honouring living people by the Minister

In rare circumstances the Minister at his or her discretion may approve a commemorative name of a living person for a road or locality, where they have attained exceptional achievements at state, national or international level, requiring special recognition.

The Minister will not approve a name:

- that could be considered offensive
- exposes the State Government to legal risk or widespread public criticism
- is connected to a religious group, political group or commercial enterprise where they are likely to cause public divisiveness.

1.4.4 Use of initials

The initials of a given name shall not to be used in any instances. For example, a feature named Smith Park is easier to identify than one named J.K. Smith Park as it could be incorrectly referred to as JK Park, K Park, Smith Park by the public.

1.4.5 Titles, honorifics and post nominals

A title is added to the beginning of someone's name to signify respect (such as the honorific of Sir, Madam etc), an official position or a professional or academic qualification.

Some titles are also hereditary. Post nominals are the letters or abbreviations often seen after someone's name signifying that the individual holds a position, office or honour.

When naming a topographic feature, administrative boundary or road after a person who has earned the honour of a title or postnominal, these shall not form part of the official name. For example, the use of Doctor, Professor, or General is not permitted as part of a name. Similarly, military, service and academic post nominals (for example QC, JP, MBE, AC) are not permitted as part of a name either.

When submitting a naming request for a person who has a relevant title, honorific or post nominal, information pertaining to the origin of the name must be submitted with the naming application and contain all relevant references to the titles or honour/s the person may hold.

1.4.6 Use of animal names

The use of animal names shall only be approved in certain circumstances. Animal names and breed names of significance to the area or state will be considered where supported by appropriate evidence.

The use of pet names will not be supported.

1.4.7 Commemorating events

When submitting a request to commemorate an event, at least five years must have elapsed since the event occurred. A commemorative name shall not be used to mark the location of accidents or tragedies.

1.4.8 Use of the word 'Bicentennial'

Requests to use 'Bicentennial' as an official name, or as part of a name, previously required the written approval from the relevant Federal Minister responsible for the Australian Bicentennial Authority Act 1980 (Commonwealth). This responsibility has been removed as a result of the act being repealed by the Statute Stocktake Bill 1999 (Commonwealth), however each application requesting the use of this word will be reviewed on a case by case basis to ensure it is being used decorously and in context.

1.4.9 Use of the word 'Royal'

In the past, the use of 'Royal' was only able to be used as an official name, or as part of a name, if such a proposal had been granted a Royal Charter as permitted by the sovereign on the advice of the Privy Council which advises the head of state (Commonwealth) on state, historic and other matters which fall outside the jurisdictions of Ministerial portfolios.

The administration of the use of the word 'Royal' is now overseen by the Constitutional Settlement Division of the Cabinet Office (UK) and no longer denotes the existence of a Royal Charter.

Examples of its use are Royal Perth Hospital, Royal Geographical Society and the Royal Western Australian Historical Society.

1.4.10 Abbreviations

Abbreviations shall not be accepted for any official topographical features, administrative boundaries, localities or road name nomenclature in Western Australia. The use of Mount and Point in a name shall not be abbreviated to 'Mt' or 'Pt', they are to be used in full.

The only exception to this policy is in the use of the honorific Saint which is able to be shortened to the internationally recognised abbreviation of 'St'.

For the purpose of consistency, names which begin with Mc, Mac, M' or O' must not have a space included between the Mc, Mac, M' or O' and the rest of the name.

1.4.11 Defence words and acronyms

Commonwealth legislation, *Defence (prohibited words and letters) Regulations 1957*, controls the use of any word, words or groups of letters pertaining to the Naval, Military or Air Forces or a service or body of persons associated with the defence of the Commonwealth.

Any applications seeking the consent to use such words shall be made in writing to the Minister of Defence and must state the grounds upon which the application is being made. The Minister may then either give consent for or refuse the application.

All applications for the use of such a word, words or groups of letters must still be made as a part of a normal naming application to Landgate and they will only be considered if the proposed names meet all the other required naming policies.

Examples of prohibited word/s and letters are (but not limited to):

- Australian Air Force
- Australian Air Force Reserve AAFR
- Australian Army
- Australian Defence Force ADF
- Australian Navv
- Defence Force
- Her Majesty's Australian Ship HMAS
- Royal Australian Air Force RAAF
- Royal Australian Navy RAN.

1.4.12 Protection of the word Anzac

The word Anzac is a proper noun and as such the first letter is upper case and the rest of the word is lower case. ANZAC should be used where the Australian and New Zealand Army Corps as an army formation or battle grouping is being referred to, for example 'the landing of the ANZAC' or 'the ANZAC forces'. Legislation in Australia, New Zealand and the United Kingdom has been enacted to protect the word 'Anzac'.

In Australia, the Protection of Word 'Anzac' Regulations were made in 1921 under the War Precautions Act Repeal Act 1920 to protect the word 'Anzac', and any word which resembles it, from inappropriate use.

Under the Regulations no person may use the word 'Anzac', or any word resembling it, in connection with:

'any trade, business, calling or profession or in connexion with any entertainment or any lottery or art union or as the name or part of the name of any private residence, boat, vehicle or charitable or other institution, or any building in connexion therewith.' (Regulation 2 (1))

without the authority of the Minister for Veterans' Affairs.

Uses which are allowed under the regulations

While most uses of the word 'Anzac' require the authority of the Minister for Veterans' Affairs, there are a couple of uses that are excluded from this requirement under the Regulations.

These are:

- the naming of a street, road or park in which, or in the immediate vicinity of which, there is situated a public memorial relating to the war which commenced on the fourth day of August, 1914, or the war which commenced on the third day of September, 1939; (Regulation 3 (2a)); and
- the naming or re-naming of a street, road or park the name of which at the commencement of this regulation contained the word 'Anzac' or any word resembling the word 'Anzac'. (Regulation 3 (2b)).

Applications for obtaining consent for the use of the word Anzac where it does not comply with the uses as outlined above will require the Minister for Veterans Affairs' consent. Please contact the relevant Minister for advice where required.

Naming applications for use of the word 'Anzac' in any topographic road, locality or feature, name must be made as a part of the normal process to Landgate. Where the proposed name meets all other naming policies Landgate will provide guidance to the applicant in obtaining prior permission from the Minister for Veterans Affairs.

1.5 Naming places of state significance

The Minister at their discretion may name a place of state significance as identified by the state government.

Where a local government, or member of the public may have identified a place of state significance requiring naming, or a place that is of significance to the state, they should liaise with their local Member of Parliament before requesting Landgate to review the proposed name for suitability.

The Premier and Ministers may also refer to the Minister for Lands a name or place of state significance.

The Minister on behalf of the state government may at their discretion approve the name.

Landgate will record names of state significance that have been identified on behalf of, and endorsed by the state government for future use.

1.6 Government, residential and commercial names and facilities

1.6.1 Nomenclature governed by other statutory authorities

The names of local governments, and other legal entities as created by, or resulting from, legislation by the appropriate government shall be accepted by Landgate.

Such naming should adhere to the spelling and language form of names specifically legislated by commonwealth or state governments. Commonwealth and state government departments and agencies with statutory authority to establish such named features should consult with Landgate when considering names for new municipalities and similar legal land divisions.

Names for facilities established by postal authorities, railway companies, and major public utilities should be in keeping with the Landgate naming policies and standards. Names established for land divisions by federal, provincial, and territorial departments should also comply with Landgate naming policies and standards and shall also be accepted.

Uses which are allowed under the regulations

Where a feature is within an area in the state of Western Australia that falls under the control of the Commonwealth it shall be officially named by Landgate.

Before Landgate assigns a name to a feature under commonwealth control, it shall consult with the relevant commonwealth authority and all relevant naming policies must apply.

Under section 52(ii) of the Australian Constitution the Commonwealth is granted exclusive power over places it controls, for example airports, post offices and defence establishments. Although the Commonwealth has control, it does not have the legislative power to assign or alter official names.

1.6.2 Naming of government facilities

Some names are governed by other agencies, authorities or commonwealth, state, territory or local governments. It is expected that the required naming policies will be applied to avoid unnecessary duplications and any possible confusion.

Landgate is to be notified of such naming actions so that the information is included in the State's Gazetteer and made available for use by the community, essential and emergency service responders.

1.6.3 Naming buildings, infrastructure and facilities

The naming of buildings, infrastructure and facilities of significance to the community provides an opportunity to honour individuals and groups who deserve recognition in a visible and enduring way. They also present an opportunity to emphasise important landmarks, topographical features or historical events and should not be given lightly.

It is important that any new name for a building, infrastructure or facility does not conflict with existing names.

Suitable names for such features should be assessed against the following criteria:

- whether the name has geographical, historical, cultural or local significance
- if a living person is nominated, they must have contributed time, money or services to the community that were not part of their work, for at least 10 years
- named after people who have been recognised in their field of expertise at a state, national or higher level, for at least 10 years
- names shall not include persons who have been convicted of criminal offences
- family names that have already been used are not to be considered even though it refers to a different family. Consideration may be given to using the person's full name for example Joe Smith Library
- buildings, infrastructure and facilities named after a person may include an appended functional title where this would serve to clarify the location of the building or assist in identification.

Corporate names should be avoided for permanent recognition.

1.6.4 Business and commercial names

Approval shall not be given to the naming of roads, administrative boundaries or topographic features after commercial businesses, trade names and not-for-profit organisations. This policy is to ensure that no commercial advantage or disadvantage arises from such naming proposals.

Exceptions allowed due to historical context

Exceptions may apply where the business or organisation has had a proven historic association with the area in which the proposal is located. This association with the area must be proven to have existed over a substantial period of time and is held in strong regard by the community. In such instances, all applications must outline the reasons for proposing the name and provide evidence of the business or organisation's association with the area.

The formal approval of such names will be at the GNC's discretion.

1.6.5 Use of 'Limited' or 'Proprietary' in a name

The use of the words 'Limited' or 'Proprietary', or their abbreviations, either in combination with other words or alone shall not be permitted.

1.6.6 Estate, promotional, neighbourhood and regional names

Estate, subdivisional or promotional (vanity) names of a subdivision or development used for the marketing of real estate shall not be accepted as a substitute for an official locality name. Such names undermine the correct use of property street addressing and create potential for confusion to emergency service responders and future residents. They shall not have any official recognition within Western Australia.

Such names shall only be used by developers in marketing documents in the early stages of a development and must be used in conjunction with the official locality name. They cannot be used without the official locality name being used (for example, Ranford Estate, Canning Vale or Brighton Estate, Butler) when advertising houses or land for sale and in general correspondence.

When such names are selected for use, they should conform to general naming policies and standards, such as avoiding duplication and only using a locality name as an estate name when the estate is actually situated within the locality of that name.

Landgate is to be informed of all such names so that they can be recorded for information purposes to assist with emergency service response coordination.

The names of existing infrastructure such as shopping precincts, schools and other facilities shall not be considered as suitable names for a locality unless they conform to the general naming policies and standards.

1.7 Name assignment, duplication and extents

1.7.1 Names associated to a place

Names submitted for features and administrative boundaries should be relevant to the local area. Infrastructure features should where possible use the name of the locality it is situated within. If a historic 'theme' is chosen for road names, that theme must relate to the area in which the roads are to be located.

When a feature, administrative boundary or road is of greater than local significance, the name should be relevant to the wider community.

Examples of where a feature, administrative boundary or road is considered to be of greater than local significance include:

- it is located in two or more local government areas
- it is located in a significant tourist precinct
- it is proposed to be created as part of a state or federal government project
- it is a major waterway
- it is a major undersea or shoreline feature
- it has major cultural, natural or recreational landscape features
- it is linked to a significant Aboriginal feature, story or landscape.

1.7.2 Ensuring names are not duplicated

Names proposed for unnamed topographic features and administrative boundaries shall not be duplicated. Duplicated names are considered to be two or more names which are within the same locality, within close proximity and those which are identical or have similar spelling or pronunciation. Duplicated names may lead to confusion for the public and to emergency service responders.

Where established names are duplicated or are similar in sound or spelling (homonymous), and are likely to cause confusion, consultation with the relevant government agency, local government and, if required, the wider community shall be undertaken to achieve a differentiation between them.

Consideration of proposed duplicated names

This policy does not preclude the use of duplicated names with a different generic and when Landgate is satisfied that the duplication will not cause confusion. Such features shall be situated within reasonable proximity to the associated source, for example Beedelup Falls is situated on Beedelup Brook within Beedelup National Park.

Close proximity to existing names

Close proximity for duplication is considered to be the following:

- metropolitan and urban area, within 10km (a metropolitan area which consists of a city and its surrounding localities, for example regional urban areas such as the Cities of Albany, Bunbury, Busselton, Greater Geraldton and Kalgoorlie-Boulder. For the purpose of this policy the Perth metropolitan area extends (and includes) north from the City of Wanneroo, east to the City of Swan, Shire of Kalamunda, Shire of Mundaring, City of Armadale and south to the City of Mandurah.
- rural or remote area within 50km (a rural or remote area is an area located outside of cities and major towns).

Topographical feature names near state boundaries

If a topographical feature is situated near a state boundary, care must be taken to avoid duplication with names used in the other states or territories according to the distances prescribed above.

Locality names are to be unique within Australia. When considering assignment of locality names, applicants should refer to Section 4: Localities.

Locality names

There shall be no duplication of locality names within the state or nationally. Duplicated names are considered to be any existing locality or administrative boundary name which is spelt exactly or is considered to have a similar spelling or pronunciation.

1.7.3 Assigning extents to a feature, administrative boundary or road

When a proposal to name a feature, administrative boundary or road is being considered, the application must include maps or diagrams clearly defining the area and/or extent to which the name will apply.

At a minimum, a proposal for a feature (excluding a waterway) must include the centroid coordinates, an administrative boundary must include the full polygon extent and its relationship to the exiting cadastre and a road or waterway must include the full start and end points of its linear extent, for example the name of a road should apply from one end of the road to the other - to the points where the road finishes or intersects with other roads and the names of waterways should apply from the beginning of the watercourse to its confluence with another waterway or body.

1.7.4 Features which cross state and territory borders

In accordance with national naming policies, the name for any feature that crosses a state/territory boundary must be the same on both sides of that boundary. The selection of a name for such a feature shall be by agreement between Landgate and the Northern Territory and/or South Australian governments.

The primary responsibility for obtaining consensus should rest with the authority in the state or territory in which the feature was first named or that which has the largest extent within its boundaries.

1.7.5 Coastal and maritime features

Coastal waters and high water features

The naming of features which are exposed at low tide, those permanently above sea level (high water features) and seabed features which are situated within Western Australia's coastal waters, is the responsibility of the relevant statutory authority or agency.

In general terms, Landgate has the jurisdiction to name features in all areas which are three nautical miles seaward off the coast

Undersea features and maritime names

When assigning or altering the name of an undersea or prominent coastal feature, Landgate shall consult with the Australian Hydrographic Service (AHS) which is responsible for the management of undersea features and maritime names.

The AHS's responsibilities encompass all aspects of researching, processing and management of:

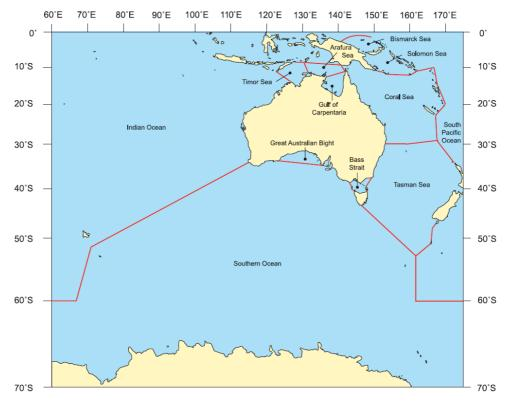
- undersea feature names external to the coastal waters of Australia
- the limits and names of oceans and seas adjacent
- names of maritime and navigational features, and coastal, hydrographic and oceanographic features not managed by commonwealth and state place names bodies.

The AHS maintains the Maritime Gazetteer of Australia which comprises of names shown on Australian nautical paper charts. This gazetteer can be accessed at http://www.hydro.gov.au/.

Limits of oceans and seas

The AHS has the responsibility for maintaining and administering the limits of oceans and seas adjacent to Australia, the external territories and the Australian Antarctic Territory.

The limits are published in the International Hydrographic Organization (IHO) publication S-23 'Limits of Oceans and Seas'. S-23 is used as a technical reference document and has been determined solely for hydrographic purposes and is not to be interpreted as having any legal or political associations.



Source: Limits of Oceans and Seas fact sheet – Australian Hydrographic Service

1.8 Community consultation and lodging objections

1.8.1 Consulting with the community

Any proposal requesting the renaming of an approved name or any new naming proposal considered to be of significance to the immediate or extended community must include evidence of consultation with the community. Local governments must ensure that the level and form of consultation undertaken reflects the significance of the naming proposal.

This policy does not apply to the naming of new roads within subdivisions where there are currently no residents, businesses or ratepayers who will be directly affected. With the use of Aboriginal names, Section 7: Appropriate use of Aboriginal and dual naming applies.

The immediate community is defined as including residents, ratepayers and businesses within the immediate area who are directly affected by the submission.

The extended community includes residents, ratepayers and businesses surrounding the area directly affected by the proposal, any visitor groups to the area, and government or non-government organisations with an interest in the area.

Where there is a risk to public safety, Landgate may endorse naming proposals in the absence of community support if it is deemed that the proposal will reduce the risk to safety. Formal approval of the Minister will then be sought.

This further information regarding community consultation requirements and procedures can be found within Section 9: A Guide to Consultation.

1.8.2 Lodging and considering objections

An objection is a way for members of the community to inform the proposer of a naming application that one or more person disagrees with a naming or renaming proposal.

Lodging objections

Any person or organisation may lodge objections to a naming, renaming or boundary change proposal during the public consultation period administered by the relevant local government. Objections must be lodged directly with the local government within the allocated time for feedback.

Considering objections

Any objections received during the public consultation period must be given consideration by the local government. All objections must be included in an assessment report, stating the objection and indicating relevance to the guidelines and council's consideration/response to said objection. Consideration need only be given to those objections that relate to concerns of non-conformance to the naming. Further information to assist with public consultation and administering objections is available in Section 9: A Guide to Consultation.

1.9 Referenced documents

The following are referred to within this document:

- AS 1742.6-2004 Manual of uniform traffic control devices Tourist and service signs
- AS/NZS 4819:2011 Rural and urban addressing
- Australian Bicentennial Authority Act, 1980 (Commonwealth)
- Commonwealth of Australia Constitution Act (The Constitution), 1900
- Defence (prohibited words and letters) Regulations, 1957 (Commonwealth)
- Electoral Act 1907
- Guidelines for the Consistent Use of Place Names, ICSM, April 2012 (includes Guidelines for the Use of Aboriginal and Torres Strait Islander Place Names, and Dual Naming Depiction Guidelines)
- Land Administration Act 1997
- Land Information Act 2007
- Land Information Authority Regulations 2007
- Local Government Act 1995
- Protection of Word 'Anzac' Regulations, Statutory Rules 1921 No. 2 as amended made under the War Precautions Act Repeal Act 1920
- Section 52(ii) of the Australian Constitution
- Undersea Features Names and Maritime Place Names fact sheet Australian Hydrographic Office.

1.10 Definitions, terminology and acronyms – Sections 1-9

AAD Australian Antarctic Division.

A shortened form of a word or phrase. Usually consists of a letter Abbreviation

> or group of letters taken from the word or phrase. For example, the word abbreviation can itself be represented by abbr., abbrv. or

The position along the road where the public may access an Access point

address site.

A word formed from the initial letters or groups of letters of words in Acronym

a set phrase or series of words, as ANZAC for the Australian and

New Zealand Army Corps.

Address site A site for which an address is being assigned.

AHS

Australian Hydrographic Service.

Alternative name

A name that is an alternative to another name for the same feature. **ANPS**

Australian National Placenames Survey.

is used as a substitute for a missing letter or letters in a word **Apostrophe**

(cannot = can't), to show the possessive case (Jane's room) and in

the plural of letters, some numbers and abbreviations. Approval A written report enabling the adoption of road, administrative

boundary or feature names on behalf of the Minister for Lands via

delegated authority.

ASEPSW Asia South East, Pacific South West Division, one of 23

> linguistic/geographical divisions within UNGEGN. Consisting of or relating to two names or terms.

Binomial **CNGA** Committee for Geographical Names in Australasia.

Colon is used to direct attention to matter (such as a list, an

explanation, a quotation, or amplification) that follows.

Comma is used to indicate the separation of elements within the

grammatical structure of a sentence.

is used to indicate a break in the thought or structure of a Dash

sentence.

Definite Article 'The' is the only definite article used in English. It is used to restrict

the meaning of a noun to make it refer to something that is known

by both the speaker or writer and the listener or reader:

Dual name A name that consists of two names that must be used together.

usually one Aboriginal and one European.

Endonym Name of a geographical feature in an official or well-established

language occurring in that area where the feature is located.

Established Name A geographic name that has appeared consistently in written usage

and (or) has been expressed consistently in verbal usage, and that is supported by historical and (or) current written materials and (or)

in folklore.

Euphonious An agreeableness in sounds, pleasant to the ear, harmonious.

Exonym Name used in a specific language for a geographical feature

situated outside the area where that language is spoken, and differing in its form from the name used in an official or wellestablished language of that area where the geographical feature

is located.

Formed In relation to a road, means that it is physically constructed or

prepared for passage by vehicles or pedestrians.

Gazetteer A geographical dictionary or directory which contains important

> reference information about geographical features, localities and roads. Can contain information such as the location of places,

dimensions of physical features, origins and derivations.

Great Barrier Reef Marine Park Authority. **GBRMPA**

Generic Relating to or descriptive of an entire group or class, general. Geographic Something of or relating to geography; concerning the topography

of a specific region.

Geographic Feature Natural or man-made feature on the earth. There are two types;

natural geographic features and man-made geographic features.

Geographic Name A name applied to a geographic feature; is the proper name,

specific term, or expression by which a particular geographic entity is, or was, known; any relatively permanent part of the natural or manmade landscape or seascape that has a recognisable identity within a particular cultural context; may refer to any place, feature, or area on the Earth's surface, or to a related group of similar

places, features, or areas.

GEONOMA A technical database maintained by Landgate which contains the

official Western Australian gazetteer and other pertinent

geographical names information.

GNC Geographic Names Committee

Guideline(s) Information provided to assist in understanding a principle, policy,

or procedure.

Historical Name A geographic name given and used during the early history of a

place or feature; the name may be either obsolete or in current

use.

Historic = 100 years

Homonymous Having the same or corresponding sound or name.

Honorific A title, phrase or grammatical form conveying respect.

Hyphen - is used between parts of a word. It can be used to split a word

by syllables to fit on a line of text.

ICSM Intergovernmental Committee on Surveying and Mapping.

LGA Local government authority.

Local Government The third tier of government administered by states and territories.

They may be referred to as shires, towns or cities.

Local Usage A geographic name commonly and currently used for an entity,

whether in verbal and (or) written form, by persons having frequent enough contact with the entity to use the name on a frequent basis.

Locality A geographical area defining a neighbourhood or community of interest. Localities are usually rural in character though the name is

interchangeable with suburb which is used to describe more urban

areas.

Logogram Is a conventional abbreviated symbol for a frequently recurring

word or phrase, for example &, @, \$ or ©.

MRWA Main Roads Western Australia

Official Name A geographic name, and its written form and application, approved

or recognized as official by the Geographic Names Committee for use throughout Western Australia. An official name is established either by policy or decision of the secretariat and/or the Geographic

Names Committee.

Orthography Specifies or defines the set of symbols (script) used in a language,

and the rules about how to write these symbols. It generally refers to spelling but this is considered only part of orthography, with other elements including hyphenation, capitalization, word breaks,

emphasis, and punctuation.

Parenthesis () is used to amplify or explain a word, phrase, or sentence

inserted in a passage.

PCPN Permanent Committee on Place Names
Period or Full Stop . is used to mark the end of a sentence.

Placename Same as geographic name.

Policy A statement of regulation(s) relating to particular toponymic

circumstances; used to guide and determine present and future

decisions.

Posthumous

Published or awarded after a person's death.

Preposition Us

Usually indicates the temporal, spatial or logical relationship of its object to the rest of the sentence as in the following examples; the book is on the table; the book is beneath the table. The most common prepositions are 'about' 'above' 'across' 'after' 'against' 'along' 'among' 'around' 'at' 'before' 'behind' 'below' 'beneath' 'beside' 'between' 'beyond' 'but' 'by' 'despite' 'down' 'during' 'except' 'for' 'from' 'in' 'inside' 'into' 'like' 'near' 'of' 'off' 'on' 'onto' 'out' 'outside' 'over' 'past' 'since' 'through' 'throughout' 'till' 'to' 'toward' 'under' 'underneath' 'until' 'up' 'upon' 'with' 'within' and

'without'.

Principle An accepted or professed rule of action or conduct that applies to

all toponymic conditions that fall under its scope; used to guide and

determine present and future decisions.

Procedure(s) A set of instructions outlining steps to accomplish a particular goal,

such as submitting name proposals to the Geographic Names Committee; an act or a manner of proceeding in any action or

process; conduct.

Quotation Marks ' ' are used chiefly to indicate the beginning and the end of a

quotation in which the exact phraseology of another person, or of a

text, is directly cited.

Reserve Register A register of road name prefixes reserved by a local government

for its specific future use. They are recorded within the State's

Gazetteer with the feature class of RVRD.

Road For the purpose of this document, roads are all open ways for the

passage of vehicles and people and they may or may not be formed or constructed. They also include private roads that are

open to public use and the delivery of services.

SCAR Scientific Committee on Antarctic Research.
SCUFN Sub-Committee on Undersea Feature Names.

Secretariat An office (team) responsible for the administrative affairs of a

legislative body, committee or organisation.

Semicolon ; is used to connect independent clauses indicating a closer

relationship between the clauses than a period, or full stop, does.

Sequential In a logical order, not necessarily uniformly. Shall Indicates that a statement is mandatory.

Should Indicates a recommendation which may indicate a highly desirable

outcome that is not mandatory only because of exceptional cases.

Specific Explicitly set forth, definite.

State Road A road managed by Main Roads Western Australia.

Suburb A geographical area defining a neighbourhood or community of

interest. A suburb is urban in character though the name is interchangeable with Locality which is usually used to describe a

rural area.

Symbol Is a character mark, for example \odot , \$, m or #.

Topographic A detailed, precise description of a place or region; a graphic

representation of the surface features of a place or region on a

map, indicating their relative positions and elevations.

Topography The science or practice of describing a particular place, city, town,

tract of land; the accurate and detailed delineation and description

of any earth feature or cultural place.

Toponomy The scientific study of place names (toponyms), their origins,

meanings, use and typology.

Unnamed Feature A geographic entity that is not known to have had a verbal or

written name.

Unofficial Name A geographic name not formally recognised as official.

Variant Name A name or spelling, once or currently used to refer to a particular

geographic entity, other than the official name.

Verbal Name A name used by people when referring to a place, feature, or area

in their own language as commonly spoken every day.

Written Name A geographic name in handwritten or printed form; for example,

handwritten letters, diaries, and logs or names printed in

newspapers or on maps or recorded in official, digital records.

1.11 Updating these policies and procedures

With constant improvements and changes in the spatial information sector, it may be necessary to occasionally update these policies to ensure up-to-date standards are reflected.

Updates will need to be endorsed by the GNC and approved by the Minister. Any approved amendments will be published on the Landgate webpage.

1.11.1 Update register

Version	Date	Section	Amendment
Draft	01/09/2015	Whole Document	
Draft	20/10/2015	Whole Document	Editing
Update 0.1	14/6/2017	Foreword, Sections 1, 2 & 5	Ministers endorsement of GNC Policy amendments; Reserve Name Register Commemorative Naming State Significant Names Naming of Parks and Reserves (minor edit)
Update 0.1	26/06/2017	Whole Document	Minor edits, updated to comply with Landgate Style Guide

Section 2: Roads

Introduction

For the purposes of these policies, a road is considered to be any public or private landbased thoroughfare or course navigable by vehicle or foot that can be used for assigning addresses or allowing access between points or to a feature. Examples of roads include alleyways, roads, streets, highways, fire tracks, bike paths and walking tracks.

Using this section of the policy

Within Western Australia road naming is standardised to facilitate the application of correct address information and to ensure that a consistent approach is undertaken to benefit emergency service responders, transport and service delivery. If established policies for road naming were not applied, the provisions of emergency service responders, utilities and postal deliveries would be compromised.

In Western Australia the following shall be applied:

- all roads shall be named, including private roads which are open to public access or for the delivery of services. This includes but is not limited to:
 - major state roads, highways, motorways and freeways
 - roads within complexes such as universities, hospitals and retirement villages
 - roads within conservation reserves, state forests, water reserves and any other government administered land
 - pedestrian-only roads such as paths, trails, malls or steps
 - all road naming proposals shall be submitted to Landgate for approval.

Any proposal to name, rename or extend a road shall clearly indicate the full extent of the road to which the name will apply. The extent of a road is considered to be its start and end points. This includes bends, divided carriageway sections and curves which are included between these two points.

A road name shall not be applied in a way that is ambiguous or could cause confusion for road users. The road name should be applied to a single, unobscured and unobstructed roadway that leads from point A to point B, in a clear and logical manner.

Roads are not suitable for dual naming and approval will not be given to such proposals.

Who can officially name roads?

Under the provisions in the *Land Administration Act 1997*, the Minister for Lands (the Minister) has the authority for officially naming and unnaming roads in Western Australia. Through delegated authority, Landgate acts on the Minister's behalf to undertake the administrative responsibilities, including the development of policies and procedures, required for the formal approval of road names.

Which roads can be named?

All roads, whether they are public or private, shall be named and formally approved by Landgate.

Therefore, any land course navigable by vehicle or foot and of interest to local governments, public groups, emergency service response and public service providers must be officially named according to the policies and procedures outlined in this document.

Note: driveways that give access to five or fewer address sites do not need to be named if the properties are adequately addressed on the main road that provides access. Driveways on private land or common property should not be named, unless it can be shown there is a risk to public safety or the name is causing confusion in the delivery of goods and services.

Public roads

A public road is any road that is opened, dedicated or declared to be a public road, whether under the *Land Administration Act 1977, Part 2 – General administration, Division 3 - General* or any other Act.

As a prerequisite to lodgement, all survey documents creating, extending or showing abuttals to roads must show the correct approved road names. If no approved name exists, the new road names must be formally approved by Landgate before the survey can be lodged. To help expedite this process, the developer or their agent should be prompt in lodging a concept plan and a proposal for road names with the relevant local government. Local governments shall then propose the names to Landgate for approval.

Private roads and rights-of-way

A private road is any road that is not a public road which is open to public access or for use by other services. Private roads and rights-of-way must be clearly identified and uniquely named to facilitate the application of standardised addressing to all land parcels in Western Australia.

The delivery of emergency and other services to residents and businesses are often impeded when private road names are not officially recorded. To minimise confusion, standardise address allocations and support emergency service responders, all road naming policies and addressing standards must be applied.

Private roads include but are not limited to:

- some roads or driveways to battle-axe blocks
- roads indicated on community subdivision plans
- roads in various cluster developments
- roads on private property, for example, roads in caravan parks
- other forms of 'rights of way'.

Naming a road on private land does not mean that Landgate, the secretariat, the GNC or the Minister is accepting responsibility for that road other than of ensuring its name meets the required naming policies for Western Australia.

Reserved road names

Local governments may no longer request that eligible road names be reserved for future use within their boundaries. Prior existing reserved road names will automatically lapse five years from original approval, with the Reserve Register to contain no local government requested names from 1 January 2022.

Local governments are encouraged to maintain their own reserve register, using the Landgate on-line form to check for suitability.

Road naming policies

Local governments and other authorities are to ensure that all naming submissions conform to the policies outlined in Section 1, as well as all the policies outlined in this Section.

2.1 Australian Standards AS/NZS 4819:2011 Rural and urban addressing

Except where provisions are already made in these policies, the naming of any road must conform to the provisions of <u>AS/NZS 4819:2011 Rural and urban addressing.</u> The standard outlines how to derive datum points and how address numbers are assigned.

2.1.1 Road extents

Any proposal to name or rename a road needs to clearly indicate the extent to which the name will apply. The extent of a road is considered to be its start and end points, and the course (including bends, divided carriageway sections and curves) of the road between these two points.

Contiguous navigable roads

A named road shall include only one navigable section. If a road design has become obstructed, due to construction of other roads or features, and is separated to become two unconnected navigable sections of road then these road extents must be assigned separate unique road names. This is particularly important when emergency service responders cannot navigate the entire course of the road from one end to the other.

Common separations may include unbridged streams, pedestrian segments, railings etc.

The above does not apply when the separate sections are either of the following:

- two sides of the same road separated by a median strip; or
- part of a classified highway that is split by a section that is assigned a local name where it passes through a town or city.

2.1.2 Laneways and short roads

The increase in urban density in new developments and urban redevelopment has resulted in many narrow short lanes and rights-of-way requiring names. Laneways shall be named if a name is required for addressing purposes or has been created as a public road by survey.

The naming of such roads is supported with a preference for use of the road type LANE and short names consisting of no more than six letters. The leg of a battle-axe lot shall not be considered a laneway.

Roads which are regarded as short, for example a small cul-de-sac or private road with five or less address sites, that are not proposed to be lengthened or will not have additional address sites needed in the future, may not need a separate name. Any address numbers required may be assigned on to the road on which it connects.

2.1.3 Naming malls and pedestrian access ways

Malls and pedestrian access ways shall be named according to the current road naming policies and standards. The names shall be recorded as private road names and may be used for the allocation of street addresses if required.

If a mall or public access way is created as an official reserve and a name is required for the actual reserved area, then the name shall be recorded separately as a road name and as a topographic feature name (reserve).

2.2 Components of a road name

All road name submissions must conform to the policies as outlined in Section 1.

2.2.1 Name element requirements

Every road name shall consist of a single name element followed by a road type, for example Smith Road, Jones Street etc. not Black Swan Drive, John Smith Avenue.

A single length of road shall have only one name.

Road names without a type shall not be used, for example Broadway, Causeway, The Avenue, The Boulevard, The Esplanade, The Mews, The Strand etc.

2.2.2 Road types

All road names shall include a road type.

The road type must be selected from the list as shown in Australian Standards AS/NZS 4819:2011 Rural and urban addressing – Appendix A, Road Types – Australia. A copy of this road types list has been provided in this document in Appendix 2A: Road types suitable for use in Australia.

The road type shall be chosen to convey the function and characteristics of the road as described in the 'description' field of the road type list. Road types may be chosen with the final configuration in mind, for example a road that is first constructed as a cul-de-sac may be given an open-ended street type if it can be confirmed that the road structure will be modified and eventually become a through road.

Road types shall not be used to distinguish different roads of the same or similar sounding names, for example Reed Street, Reed Crescent and Reed Way. Such roads shall be considered as duplicates and are not acceptable.

This also applies to similar sounding names such as Read Street, Rede Crescent and Reid Way.

Other road types suitable for use in Western Australia

In addition to the road types listed in Appendix 2A, there are exceptions where the use of an alternate road prefix or suffix may be requested.

The word 'Jalan' is used as a prefix on roads situated on the Cocos (Keeling) Islands and Christmas Island. The word 'Jalan' is a Malay word for road or street, for example, Jalan Guru and Jalan Perak.

Aboriginal words used to describe paths or tracks may also be used. For example, the word 'Banan' is used exclusively within the Kimberley area as a road type, for example Berewereng Banan and Templetonia Banan.

2.2.3 Unacceptable names

The official naming parameters as detailed in Section 1: Policies and Standards must be applied for all road naming submissions.

As outlined in Section 1: Policy 3.1, names starting with 'the definite article 'THE' shall not be approved for use as a road name, for example The Boardwalk, The Esplanade, The Strand are no longer acceptable road names.

The use of road types as part of a road name shall not be used for example Swan View Road, Southern Crest Road, Beachview Drive, Lakeview Avenue, View Street or Boulevard Way.

As outlined in Section 1: Policy 1.3.4, the use of prefixes and suffixes is not supported. The only exception that may be considered by Landgate is when the name is derived from a local feature of historical significance such as 'Lake Clifton Drive' or 'Mount Meharry Way'.

Destination-to-destination names, for example Harvey-Quindanning Road, are not acceptable, see Section 1: Policy 1.3.4. Where previous naming actions have allowed the use of a hyphen as part of the name, there shall be no space between the names and the hyphen, for example Quairading-York Road is acceptable, Quairading – York Road is not.

The use of numerals in a road name may cause confusion between the name of the road and an address number. Therefore it is not acceptable for a road name to include numbers/numerics, either in full alphabetised or numeric format for example neither Eight, Eighth, 8 or 8th, see Section 1: Policy 1.3.12

2.3 Name duplication

There shall be no road name duplication within a local government, regardless of any differences of road types. All road name submissions must conform to all of the mandatory policies outlined in Section 1: Policy 1.6.

2.3.1 Existing duplicated or similar sounding names

Road names submitted for approval cannot be:

- homonymous, for example similar in spelling to an existing road name
- · similar in sound to an existing road name
- in the same locality as an existing road name
- in an adjoining locality
- in the same local government area
- duplicated more than six times in the metropolitan area, three north and three south of the Swan River
- · duplicated more than 15 times within Western Australia
- · less than 10km from the existing duplication in the metropolitan area
- less than 50km from an existing duplication in rural areas.

These exclusions shall also apply to similar sounding or written names, and to those within similar sounding localities even if they are more than 10km away, for example Forrestfield / Forrestdale, Woodbridge / Woodridge, Fremantle / East Fremantle etc.

Road name duplication should be avoided in adjoining local governments.

2.4 Naming amendments

Road names are intended to be enduring. The renaming of any road is discouraged unless there are good reasons for a change of name.

Reasons that may be considered in support of a name change are:

- · redesign of a road layout
- · changed traffic flow
- · mail delivery problems
- the misspelling of a name in the original application
- name duplication issues
- · property street addressing issues.

Renaming shall be necessary when a road is made into a cul-de-sac, resulting in two or more separated sections of road. Such separations can cause difficulties for emergency service responders and the delivery of other services to the area. The renaming of a portion of separated road may also be used to solve address numbering problems.

Where a change to the name of a road is proposed, the new name selected shall conform to all the necessary naming policies and standards.

For regional roads the change of name must have broad community support, and for local roads, there must be majority support from the affected land owners and residents.

The requirements of emergency service responders for clear, unambiguous road naming shall also be a consideration.

Proposals normally require the support of local government, but the Minister is the final authority in all such matters.

Submissions for road name changes deemed to be non-essential or unnecessary shall incur a service charge.

2.5 Naming roundabouts and rotaries

Roundabouts and rotaries are circular intersections in which traffic travels clockwise around a central island. They are constructed to control traffic, to minimise delay by being able to accommodate large volumes of traffic movements, and to provide adequate sight distances. The primary difference between the two is that rotaries have a significantly larger diameter than roundabouts.

All entrances and exits to roundabouts and rotaries must be clearly named and labelled with adequate signage.

2.5.1 Roundabouts

Roundabouts are circular intersections with specific design and traffic control features. These features include yield control of all entering traffic, channelised approaches, and geometric curvature and features to induce desirable vehicle speeds. They may also include more extensive pedestrian and bicycle features.

Roundabouts shall not have names or address ranges.

2.5.2 Rotaries

Rotaries are characterised by a large diameter (a minimum of 40m). Unlike mos roundabouts, lane changes may be required within a rotary for some movements.

Rotaries may be named however all such naming requests shall adhere to the following:

- · the naming of state road rotaries shall be undertaken through consultation with MRWA
- local government is to be consulted for the naming of rotaries which are under their control
- rotary names shall be unique and not duplicated anywhere within Western Australia
- rotary names should be short and preferably of local Aboriginal origin
- rotary names shall not be named the same as any of their intersecting roads.

Rotaries shall not have address ranges.

2.6 State roads

Main Roads Western Australia (MRWA) is responsible for the management of all freeways, highways and main roads in Western Australia, which are collectively referred to as state roads. Management includes all ramps and rotaries associated with state roads. A list of state roads is available on the MRWA website (www.mainroads.wa.gov.au).

The naming of major state roads shall conform to these naming policies and standards, and shall be referred to the Minister for approval. The process for the selection of names shall include consultation with relevant state and local government agencies and should include consultation with the wider community.

The Minister for Transport has determined that, for all new major roads funded by the state government, MRWA shall consult with government before any action is initiated to identify a suitable name. Advice will then be provided on whether the government is to choose a name, or if MRWA should undertake community consultation or some other action to identify a suitable name or shortlist of names, for consideration by government. MRWA must advise Landgate of the government's chosen or endorsed name.

The official naming parameters as detailed in Section 1: Policies and Standards must be applied for all such naming actions.

2.7 Government managed land

All roads administered by other government agencies and authorities other than local governments, must adhere to all of the relevant Landgate naming policies.

Commonwealth, state, territory or local government authorities or agencies responsible for the management of roads or tracks on land administered by them, shall liaise with Landgate to develop practices and processes for their naming.

Because of the varied nature of roads that fall under the jurisdiction of different state government departments and authorities, Landgate prefers to establish individual naming policies and practices for each department or authority as required.

If a unique set of naming policies and practices has not been established for a relevant government department or authority, then the general Landgate policies shall apply.

2.8 Private, residential and commercial developments

The intention of this subsection is to outline the process for naming or renaming roads created as part of a private, residential or commercial subdivision.

It should be noted that whilst the selection of new road names within new subdivisions is usually the developer/landowner's role, endorsement from the relevant local government(s) is necessary prior to any submissions being made to Landgate.

The developer and the local government(s) should work collaboratively to develop compliant road names for the subdivision.

2.8.1 Roads on private property

Private roads include (but are not limited to) any formed roads and tracks within a commercial logging site, caravan park, retirement village or closed-gate community. If the intention is for these private roads to be used for property street addressing, way finding purposes or for general public access, they must be named in accordance to these policies.

All private roads should be named and submitted for approval, especially if the road gives access to one or more properties that cannot be assigned an alternative unambiguous urban or rural address.

The irregular and ungoverned naming of roads within complexes can lead to confusion and interruption to the efficient delivery of emergency and other essential services. The official approval of road names within such complexes ensures that the details are accessible to the wider community and are included on the majority of relevant organisational and public mapping products.

2.8.2 Compliance

All roads within private, residential or commercial subdivision must be named in accordance with Section 1: General policies and standards.

When plans of subdivision are lodged for registration with Landgate, an audit of the road names will be undertaken. If it can be shown that the road names on a lodged plan have not been officially approved, this will result in delays affecting the approval of lodged surveys and consequently the issuing of certificates of title.

Owners of private land and complexes should liaise with the relevant local government when developing roads on the site. Owners must ensure that road names conform to the Policies and Standards for Geographical naming in Western Australia.

2.9 Tourist drives / routes

To assist the promotion of Western Australia's diverse range of landscapes, scenery and other 'special places' to overseas and eastern states visitors, state tourist and local scenic drives may be determined and named.

2.9.1 State tourist drives

A state tourist drive shall be a quality route which is considered to be of state-wide significance. It should portray and link some of the state's unique natural features or exceptional scenic areas. It must provide a meaningful route for tourists to experience something 'special' and enhance a visitor's tour of the state.

It shall be a requirement that the standard of routes recognised as state tourist drives be kept at a high level. If this criterion is not adhered to, then the value of such routes will be undermined and the value of such an initiative will be diminished.

A route simply linking features such as national parks, state forests, lookouts or other built or natural features is not sufficient to justify a designation as a state tourist drive. They can be used to enhance such a route, but cannot be the sole purpose for it. Similarly, a route that links together a township's normal features and facilities would also not constitute justification for a state Tourist Drive.

2.9.2 Local scenic drives

If a route which does not meet the assessment criteria for a state tourist drive has been recognised as having a reasonable tourism value, then it may be recognised as a local scenic drive.

If the route does not have any tourism merit and may have a negative or misleading impact on tourists and visitors to an area, then no approval for such a route shall be given.

2.9.3 General assessment criteria

Tourism value shall be assessed by the following:

- the tourist drive/route must have significant tourism interest and shall offer an array of significant scenic or natural features which should be of greater interest than the general topography or sights as seen on a regular through route
- the theme and name of the route must reflect its unique characteristics and not conflict with its natural or physical surroundings or any other official feature, road or route within the state or nationally
- routes with generic names like 'Marine Tourist Drive', 'Heritage Tourist Drive' or 'Wildflower Tourist Drive' shall not be approved as they are not unique to a specific location within the state
- the tourist drive/route should not rely on attractions which are strictly seasonal or are not a permanent feature of the route, such as wildflowers
- the proposed tourist drive/route shall be endorsed by the relevant local government(s), local Visitor Centre(s), WA Tourism Commission and a majority of the local community and businesses
- · be as safe as possible for motorists who may be unfamiliar with the local area
- only include sealed maintained roads and avoid any hazardous alignments or grades, or single lane roads which may not be suitable for the volume of tourist traffic that may be attracted to the route
- not follow main arterial roads such as major local government roads and national or state highways except where necessary for short distances (no more than 5kms) to maintain the continuity of the tourist drive/route
- not be located in built up areas or town centres
- avoid intersections or sections of road which may at times be relatively congested with heavy haulage or other non-tourist traffic
- be capable of leading motorists back to the main through route from which they deviated with adequate signage to assist them with continuing their journey.

Tourist information on the general area, including brochures, maps and guides should be made available from tourist centres and other outlets along the route. The route will also need to be marked on maps in roadside information bays wherever they exist.

2.9.4 Submission process to recognise tourist route

Applications for a route to be recognised as a state tourist drive shall be submitted to Landgate.

The application must:

- be supported with a formal resolution from the relevant local government(s)
- indicate that the proposed route is supported by the WA Tourism Commission, Regional Travel Association, local visitor centre, as well as the local community and businesses
- identify the jurisdiction(s) responsible for the erection and ongoing maintenance of direction and other related signs along the route, including the cost of removing the signs if the route fails to meet the criteria for a state tourist drive at some point in the future
- clearly describe the route on a large scale map
- describe the unique natural features or scenic attributes which exist along the route;
- list all significant natural and built attractions along the route with a brief description of each
- include a one or two word name for the route which will be suffixed with the words 'Tourist Drive'
- include a description of how the state tourist drive will be promoted and what marketing collateral will be produced.

2.9.5 Review of current state tourist drives and routes

State tourist drives/routes will be subject to review on a regular basis to ensure that the quality of the route has not diminished or been compromised over time. If a state tourist drive/route loses that special quality it had when first assessed and recognised then the route shall be deleted.

2.9.6 Identification of state scenic drives, tourist drives and routes

Local government is responsible for the establishment and maintenance of such drives and routes including the cost of road signage and its maintenance. The signage of state tourist drives is governed by Australian Standard AS1742. Part 6: Manual of uniform traffic control devices – Tourist and service signs.

Local governments will be required to obtain approval from Main Roads WA (MRWA) for the erection of any route signs which occur on highways and roads under its control.

Supplementary or any other associated Tourist Attraction and Tourist Service signs will be subject to the established approval and funding guidelines available from MRWA and respective local governments.

Road name submission process

Landgate accepts applications for new names relating to roads, localities, administrative boundaries and topographic features. Such applications should be directed to the relevant local government for their endorsement and submission to Landgate.

General information on the process for submitting naming applications is shown at Appendix 1A.

In addition, each road name proposal shall include the following information:

- the reason for the proposal or name change
- · origin of each road name and its source
- a location by local government, locality and estate name if known
- identification on a map clearly indicating extent and precise start and end points
- photographs or sketches

- any other supporting information such as historic articles, reference materials, publications etc
- where applicable, evidence of landowner, family or community support
- if the name is Aboriginal in origin, evidence of support from relevant Aboriginal Community
- if the application is for a renaming, evidence of consultation from the affected residents and property owners is required.

Please refer to Landgate's <u>help guide</u> on Landgate's website for assistance specific to road naming submissions.

Incomplete applications will not be progressed until all the necessary information has been provided.

Section 3: Topographic features

Introduction

For the purposes of these policies, a topographic feature is considered to be a unique geographical place or attribute on the surface of the earth that is easily distinguished within the landscape. Examples include a mountain, watercourse, bay, valley etc.

Using this section of the policy

The naming of topographical features provides instantly recognisable labels to identify geographic entities. As with all naming processes, the duplication of names within an area often causes confusion and misunderstandings even though such duplications have been common within a local government area, the state or nationally in the past.

For Western Australia, features on the surface of the earth are considered collectively according to their form (feature class), for example river, desert, forest, lake etc. These are referred to as geographic or topographic features. The term topographic features for the purposes of this policy will refer to natural features only. The use of the term geographic features will refer to all natural, political and cultural entities.

This section outlines how features can be named, renamed or have their boundaries and spatial reference points determined or realigned.

Who can officially name topographic features?

As per the provisions in the *Land Administration Act 1997*, the Minister for Lands (the Minister) has the authority for officially naming and un-naming all topographic features in Western Australia. Through delegated authority, Landgate acts on the Minister's behalf to undertake the administrative responsibilities, including the development of policies and procedures, required for the formal approval of topographic feature names.

Which features can be named?

All topographic features may be named and formally approved by Landgate. Therefore, any land feature of interest to local governments, public groups, emergency service responders and public service providers should be officially named according to the policies and procedures outlined in this document.

Topographic feature naming policies

Local governments and other authorities are to ensure that all naming submissions conform to the policies outlined in Section 1: General Policies and standards, as well as all the procedures outlined in this section.

3.1 Components of a topographic feature name

All topographic feature name submissions must conform to the policies as outlined in Section 1: General policies and standards.

3.1.1 Name element requirements

A topographic feature name shall usually consist of a single name element (specific) followed by a feature class (generic), for example Nangetty Hills and not Hills Nangetty. However for topographic features, some may include the feature class (generic) before or after the name, for example lake, mount, cape and point. Each of these may either precede or follow the name. Further information regarding their appropriate use can be found in Section 1: Policy 1.3.1 of the Policies and Standards for Geographical Naming in Western Australia

In instances where the name is of Aboriginal origin, the use of a generic term with an Aboriginal name is not mandatory. Further information regarding the appropriate use of Aboriginal names and terms can be found in Section 7: Appropriate use of Aboriginal names and dual naming.

3.1.2 Feature classes (generics)

All topographic names shall include as part of that name a feature class or generic.

The feature class must be selected from the official list of feature classes used within Western Australia as shown in this document as Appendix 3A: Topographic feature classes suitable for use in Western Australia. The correct use of feature classes alleviates any possible confusion as to which feature the name is being applied to.

Exceptions to this only occur with the use of Aboriginal names or words which already include details of the feature class within the name.

3.1.3 Unacceptable names

The official naming parameters as detailed in Section 1: General policies and standards must be applied for all topographic feature naming submissions.

The use of road types as part of a feature name shall not be used, for example Street Brook or Road Hill.

The use of cardinal indicators and suffixes/prefixes which are not topographic feature specific (Mount, Lake, etc.) are not supported. Where possible unique names should be applied and the use of these terms may only be considered by Landgate when the name is derived from a historical reference indicating that the name in this form has been in use for some extended period of time.

The use of numbers in a topographic feature name may only be used as words (eight, eighth) or as numbers, such as 8 (for example 8th, 3rd, 2nd are not allowed), and only if the proposed name is derived from a historical reference indicating that the name in this form has been in use for some extended period of time. In all other cases it is not acceptable for a topographic feature name to include numbers/numerics, either in full alphabetised or numeric format, for example Section 1: Policy 1.3.12

3.1.4 Recommended sources for new or changes to names

The following sources are recommended when seeking a new topographic feature name or amending an existing one:

- names from Aboriginal languages formerly identified with the general area
- descriptive names appropriate to the features
- · names of pioneers who were relevant to the area

- · names of persons who died during war service
- · names associated with historical events connected with the area.

Proposed names with significance to specific groups only (this excludes Aboriginal names) or names with no relevance to a particular area are not acceptable for approval.

3.2 Name duplication

Names proposed for unnamed topographic features shall not be duplicated. Duplicated names are considered to be two or more names which are identical or have similar spelling or pronunciation.

There shall be no topographic feature name duplication within a local government. All topographic feature name submissions must conform to all of the mandatory policies outlined in Section 1: Policy 1.6.

3.2.1 Existing duplicated or similar sounding names

Where established names are duplicated or are similar in sound or spelling (homonymous), and are likely to cause confusion, consultation with the relevant local government and community shall be undertaken to achieve a differentiation between them.

This policy does not preclude the use of duplicated names with a different generic and when Landgate is satisfied that the duplication will not cause confusion. Such features shall be situated within reasonable proximity to the associated source, for example Beedelup Falls is situated on Beedelup Brook within Beedelup National Park.

3.3 Assigning named extents

All topographic feature naming submissions must clearly define the area or extent to which the name shall apply. Any decisions on a naming submission shall specify the limits of the feature to which the name officially applies.

Point features

Point topographic features are those which are too small to represent as lines or polygons on maps and may include pools, peaks, etc. and are associated with a single location in space.

Coordinates for the feature must be included within a naming submission.

Linear features

Linear topographic features are those features which have length and are able to be represented as a line, but do not have an area. Therefore these are represented by a line or set of lines (a string) on a map. They include such feature classes as watercourses, ridges, breakaways, etc.

Coordinates for the start, mid and end point of the feature to be named must be provided. Full extents clearly indicating the start and finish points of the linear feature must be included within a naming submission. The midpoint may not be strictly the mathematical midpoint, but a representative point of the feature near its middle.

Coordinates for linear features should use a high level of precision, commensurate with features' small width, not great length, to ensure that the coordinate locations are centred on, not merely near, the feature.

Area features

Area features are defined as a topographic feature which may be represented by a defined area on a map. They include such feature classes as bays, lakes, mountain ranges etc.

Area features are most commonly captured as 'polygons' as this is the most common way of describing topographical features. Coordinates for the midpoint of the area (polygon) and a set of coordinates for its boundary must be included within a naming submission.

3.4 Naming amendments

Official topographic feature names are expected to be enduring. Landgate discourages any changes to official names without good reason, however each such proposal will be considered on an individual basis, and the merits of each case will be carefully evaluated.

Reasons that may be considered in support of a name change are:

- · changes made to bring official usage into agreement with well-established local usage
- proposals to eliminate naming issues such as derogatory names, duplication or those previously approved on the basis of incorrect information
- proposals previously made at the request of persons or organisations (public or private) for commemorative or other reasons important to the proposer.

Where a change to the name of a topographic feature is proposed, the new name selected shall conform to all the necessary naming policies and standards.

The requirements of emergency service responders for clear, unambiguous topographic feature naming shall also be a consideration.

Proposals normally require the support of local government, but the Minister is the final authority in all such matters.

Submissions for topographic feature name changes deemed to be non-essential or unnecessary shall incur a service charge.

3.5 Topographical feature names crossing or near state boundaries

If a topographic feature is situated near a state boundary, care must be taken to avoid duplication with names used in the other states or territories.

If a topographical feature crosses a state or territory border, the process for the selection of a suitable name shall include consultation with relevant state and applicable local government agencies and may require consultation with the wider community.

3.6 Government managed land

All topographic features situated on land administered by other government agencies and authorities other than local governments, must be named in accordance with the relevant Landgate naming policies.

Commonwealth, state, territory or local government authorities or agencies responsible for the management of land administered by them, shall liaise with Landgate to develop practices and processes for the naming of topographical features within these areas.

Because of the varied nature of topographic features that fall under the jurisdiction of different state government departments and authorities, Landgate prefers to establish individual naming policies and practices for each department or authority as required.

If a unique set of naming policies and practices has not been established for a relevant government department or authority, then the general Landgate policies shall apply.

3.7 Private, residential and commercial developments

The intention of this subsection is to outline the process for naming or renaming topographic features situated within a private, residential or commercial subdivision.

All topographic features situated within private, residential or commercial development areas must be named in accordance with the relevant Landgate naming policies.

The land owner/developer and the local government(s) should work collaboratively to develop compliant names for the topographic features within these areas.

3.7.1 Features on private property

All topographic features which are located on private property but accessed by the local or wider community, or are visited/used for recreational activities, should be submitted for approval.

The irregular and ungoverned naming of topographic features can lead to confusion and interruption to the efficient delivery of emergency service responders. The official approval of such topographic feature names ensures that the details are accessible to the wider community and are included on the majority of relevant organisational and public mapping products.

3.7.2 Compliance

All topographic features within private, residential or commercial subdivision must be named in accordance with Section 1: General policies and standards.

3.8 Topographic features of greater than local significance

A topographic feature is considered to be of greater than local significance when it is:

- located in two or more local government areas
- located in a significant tourist precinct
- proposed to be created as part of a state or federal government project
- a major waterway
- a major undersea or shoreline feature
- a major cultural, natural or recreational landscape feature
- linked to a significant Aboriginal feature, story or landscape.

Name submission process

Landgate accepts applications for new names relating to roads, localities, administrative boundaries and topographic features. Such applications should be directed to the relevant local government for their endorsement and submission to Landgate.

General information on the process for submitting naming applications is shown at Appendix 1A.

In addition, each topographic feature name proposal shall include the following information:

- The location of the topographic feature including coordinates latitude and longitude, decimal degrees or Map Grid of Australia (MGA) coordinates
- The 1:250 000 and 1:50 000 mapsheet names and numbers the feature(s) are situated on
- Evidence that there is no existing Aboriginal name for the feature
- If the name is Aboriginal in origin, evidence of support from relevant Aboriginal Community
- Submission of the completed worksheet which is located in this document as Appendix
 3B to clearly indicate which policies in Sections 1 and 3 the proposal conforms to
- Supporting information as to why Landgate should consider naming or changing the topographic feature name(s) (if relevant, why the current name is considered to be less appropriate than the new proposed name)
- The proposed name(s), the origin/source/historical context, and any supporting evidence that may be appropriate such as maps, photographs, references or sketches
- A current map or plan correctly marked with clearly defined topographic feature extents and name(s)
- Where applicable, evidence of landowner, family or community support
- If the application is for a renaming, evidence of consultation from the immediate and/or wider community is required.

Landgate has provided a checklist at Appendix 3B to assist with submission of topographic feature naming requests. Incomplete applications will not be progressed until all the necessary information has been provided.

Section 4: Localities

Introduction

For the purposes of these policies, a locality is a uniquely and clearly defined administrative geographical area which may also be commonly referred to as a 'suburb' in an urban area. Every locality has officially approved boundaries and are a mandatory component of an address.

Estate names, neighbourhood names, generalised place names will not be considered as official locality names. These names will not be formally approved and have not been allocated officially defined boundaries. Such names are used for marketing purposes and to distinguish smaller areas within an official locality for this purpose only. For this reason, such names cannot be used for addressing purposes.

Using this section of the policy

The naming of localities enables the delivery of essential and emergency service responders to all addressable land parcels within Western Australia. As with all naming processes, the duplication of names within the state (or nationally) often causes confusion and misunderstandings. Therefore, the names and future boundaries of new localities within Western Australia will follow these policies to ensure their uniqueness and their historical link to the state.

This section outlines how localities can be named, renamed or have their boundaries determined or realigned.

Who can officially name localities?

As per the provisions in the *Land Administration Act 1997*, the Minister for Lands (the Minister) has the authority for officially naming and un-naming all locality and other administrative boundaries in Western Australia. Through delegated authority, Landgate acts on the Minister's behalf to undertake the administrative responsibilities, including the development of policies and procedures, required for the formal approval of locality names and boundaries.

Locality naming policies

Local governments and other authorities are to ensure that all naming submissions conform to the policies outlined in Section 1: General policies and standards, as well as all the procedures outlined in this section.

Selection of a locality name must take into consideration the impact the name will have on the wider community. The selection shall recognise that locality names may bear specific provenance to the history, geography or junction of another state or territory. Investigation into this level of association must be included as part of any assessment in determining the assignment of a new locality name.

4.1 Components of a locality name

All locality name submissions must conform to the policies as outlined in Section 1.

4.1.1 Name element requirements

A locality name shall consist of a single name element (specific) and shall not include a second word to form a double-barrelled name.

4.1.2 Unacceptable names

The official naming parameters as detailed in Section 1: General policies and standards must be applied for all locality naming submissions.

There shall be only one official name for a locality; dual or alternative names shall not be assigned.

The use of road types as part of a locality name shall not be used, for example Glendalough Street.

No locality name shall be preceded or followed by a feature class (generic) or a cardinal indicator. The use of such is not considered an appropriate means to create a unique name. For example, East Bullsbrook, Wanneroo Brook, Mount Northam and Swan Valley North are not acceptable. Further information regarding their appropriate use can be found in Section 1: Policy 1.3.1.

The use of numerals in a locality name may cause confusion between the name of the locality and an address number. Therefore it is not acceptable for a locality name to include numbers/numerics, either in full alphabetised or numeric format, for example neither Eight, Eighth, 8 or 8th, see Section 1: Policy 1.3.12

Locality names which are not directly related to the area in which they are to be located will not be accepted.

4.1.3 Recommended sources for new or changes to names

Locality names are expected to be enduring and changes to names will only occur if there is a proven risk to life if the current name is retained.

The following sources are recommended when seeking a new locality name:

- names from Aboriginal languages formerly identified with the general area
- · descriptive names appropriate to the features
- · names of pioneers who were relevant to the area
- · names of persons who died during war service
- names associated with historical events connected with the area
- flora or fauna native to the area.

Proposed names with significance to specific groups only (this excludes Aboriginal names) or names with no relevance to a particular area are not acceptable for approval.

Locality naming proposals will not succeed if:

 the proposal seeks to adopt a developer's estate/promotional name coined to endorse a development

- the proposal seeks to adopt the names used for existing infrastructure, for example schools, shopping precincts, hospitals etc
- the proposed name has no relationship to the area or is a made up name
- the proposed name is duplicated or similar in spelling or sound to an existing locality name within Australia
- petitions presented in support only represent one point-of-view
- the proposal is not supported by local government
- no broad-based community survey has been undertaken
- the proposal does not have strong local community support
- the proposal is to rename all or part of a locality after urban development occurs.

Use of Aboriginal names

In instances where the name is of Aboriginal origin, all submission must conform to the information regarding the appropriate use of names and terms which can be found in Section 7: Use of Aboriginal names and dual naming.

Any locality name derived from an Aboriginal source must be local to the area and shall be endorsed by the recognised local community. Evidence of this endorsement must be included with the naming proposal.

4.1.4 Boundary delineation

The submission for the creation of new or modification of existing locality boundaries shall only be reviewed if the following has been taken into consideration:

- all boundaries shall be clearly defined, contiguous and must not overlap another locality boundary
- boundaries shall align with road centrelines (major highways, divided carriageways and railways), cadastral information or obvious topographical features such as rivers, shorelines, creeks
- locality boundaries for corner blocks shall be the same as those for neighbouring properties accessed from the same road
- if a property is situated on a corner and the block is subdivided with one or more of the new properties accessed from a road generally defined as being addressed to a different locality, the locality boundary shall be changed to incorporate the new subdivided properties
- if a natural feature such as a waterway is to be used as the boundary for a locality, the boundary should be applied to the centreline of such a feature
- a locality shall not be defined as an island within another locality. For instance, all localities should have boundaries that run alongside two or more other localities or one other locality and a state or sea boundary
- a locality boundary should not separate any areas which are considered to be of community interest
- boundaries shall not bisect single lots or land parcels. Exceptions that may be considered by Landgate for endorsement may include large areas such as forest, lakes or national parks.

4.2 Name duplication

Names proposed for new localities shall not be duplicated or sound similar to names used within the state or nationally.

For example Girraween (NT), Girraween (NSW), Girraween (Qld) or Girrawheen (WA) or Mount Alford (Qld) and Mount Alfred (Vic). Duplicated names are considered to be any existing locality or administrative boundary name which is spelt exactly the same or is considered to have a similar spelling or pronunciation.

There is a national requirement that consultation with all other states and territories must be undertaken for all locality name proposals to ensure that the proposed name is not recorded on any reserved names list for future use within those jurisdictions. Landgate will provide assistance with such consultation on request from the local government proposing the name.

All locality name submissions must conform to all of the mandatory policies outlined in Section 1: Policy 1.6.

4.2.1 Existing duplicated or similar sounding names

Whilst these policies are not expected to enact changes to precedents where established locality names are duplicated or are similar in sound or spelling (homonymous), if such names are found to have caused, or are likely to cause a risk to life and confusion in the delivery of essential services, consultation with the relevant local government and the affected community should be undertaken to have a unique and compliant name approved.

If no agreement can be met between the relevant local government and the community in the application of a new unique locality name for an area, and the Minister agrees such a change is in the community's best interests, a formal name change may still be endorsed by the Minister.

4.3 Assigning named extents

All locality naming submissions must clearly define the area to which the name shall apply. Any decisions on a naming submission shall specify the limits of the area to which the name officially applies.

4.3.1 Locality sizes

A locality will be defined for the purposes of assisting delivery of emergency service responders or postal services. Therefore, a locality cannot be so small that it makes it difficult to distinguish from the surrounding area nor can it be so large that it confuses members of the public about where the boundaries are situated. All submissions must be able to demonstrate that proposed boundaries for a locality will make sense to local residents and businesses as well as visitors.

The requirements as to the size and number of available lots required for urban and rural localities are:

- localities within metropolitan and urban areas shall be a minimum size of 100ha, with the minimum number of lots to be 1000. The maximum size shall be 10,000ha. The ideal size for an urban locality is approximately 500ha
- localities with rural areas shall have a minimum size of 1000ha and have no maximum size. The ideal size for a rural locality is approximately 2500ha.

4.4 Naming and boundary amendments

The official locality names are expected to be enduring. Landgate discourages any changes to official names without good reason, however each such proposal will be considered on an individual basis and the merits of each case will be carefully evaluated.

4.4.1 Proposed boundary amendments

The need to amend a locality boundary will arise when there is an impediment to the efficient delivery of services to an area, the inability to assign a correct street address, further land development or as a result of the construction of a new major road.

The implementation of such changes will occur if a significant benefit to the community is identified. This includes:

- the amendment supports the requirements of the WA Police, emergency service responders and Australia Post
- the amendment alleviates difficulties by the community in gaining access to and from the area
- the benefits of the proposal to the community as a whole
- the size of the area and the proposed boundaries
- the amendment facilitates correct street addressing requirements as included in Australian Standards AS/NZS 4819:2011.

Submissions seeking changes for reasons of perceived status or financial benefit shall not be supported.

4.5 Locality names crossing local government and state boundaries

Where a locality boundary extends across two or more local government boundaries, the boundaries of the locality shall be reviewed with the intention of aligning them with the local government area.

A locality boundary shall not extend beyond the Western Australian state border.

4.6 Assignment of postcodes

Australia Post is responsible for the allocation of four digit numeric postcodes. These codes are allocated to geographic areas to facilitate the efficient processing and delivery of mail.

The decision to assign a new postcode or an existing postcode to a locality is based on operational efficiency. Issues that underpin this decision include the configuration of the Australia Post network, transportation connections and delivery arrangements.

Landgate shall consider Australia Post requirements when reviewing all locality boundary proposals.

4.7 Government managed land

All localities situated on land administered by other government agencies and authorities other than local governments, shall be named in accordance with the relevant Landgate naming policies.

Commonwealth, state, territory or local government authorities or agencies which are responsible for the management of land administered by them, shall liaise with Landgate to develop practices and processes for the naming of localities within these areas.

4.8 Private, residential and commercial developments

The intention of this subsection is to outline the acceptable use of official locality names in which private, residential or commercial subdivisions may exist.

Estate, commercial, subdivisional or promotional (vanity) names of a subdivision or development used for the marketing of real estate shall not be accepted as a substitute for an official locality name. Such names undermine the correct use of property street addressing and create potential for confusion to emergency service responders and future residents. They shall not have any official recognition within Western Australia.

Such names shall only be used by developers in marketing documents in the early stages of a development and must be used in conjunction with the official locality name. They cannot be used without the official locality name being used (for example, Ranford Estate, Canning Vale or Brighton Estate, Butler) when advertising houses or land for sale and in general correspondence.

When such names are used, they should conform to general naming policies and standards, such as avoiding duplication and only using a locality name as an estate name when the estate is actually situated within the locality of that name.

Landgate should be informed of all such names so that they can be recorded for information purposes to assist with emergency service response coordination.

The names of existing infrastructure such as shopping precincts, schools and other facilities shall not be considered as suitable names for a locality unless they conform to the general naming policies and standards.

4.8.1 Compliance

The irregular and ungoverned naming of private, residential or commercial development areas within a locality can lead to confusion and interruption to the efficient delivery of essential and emergency service responders. Therefore, developers of such areas are encouraged to select such names in accordance with Section 1: General policies and standards.

4.9 Review of localities

Boundaries of localities in areas that are subject to urban development and residential infill shall be reviewed regularly and amended where appropriate.

Such revisions will determine whether the boundaries continue to adequately define the existing situation of the area. If major developments create a unique area and are readily distinguishable from the surrounding landscape, or a major road infrastructure creates a division, then the creation of a new locality may be deemed necessary by Landgate.

Name and extent submission process

Landgate accepts applications for new names relating to roads, localities, administrative boundaries and topographic features. Such applications should be directed to the relevant local government for their endorsement and submission to Landgate.

General information on the process for submitting naming applications is shown at Appendix 1A.

In addition, each locality name proposal shall include the following information:

- the location of the locality feature including coordinates latitude and longitude, decimal degrees or Map Grid of Australia (MGA) coordinates for the centroid of the locality polygon
- the 1:250 000 and 1:50 000 mapsheet names and numbers the locality is situated on
- if the name is Aboriginal in origin, evidence of support from relevant Aboriginal community
- submission of the completed worksheet which is located at in this document as Appendix 4A to clearly indicate which policies in Sections 1 and 4 the proposal conforms to
- supporting information as to why Landgate should consider naming or amending the locality name or boundary (if relevant, why the current name and/or boundary is considered to be less appropriate than the new proposed name and boundary)
- the proposed name(s), the origin/source/historical context, and any supporting evidence that may be appropriate such as maps, photographs, references or sketches
- a current map or plan correctly marked with clearly defined locality boundary extents and name(s)
- where applicable, evidence of landowner, family or community support
- if the application is for a renaming, evidence of consultation from the wider community is required.

Landgate has provided a checklist at Appendix 4A to assist with submission of locality naming requests. Incomplete applications will not be progressed until all the necessary information has been provided.

Section 5: Local parks and recreational reserves

Introduction

For the purposes of these policies, a local park and recreational reserve is a uniquely and clearly defined administrative geographical extent. It may be freehold or crown land parcels which have been established for public purpose, such as recreational use and/or for the protection of local habitat areas. They may include public gardens, infrastructure such as shelters, ablutions, playground equipment, barbeques or other features such as ponds, lakes, bushland and walking trails.

Using this section of the policy

The naming of local parks and recreational reserves provides instantly recognisable labels to identify these geographic entities. As with all naming processes, the duplication of names within an area often causes confusion and misunderstandings even though such duplications have been common within a local government area, the state or nationally in the past.

This section outlines how local parks and recreational reserves can be named, renamed or have their boundaries and spatial reference points determined or realigned.

Who can officially name local parks and recreational reserves?

As per the provisions in the *Land Administration Act 1997*, the Minister for Lands (the Minister) has the authority for officially naming and un-naming all local parks and recreational reserves in Western Australia. Through delegated authority, Landgate acts on the Minister's behalf to undertake the administrative responsibilities, including the development of policies and procedures, required for the formal approval of local parks and recreational reserve names.

Which local parks and recreational reserves can be named?

All local parks and recreational reserves should be named and formally approved by Landgate. It is in the public interest and important for the ease of identification and dispatch of emergency service responds that local parks and recreational reserves are officially named in accordance to the policies and procedures outlined in this document.

Local parks and recreational reserve naming policies

Local governments and other authorities are to ensure that all naming submissions conform to the policies outlined in Section 1: General policy and standards, as well as all the procedures outlined in this section.

Selection of a local park or recreational reserve name must take into consideration the impact the name will have on the wider community.

5.1 Components of a local park or recreational reserve name

All local park and recreational reserve naming submissions must conform to the policies as outlined in Section 1.

5.1.1 Name element requirements

A local park or recreational reserve name should consist of a single name element (specific) followed by a feature class (generic), for example Queenscliff Park and not Park Queenscliff. Further information regarding their appropriate use can be found in Section 1: Policy 1.3.1.

In instances where the name is of Aboriginal origin, the use of a generic term with an Aboriginal name is not mandatory. Further information regarding the appropriate use of Aboriginal names and terms can be found in Section 7: Appropriate use of Aboriginal names and dual naming.

5.1.2 Acceptable feature classes (generics)

All local park or recreational reserve names shall include as part of that name a feature class (or generic).

It is preferred that all local park or recreational reserves use the feature class PARK as part of the name.

The word RESERVE should only be used as part of a name if the whole of the area to be named is an official reserve as created under the *Land Administration Act 1997* and has been allocated an official reserve number. The name is to be applied to the whole extent of the reserve. It will not be applied to disconnected parcels of land; however the same name may be applied to multiple adjoining reserves.

5.1.3 Unacceptable names

The official naming parameters as detailed in Section 1: Policies and standards must be applied for all local park or recreational reserve naming submissions.

The use of road types as part of a local park or recreational reserve name shall not be used, for example Smith Street Park.

The use of cardinal indicators and suffixes/prefixes which are not locality specific (Mount, Lake, etc) are not supported. For example, Mount Lawley Park will only be accepted if it is to be applied to a large recreational area within the locality of Mount Lawley. Where possible the names of the adjoining roads should be applied.

The use of a unique name may only be considered by Landgate when the name is derived from a historical reference indicating that the name has been in use in the same area for some extended period of time.

The use of numbers in a topographic feature name may only be used as words (eight, eighth) or as numbers, such as 8 (for example 8th, 3rd, 2nd are not allowed), and only if the proposed name is derived from a historical reference indicating that the name in this form has been in use for some extended period of time. In all other cases it is not acceptable for a park or reserve name to include numbers/numerics, either in full alphabetised or numeric format, for example Section 1: Policy 1.3.12

5.1.4 Recommended sources for new names

It is expected that all new local parks or recreational reserves will be named after an adjoining road name.

If, due to duplication, an alternate name is required the following are considered suitable sources for such submissions:

- names from Aboriginal languages formerly identified with the general area
- · names of pioneers who were relevant to the area
- · names of persons who died during war service
- names associated with historical events connected with the immediate area.

Proposed names with significance to specific groups only (this excludes Aboriginal names) or names with no relevance to a particular area are not acceptable for approval.

Local park or recreational reserve naming or renaming proposals will not be approved if:

- the proposal seeks to adopt a developer's estate/promotional name coined to endorse a development
- the proposal seeks to adopt the names used for existing infrastructure, for example schools, shopping precincts, hospitals etc
- the proposed name has no relationship to the area or is a made-up name
- · petitions presented in support only represent one point-of-view
- the proposal is not supported by local government
- no broad-based community survey has been undertaken for a renaming
- · the renaming proposal does not have strong local community support
- the proposal is to rename all or part of a local park or recreational reserve after urban development occurs.

Use of Aboriginal names

In instances where the name is of Aboriginal origin, the submission must conform to the information regarding the appropriate use of Aboriginal names and terms which can be found in Section 7: Appropriate use of Aboriginal names and dual naming.

Any local park or recreational reserve name derived from an Aboriginal source must be local to the area and shall be endorsed by the recognised local community. Evidence of this endorsement must be included with the naming proposal.

5.1.5 Boundary delineation

The submission for the creation of a new, or modification of an existing, local park or recreational reserve shall only be reviewed if the following has been taken into consideration:

- · all boundaries shall be clearly defined
- must not overlap another cadastral parcel boundary
- · must be contiguous
- · boundaries shall align with cadastral information.

5.2 Name duplication

Names proposed for new local parks or recreational reserves shall not be duplicated or sound similar to names used within the state. Duplicated names are considered to be any existing local park or recreational reserve name which is spelt exactly the same or is considered to have a similar spelling or pronunciation.

All local park or recreational reserve name submissions must conform to all of the mandatory policies outlined in Section 1: Policy 1.6.

5.2.1 Existing duplicated or similar sounding names

Whilst these policies are not expected to enact changes to precedents where established local park or recreational reserves names are duplicated, or are similar in sound or spelling (homonymous), if such names are found to have caused, or are likely to cause, a risk to life and confusion in the delivery of essential services, consultation with the relevant local government and the affected community should be undertaken to have a unique and compliant name approved.

If no agreement can be reached between the relevant local government and the community in the application of a new unique local park or recreational reserve name for an area, and the Minister agrees such a change is in the community's best interests, a formal name change may still be endorsed by the Minister.

This policy does not preclude the use of duplicated names with a different generic and when Landgate is satisfied that the duplication will not cause confusion. Such features shall be situated within reasonable proximity to the associated source, for example Beedelup Falls is situated on Beedelup Brook within Beedelup National Park.

Local park or recreational reserve naming submissions requesting names other than the adjacent road name, will not be accepted if the suggested name exists as a road name within 10km of the proposed local park or recreational reserve or within the same local government area.

5.3 Assigning named extents

All local park or recreational reserve naming submissions must clearly define the area or extent to which the name shall apply. The same name shall only be applied to contiguous land parcels and will not be applied to unconnected land parcels.

Any decisions on a naming submission shall specify the limits of the feature to which the name officially applies.

5.3.1 Local park or recreational reserve sizes

There is no minimum or maximum size requirement for a named local park or recreational reserve. However, the names shall not bisect a lot and shall only apply to whole cadastral land parcels. They may be applied to more than one land parcel.

5.3.2 Naming of pavilions and other structures

Components of local parks or recreational reserves, for example pavilions, and other structures etc may be named in honour of living community members who have contributed towards the establishment of the particular feature or towards the community in general.

The formal approval of such components is not required when the local park or recreational reserve has already been named as a whole. However the names shall conform to these naming policies and standards to ensure there is no duplication of names elsewhere within Western Australia. This assists in the provision of early responses from emergency service responders if the need should arise.

Landgate shall be informed of the names of such structures and facilities to ensure that the name, origin and position are recorded and available for inclusion on maps and for the unhindered provision of emergency service responders and essential services.

5.4 Naming amendments

Official local park or recreational reserve names are expected to be enduring. Landgate discourages any changes to official names without good reason, however such proposals will be considered on an individual basis, and the merits of each case will be carefully evaluated.

Reasons that may be considered in support of a name change are:

- changes made to bring official usage into agreement with well-established local usage
- proposals to eliminate naming issues such as derogatory names, duplication or those previously approved on the basis of incorrect information
- proposals previously made at the request of persons or organisations (public or private) for commemorative or other reasons important to the proposer.

Where a change to the name of a local park or recreational reserve is proposed, clear justification outlining sufficient reasons for consideration is required. As names are meant to be enduring, the current name has already been in use within the public domain. The proposed new name selected shall conform to all the necessary naming policies and standards.

The requirements of emergency service responders for clear unambiguous local park or recreational reserve naming shall also be a consideration.

Proposals normally require the support of local government, but the Minister is the final authority in all such matters.

Submissions for local park or recreational reserve name changes deemed to be non-essential or unnecessary shall incur a service charge.

5.5 Local park or recreational reserves near state boundaries

If a local park or recreational reserve is situated near a state boundary, care must be taken to avoid duplication with names used in the other states or territories.

No local park or recreational reserve may cross a state or territory border.

5.6 Government managed land

All local parks or recreational reserves situated on land administered by other government agencies and authorities other than local government must be named in accordance with the relevant Landgate naming policies.

Commonwealth, state, territory or local government authorities or agencies which are responsible for the management of land administered by them, shall liaise with Landgate to develop practices and processes for the naming of local park or recreational reserves within these areas.

5.7 Private, residential and commercial developments

The intention of this subsection is to outline the process for naming or renaming local parks or recreational reserves situated within a private, residential or commercial subdivision.

All local parks or recreational reserves situated within private, residential or commercial development areas must be named in accordance with the relevant Landgate naming policies.

The land owner/developer and the local government should work collaboratively to develop compliant names for local parks or recreational reserves within these areas.

5.7.1 Compliance

All local parks or recreational reserves within private, residential or commercial subdivisions must be named in accordance with Section 1: General policies and standards.

5.8 Local park or recreational reserve of greater than local significance

A local park or recreational reserve is considered to be of greater than local significance when it is:

- located in two or more local government areas
- located in a significant tourist precinct
- proposed to be created as part of a state or federal government project
- a major cultural, natural or recreational landscape feature
- linked to a significant Aboriginal feature, story or landscape.

Name submission process

Landgate accepts applications for new names relating to roads, localities, administrative boundaries and topographic features. Such applications should be directed to the relevant local government for its endorsement and submission to Landgate.

General information on the process for submitting naming applications is shown at Appendix 1A.

In addition, each name proposal for a local park or recreational reserve shall include the following information:

- The location of the local park or recreational reserve including coordinates latitude and longitude, decimal degrees or Map Grid of Australia (MGA) coordinates for the centroid of the park/reserve polygon
- The 1:250 000 and 1:50 000 mapsheet names and numbers the park/reserve is situated
- If the name is Aboriginal in origin, evidence of support from relevant Aboriginal Community

- Submission of the completed worksheet which is located at in this document as Appendix 5A to clearly indicate which policies in Sections 1 and 5 the proposal conforms to
- Supporting information as to why Landgate should consider naming or changing the local park or recreational reserve name(s) (if relevant, why the current name is considered to be less appropriate than the new proposed name)
- The proposed name(s), the origin/source/historical context, and any supporting evidence that may be appropriate such as maps, photographs, references or sketches
- A current map or plan correctly marked with clearly defined local park or recreational reserve extents and name(s)
- Where applicable, evidence of landowner, family or community support
- If the application is for a renaming, evidence of consultation from the immediate and/or wider community is required.

Landgate has provided a checklist at Appendix 5A to assist with submission of naming requests for local parks and recreational reserves. Incomplete applications will not be progressed until all the necessary information has been provided.

Section 6: Administrative boundaries

Introduction

For the purposes of these policies, administrative boundaries are uniquely and clearly defined administrative geographical boundaries. Examples include electoral boundaries, local government boundaries, land divisions, port authorities etc.

Administrative boundaries are legally documented and attributed boundaries used to define the rights, responsibilities and interests on the land. These areas are recognised by governments or other organisations for administrative purposes. Landgate records and administers state and local government administrative boundaries only.

Using this section of the policy

The naming of administrative boundaries provides instantly recognisable labels to identify administrative geographic entities. As with all naming processes, the duplication of names within the state often causes confusion and misunderstandings even though such duplications have been common within a local government area, the state or nationally in the past.

This section outlines how administrative boundaries can be named, renamed or have boundaries determined or realigned.

Who can officially name administrative boundaries?

As per the provisions in the *Land Administration Act 1997*, the Minister for Lands (the Minister) has the authority for officially name and un-name all administrative boundaries in Western Australia which are not legally named under other state legislation. Through delegated authority, Landgate acts on the Minister's behalf to undertake the administrative responsibilities, including the development of policies and procedures, required for the formal approval of administrative boundary names.

Administrative boundary naming policies

Local governments and other government authorities are to ensure that all naming submissions conform to the policies outlined in Section 1, as well as all the procedures outlined in this section.

Selection of administrative boundary names must take into consideration the impact the name will have on the wider community. The selection shall recognise that such names may bear specific provenance to the history, geography or junction of another state or territory. Investigation into this level of association must be included as part of any assessment in determining the assignment of a new administrative boundary name.

6.1 Components of an administrative boundary name

All administrative boundary name submissions must conform to the policies as outlined in Section 1.

6.1.1 Name element requirements

Where possible an administrative boundary name should consist of a single name element (specific) and not include a second word to form a double-barrelled name.

6.1.2 Feature classes (generics)

All administrative boundaries shall include as part of that name a feature class or generic.

The feature class must be selected from the official list of feature classes used within Western Australia as shown in this document as Appendix 6A: Administrative Boundary Feature types suitable for use in Western Australia. The correct use of feature classes alleviates any possible confusion as to which feature the name is being applied to.

Exceptions to this only occur with the use of Aboriginal names or words which already include details of the feature class within the name.

6.1.3 Unacceptable names

The official naming parameters as detailed in Section 1: Policies and standards must be applied for all administrative boundary naming submissions.

There shall be only one official name for an administrative boundary; dual or alternative names shall not be assigned.

The use of road types or feature classes as part of an administrative boundary name shall not be used.

No administrative boundary name shall be preceded or followed by a feature class (generic) or a cardinal indicator. The use of such is not considered an appropriate means to create a unique name. For example, East Bullsbrook Ward, South Wanneroo Water Catchment Area, Swan North Legislative Assembly District are not acceptable. Further information regarding appropriate use can be found in Section 1: Policy 1.3.1.

The use of numerals in an administrative boundary name may cause confusion between the name of the administrative boundary and an address number. Therefore, it is not acceptable for an administrative boundary name to include numbers/numerics, either in full alphabetised or numeric formal, for example. neither Eight, Eighth, 8 or 8th, see Section 1: Policy 1.3.12

Administrative boundary names which are not directly related to the area in which they are to be located will not be accepted.

6.1.4 Recommended sources for new names or changes to names

Administrative boundary names are expected to be enduring and changes to names will only occur if there is a proven risk to life if the current name is retained or if the form and purpose of the boundary has been changed.

The following sources are recommended when seeking a new administrative boundary name:

- names from Aboriginal languages formerly identified with the general area
- descriptive names appropriate to the features
- · names of pioneers who were relevant to the area

- · names of persons who died during war service
- · names associated with historical events connected with the area
- flora or fauna native to the area.

Proposed names with significance to specific groups only (this excludes Aboriginal names) or names with no relevance to a particular area are not acceptable for approval.

Administrative boundary naming proposals will not be approved if:

- the proposal seeks to adopt a commercial or developer's estate/promotional name coined to endorse a development
- the proposal seeks to adopt the names used for existing infrastructure, for example schools, shopping precincts, hospitals etc.
- the proposed name has no relationship to the area or is a made-up name
- the proposed name is duplicated or similar in spelling or sound to an existing administrative boundary name within Australia
- · petitions presented in support only represent one point of view
- no broad-based community survey has been undertaken
- the proposal does not have strong local community support.

Use of Aboriginal names

In instances where the name is of Aboriginal origin, the submission must conform to the information regarding the appropriate use of names and terms which can be found in Section 7: Appropriate use of Aboriginal names and dual naming.

Any administrative boundary name derived from an Aboriginal source must be local to the area and shall be endorsed by the recognised local community. Evidence of this endorsement must be included with the naming proposal.

6.1.5 Boundary delineation

The submission for the creation of new, or modification of existing, administrative boundaries shall only be reviewed if the following has been taken into consideration:

- all boundaries shall be clearly defined, contiguous and must not overlap another administrative boundary of the same function
- boundaries shall align with road centrelines (major highways, divided carriageways and railways), cadastral information or obvious topographical features such as rivers, shorelines, creeks
- if a natural feature such as a waterway is to be used as the boundary for an administrative boundary, the boundary should be applied to the centreline of such a feature
- an administrative boundary shall not be defined as an island within another administrative boundary of the same function
- boundaries shall not bisect single lots or land parcels. Exceptions that may be considered by Landgate for endorsement may include large areas such as forests, lakes or national parks.

6.2 Name duplication

Names proposed for unnamed administrative boundaries shall not be duplicated. Duplicated names are considered to be two or more names which are within close proximity and those which are identical or have similar spelling or pronunciation.

There shall be no administrative boundary name duplication within the state regardless of function. All administrative boundary name submissions must conform to all of the mandatory policies outlined in Section 1: Policy 1.6.

6.2.1 Existing duplicated or similar sounding names

Whilst these policies are not expected to enact changes to precedents where established administrative boundary names are duplicated or are similar in sound or spelling (homonymous), if such names are found to have caused, or are likely to cause, a risk to life and confusion in the delivery of essential services, consultation with the relevant managing jurisdiction (commonwealth or state government agency) and the affected community should be undertaken to have a unique and compliant name approved.

If no agreement can be met between the relevant managing jurisdiction and the community in the application of a new unique administrative boundary name for an area, and the Minister agrees such a change is in the community's best interests, a formal name change may still be endorsed by the Minister.

6.3 Assigning named extents

All administrative boundary naming submissions must clearly define the area to which the name shall apply. Any decisions on a naming submission shall specify the limits of the area to which the name officially applies.

6.3.1 Administrative boundary sizes

There is no minimum or maximum size requirement for a named administrative boundary. However, the names shall not bisect a lot and shall only apply to whole cadastral land parcels. They may be applied to more than one land parcel.

6.4 Naming and boundary amendments

Official administrative boundary names are expected to be enduring. Landgate discourages any changes to official names without good reason, however such proposals will be considered on an individual basis, and the merits of each case will be carefully evaluated.

6.4.1 Proposed boundary amendments

The need to amend an administrative boundary will arise when there is a change to the function of the boundary or needs of the managing jurisdiction.

The implementation of such changes will occur if a significant benefit to the community is identified.

Submissions seeking changes for reasons of perceived status or financial benefit shall not be supported.

6.5 Local government and state boundaries

If an administrative boundary is situated near a state boundary, care must be taken to avoid duplication with names used in the other states or territories.

An administrative boundary shall not extend beyond the Western Australian state border.

An administrative boundary may extend across multiple local government boundaries.

6.6 Government managed land

All administrative boundaries situated across land administered by other government agencies and authorities other than local governments, shall be named in accordance with the relevant Landgate naming policies.

Commonwealth, state, territory or local government authorities or agencies responsible for the management of land administered by them, shall liaise with Landgate to develop practices and processes for the naming of administrative boundaries within these areas.

Because of the varied nature of administrative boundaries that fall under the jurisdiction of different state government departments and authorities, Landgate prefers to establish individual naming policies and practices for each department or authority as required.

If a unique set of naming policies and practices has not been established for a relevant government department or authority, then the general Landgate policies shall apply.

6.7 Private, residential and commercial developments

An administrative boundary shall extend across any private, residential and commercial development as required and as prescribed in relevant legislation.

The names of existing infrastructure such as shopping precincts, schools and other facilities shall not be considered as suitable names for an administrative boundary unless they conform to the general naming policies and standards.

Name and extent submission process

Landgate accepts applications for new names relating to roads, localities, administrative boundaries and topographic features. Such applications should be directed to the relevant local government or government agencies for their endorsement and submission to Landgate.

General information on the process for submitting naming applications is shown at Appendix 1A.

In addition, all administrative boundary naming proposals should include:

- the location of the administrative boundary including coordinates latitude and longitude, decimal degrees or Map Grid of Australia (MGA) coordinates
- the 1:250 000 and 1:50 000 mapsheet names and numbers the administrative boundary is situated on
- · if the name is Aboriginal in origin, evidence of support from relevant Aboriginal

community

- submission of the completed worksheet which is located at in this document as Appendix 6B to clearly indicate which policies in Sections 1 and 6 the proposal conforms to
- supporting information as to why Landgate should consider naming or changing the administrative boundary name(s) (if relevant, why the current name is considered to be less appropriate than the new proposed name)
- the proposed name(s), the origin/source/historical context, and any supporting evidence that may be appropriate such as maps, photographs, references or sketches
- a current map or plan correctly marked with clearly defined administrative boundary extents and name(s)
- if the application is for a renaming, evidence of consultation from the immediate and/or wider community is required.

Landgate has provided a checklist at Appendix 6B to assist with submission of administrative boundary naming requests. Incomplete applications will not be progressed until all the necessary information has been provided.

Section 7: Appropriate use of Aboriginal names and dual naming

Introduction

For the purposes of these policies, Aboriginal names are those words from Aboriginal dialects unique to Western Australia.

Dual naming is a method for naming landmarks in a manner that reflects the Indigenous name and the introduced english name.

Who can officially name topographic features?

As per the provisions in the *Land Administration Act 1997*, the Minister for Lands (the Minister) has the authority for officially approving and un-approving all feature names in Western Australia. Through delegated authority, Landgate acts on the Minister's behalf to undertake the administrative responsibilities, including the development of policies and procedures, required for the formal approval of submissions seeking the use of Aboriginal and dual names.

Which features can be named?

Only natural topographic features (for example islands, mountains, ranges, lakes) may be named using Aboriginal or dual names and formally approved by Landgate. Therefore, any land feature of interest to local governments, public groups, emergency service responders and public service providers should be officially named according to the policies and procedures outlined in this document.

Dual names shall not be applied to cultural features such as localities, administrative boundaries, crown land reserves, open space recreation parks or reserves, constructed features such as roads, highways, bridges or communication towers etc.

Approval of a dual name for an administrative boundary may only be considered if the administrative boundary has been created for the identification of land pertaining to an area with a recognised land claim, where the land is vested for the preservation of Aboriginal culture and or the natural environment, for example Lalang-garram / Camden Sound Marine Park.

Aboriginal and dual naming policies

Local governments and other government authorities are to ensure that all naming submissions conform to the policies outlined in Section 1: General policies and standards, as well as all the procedures outlined in this section.

Selection of any Aboriginal or dual name must take into consideration the impact the name will have on the wider community. The selection shall recognise that such names may bear specific provenance to the history or geography of a specific area or Aboriginal language group. Investigation into this level of association must be included as part of any assessment in determining the assignment of an Aboriginal or dual name.

7.1 Components of an Aboriginal or dual name

Subject to the intended application of an Aboriginal or dual name (for example will the name be applied to a road, locality or feature) submissions must conform to the relevant policies as outlined in Sections 1, 2 and 3.

7.1.1 Orthography for the language

In areas where the Aboriginal language has an existing writing system, any previously unrecorded name will be recorded in the form dictated by that established writing system. Where more than one language group has named a feature, all alternative names will be recorded in the appropriate form.

Subject to approval from the relevant Aboriginal community, the name to be used in the public domain will be the name from the language group within which the feature is physically located.

For new names where no accepted orthography for the language exists, a linguist or anthropologist acceptable to the Aboriginal community concerned with the naming action should establish a practical orthography.

For those names which were previously recorded and for which there is now a more accurate spelling available, decisions as to whether or not the spelling of the name is to be changed will be assessed by Landgate on an individual case basis.

Consideration for such changes will be given to:

- the views of the Aboriginal community involved
- the extent of the alteration required
- the projected effect of the name change on the immediate and wider community
- the best method to alter the name in a culturally sensitive manner.

7.1.2 Name element requirements

Aboriginal names

The use of Aboriginal names is encouraged by Landgate and the collection and compilation of recorded Aboriginal topographic names is supported.

Known recorded Aboriginal names should be made clear where possible with a historical background, identifying origins etc. and more particularly, in their areas of current occupation and traditional association.

Aboriginal place names from one area shall not be applied or transposed to another.

Where the name of a single feature has been published in both Aboriginal and English forms and both forms are in general use, Landgate may retain both forms as an official dual name or decide which of the two may be officially used.

The use of traditional Aboriginal names is encouraged for features, localities and roads, subject to agreement from the relevant Aboriginal communities. The identification of a name (or names) of Aboriginal heritage is encouraged to be undertaken by local governments and relevant Aboriginal groups.

Dual names

In Western Australia, Landgate supports the concurrent and combined acknowledgment of two cultures through a dual name which consists of two distinct name parts, usually one part of non-Aboriginal language origin and the other of Aboriginal Australian language origin.

Dual naming is not considered preferable to one name, and in each case the proposal should be investigated to establish if the Aboriginal name would have enough community support to replace the existing name.

Dual naming submissions will be given consideration when a feature already has a widely accepted name of non-Aboriginal origin and newly available information indicates that an Aboriginal name could also apply.

A dual name must be Indigenous to the local area. It shall only be assigned where there is definite evidence, preferably historic, in the form of written or oral tradition that the feature has two names.

7.1.3 Feature classes (generics)

If a single Aboriginal name is to be applied to an appropriate topographic feature, such should include as part of that name a feature class or generic, for example Mount Yetar Pindooral Clayhole.

Appropriate feature classes must be selected from the official list of feature classes used within Western Australia as shown in Section 3 as Appendix 3A: Topographic feature classes suitable for use in Western Australia. The correct use of feature classes alleviates any possible confusion as to which feature the name is being applied to.

Exceptions to this only occur with the use of Aboriginal names or words which already include details of the feature class within the name, for example Calijie (hill within the Shire of York).

7.1.4 Depiction and order of names

When a name is proposed for a previously unnamed feature and information indicates that an Aboriginal name could also apply, in this instance the non-Aboriginal name shall appear first in the combined name, so long as it best reflects local community usage, for example Weaber Range / Jemarnde-wooningim.

If a non-Aboriginal name has poor support in the general community and the origin and application of an Aboriginal name is well supported, a dual name shall be formed with the Aboriginal name appearing first. In some cases, a single well-supported Aboriginal name could be substituted for the poorly supported non-Aboriginal name, instead of adopting a dual-name.

Once a dual name is approved, signposts, maps and directories relating to the area shall feature both names.

Dual names shall include a visual separator and it must be a solidus ('/') preceded and followed by a space, for example Mount Nameless / Jarndanmunha.

The name as approved and registered shall be shown on and in official maps, documents, publications and signage. Both parts of a dual name shall be shown in the same font type, size, style and colour. Shortened versions are not to be used.

7.1.5 Unacceptable names

Relevant official naming parameters as detailed in Section 1: Policies and standards must be applied for all Aboriginal or dual naming topographic feature submissions.

Aboriginal names or terms from one particular area shall not to be applied to other areas for official naming purposes.

7.2 Name duplication

Aboriginal or dual names proposed for unnamed topographic features shall not be duplicated. Duplicated names are considered to be two or more names which are within close proximity and those which are identical or have similar spelling or pronunciation.

There shall be no Aboriginal or dual names duplication within a local government. All Aboriginal or dual name submissions must conform to all of the mandatory policies outlined in Section 1: Policy 1.6.

7.2.1 Existing duplicated or similar sounding names

Where established names are duplicated or are similar in sound or spelling (homonymous), and are likely to cause confusion, consultation with the relevant local government and community shall be undertaken to achieve a differentiation between them.

This policy does not preclude the use of duplicated names with a different generic and when Landgate is satisfied that the duplication will not cause confusion. Such features shall be situated within reasonable proximity to the associated source, for example Beedelup Falls is situated on Beedelup Brook within Beedelup National Park.

7.3 Assigning named extents

All Aboriginal or dual naming submissions must clearly define the area or extent to which the name shall apply. Any decisions on a naming submission shall specify the limits of the feature to which the name officially applies. Section 3: Policy 3.3 shall apply in all Aboriginal or dual name submissions.

7.4 Naming amendments

Official Aboriginal or dual names are expected to be enduring. Landgate discourages any changes to official names without good reason, however each such proposal will be considered on an individual basis, and the merits of each case will be carefully evaluated.

Reasons that may be considered in support of a name change are:

- · changes made to bring official usage into agreement with well-established local usage
- proposals to eliminate naming issues such as derogatory names, duplication or those previously approved on the basis of incorrect information
- proposals previously made at the request of persons or organisations (public or private) for commemorative or other reasons important to the proposer
- evidence of strong community support for the change.

Where a change to the name of an Aboriginal or dual name is proposed, the new name selected shall conform to all the necessary naming policies and standards.

Proposals normally require the support of local government, but the Minister is the final authority in all such matters.

7.5 Aboriginal and dual names crossing or near state boundaries

If an Aboriginal or dual name is situated near a state boundary, care must be taken to avoid duplication with names used in the other states or territories.

If an Aboriginal or dual name crosses a state or territory border, the process for the selection of a suitable name shall include consultation with relevant Aboriginal communities, state and applicable local government agencies and may require consultation with the wider community.

7.6 Government managed land

All Aboriginal or dual named features situated on land administered by other government agencies and authorities other than local governments must be named in accordance with the relevant Landgate naming policies.

Commonwealth, state, territory or local government authorities or agencies responsible for the management of land administered by them, shall liaise with Landgate to develop practices and processes for the naming of Aboriginal or dual named features within these areas.

Because of the varied nature of Aboriginal or dual name features that fall under the jurisdiction of different state government departments and authorities, Landgate prefers to establish individual naming policies and practices for each department or authority as required.

If a unique set of naming policies and practices has not been established for a relevant government department or authority, then the general Landgate policies shall apply.

7.7 Private, residential and commercial developments

The intention of this subsection is to outline the process for naming or renaming Aboriginal or dual named features situated within a private, residential or commercial subdivision.

All Aboriginal or dual named features situated within private, residential or commercial development areas must be named in accordance with the relevant Landgate naming policies.

The landowner/developer, relevant Aboriginal communities and the local government(s) should work collaboratively to develop compliant names for the Aboriginal or dual named features within these areas.

7.7.1 Features on private property

All Aboriginal or dual named features which are located on private property but accessed by the local or wider community or are visited/used for recreational activities should be submitted for approval.

The irregular and ungoverned naming of features within can lead to confusion and interruption to the efficient delivery of emergency service responders. The official approval of such Aboriginal or dual named feature names ensures that the details are accessible to the wider community and are included on the majority of relevant organisational and public mapping products.

7.7.2 Compliance

All Aboriginal or dual named features within private, residential or commercial subdivision must be named in accordance with Section 1: General policies and standards.

7.8 Aboriginal and dual names of greater than local significance

An Aboriginal or dual named feature is considered to be of greater than local significance when it is:

- · located in two or more local government areas
- located in a significant tourist precinct
- proposed to be created as part of a commonwealth or state government project
- · a major waterway
- · a major undersea or shoreline feature
- a major cultural, natural or recreational landscape feature
- linked to a significant Aboriginal feature, story or landscape.

7.9 Recording the name as 'historical'

In some instances an Aboriginal community may not wish to have a traditional name officially approved for a feature and made available to the general public. In these cases, the community may seek to have the name recorded as 'Historic' or as a 'Sensitive Secured Name' within the state's gazetteer.

Sensitive Secured Names refers to names that were used for the area pre-colonisation. Historic refers to names that were developed post-colonisation. Having a name recorded as a Sensitive Secured or Historic Name means that it will not appear on official maps, but the history and meaning of the name will be recorded for information purposes.

Sensitive Secured Names are not made available to the general public or other government agencies.

Name submission process

The intention of this subsection is to provide information on how make a submission to name and rename topographic features with Aboriginal or dual names within Western Australia. Applications should be directed to the relevant local government for their endorsement and submission to Landgate.

General information on the process for submitting naming applications is shown at Appendix 1A.

In addition, topographic feature naming proposals using Aboriginal or dual names should include:

- the location of the topographic feature including coordinates latitude and longitude, decimal degrees or Map Grid of Australia (MGA) coordinates
- the 1:250 000 and 1:50 000 mapsheet names and numbers the feature(s) are situated on
- · evidence that there is no existing Aboriginal name for the feature
- · evidence of support from relevant Aboriginal community
- submission of the completed worksheet which is located at in this document as Appendix 7B to clearly indicate which policies in sections 1, 3 and 7 the proposal conforms to
- supporting information as to why Landgate should consider naming or changing the topographic feature name(s) (if relevant, why the current name is considered to be less appropriate than the new proposed name)
- the proposed name(s), the origin/source/historical context, and any supporting evidence that may be appropriate such as maps, photographs, references or sketches
- a current map or plan correctly marked with clearly defined topographic feature extents and name(s)
- where applicable, evidence of landowner, family or community support
- if the application is for a renaming, evidence of consultation from the immediate and/or wider community is required.

Landgate has provided a checklist at Appendix 7B to assist with submission of Aboriginal or dual naming requests. Incomplete applications will not be progressed until all the necessary information has been provided.

Aboriginal community consultation

All dual naming proposals require the support of the native title representative body and, where relevant, tribal elders of the area. If the topographic feature covers more than one Aboriginal land council area, for example a river, mountain range etc, approval must be sought from each relevant council. A written proposal should be sent to the local Aboriginal land council with details of the topographic or cultural site for which a dual name is being proposed.

The allowance of ample time for a reply may be required due to the local Aboriginal land council needing an unanticipated meeting to consider the proposal. If there is no response from the local or regional Aboriginal land council within three months, Landgate can submit the proposal to the Department of Aboriginal Affairs for consideration and support for its approval.

Section 8: Role of the Minister for Lands, Landgate and the Geographic Names Committee

Introduction

The purpose of this section of the policy is to clearly explain the roles and responsibilities of the Minister for Lands (the Minister), Landgate and the Geographic Names Committee (GNC).

Using this section of the policy

This section is to provide a clear understanding to government agencies, developers, local government, community interest groups and the general public about the roles and responsibilities of the Minister, Landgate and the GNC in the formal approval of roads, administrative boundaries and topographic features within Western Australia.

The Minister for Lands' role and responsibilities

As part of the Lands portfolio, the Minister, as per the provisions in the *Land Administration Act 1997*, has the authority for officially approving all road, feature and administrative boundary names in Western Australia. The Minister also has the authority to un-name.

Landgate and the delegation of authority

Landgate is a statutory authority which is managed by a board. This Board of Management is accountable to the Minister for the delivery of Landgate related products and services.

Within Landgate, there are a number of roles responsible for designated functions under the *Land Information Authority Regulations*, 2007 and the *Land Administration Act*, 1997, including the Commissioner of Titles, Registrar of Titles, Valuer-General, Surveyor General and the Geographic Names Committee and Secretariat.

Through delegated authority, under the *Land Administration Act, 1997*, Landgate acts on the Minister's behalf to undertake the administrative responsibilities required for the formal approval of naming submissions, including the development of policies and procedures.

GNC executive officer and the secretariat

The GNC is served by an executive officer and a secretariat, both of which are provided by Landgate. The executive officer assists the chairman in the planning and conducting of the GNC meetings and implementation of Committee resolutions. It is also the executive officer's role to represent Western Australia on national consultative committees which meet to focus on issues of common interest to all states and territories and to develop national guidelines for a more unified approach to nomenclature in Australia.

Standard naming operations are managed by the executive officer and the secretariat (the Geographic Names Team) as provided by Landgate. This office is responsible for managing the nomenclature needs of the community, local government, real estate, mapping industries etc., for topographical features, administrative boundaries, localities and roads.

The secretariat is also responsible for the maintenance of the state's gazetteer and nomenclature database which holds essential attribute information.

Secretariats terms of reference

- assign nomenclature to topographical features, localities and roads
- alter, when required, the nomenclature of topographical features, localities and roads
- determine whether the use of a topographical feature, locality or road name shall be discontinued
- adopt national and international rules of orthography, nomenclature and pronunciation with respect to naming topographical features, localities and roads
- investigate and determine the form, spelling, meaning, pronunciation, origin and history of any topographical feature, locality and road names
- investigate and determine the application of nomenclature to topographical features, localities and roads with regard to position, extent or otherwise
- maintain a gazetteer and geographic nomenclature database for Western Australia
- inquire into and make recommendations on any matters relating to the nomenclature of topographical features, localities and roads referred by the Minister.

Geographic Names Committee

GNC History

In 1936 the then Minister for Lands, the Hon M.F. Troy, appointed an advisory committee known as the Nomenclature Advisory Committee. The Committee consisted of Dr J.S. Battye (Chancellor of the University of Western Australia and State Archives Board Chairman) as the Committee Chairman and its appointed members included Mr J.A. Klein, MA (Director of Education), Mr J.P. Camm (Surveyor General), Mr P Hasluck (Western Australian Historical Society) and Mr F.I. Bray (Memorials Committee of the Western Australian Historical Society).

The Committee's name was changed in 1987 to the Geographic Names Committee and it performs a similar role today by providing advice to, and on behalf of, the Minister on geographical naming issues.

Committee membership

Appointments to the GNC are made by the Minister to represent different points of view from local communities, professional institutions and government agencies within Western Australia. It provides a mechanism to make democratic naming decisions for the state government and is comprised of representatives from the following organisations:

- Australia Post
- Community Representatives (2 positions)
- Department of Aboriginal Affairs
- Department of Fire and emergency service responders
- Department of Mines and Petroleum
- · Department of Parks and Wildlife
- Landgate Chairman and executive officer
- · Main Roads Western Australia
- State Records Office of Western Australia
- Urban Development Institute of Australia (WA Division) Inc.
- · Western Australia Police
- Western Australian Local Government Association (2 representatives).

Responsibilities of the GNC

The GNC is responsible for:

- · advice on geographical nomenclature matters
- development of policies to facilitate the approval and processing of nomenclature applications
- development of rules and processes to be followed in selecting, assigning or amending geographic nomenclature
- setting out processes and procedures for the selection or assigning of Aboriginal nomenclature
- specifying criteria for the assessment of cultural heritage or other significance in relation to the naming of places
- establishing consultation requirements for geographic nomenclature actions
- specifying any other matter or item appropriate to geographic nomenclature in Western Australia
- advising to the Minister on the establishment and development of the naming policies and standards
- dissemination of information on the naming policies and standards
- monitoring and review of compliance with the naming policies and standards
- undertaking other functions as required in relation to nomenclature.

At the discretion of the Minister the Committee shall:

- Review naming actions, transactions and issues which impact on any government agency, authority or instrumentality or that may attract significant public, government or other external interest
- Review and approve papers and reports to third/external parties which contain naming issues or exceptions which may prompt media, public or government scrutiny.

GNC recommendations

Not all submissions for a naming approval are required to be presented to the GNC for endorsement. Through the *Land Administration Act 1997, Land Administration Regulations 2007* and the *Instrument of Delegations*, the chairman and the executive officer of the GNC, and other Landgate officers have the authority to approve and un-approve naming submissions. Through Landgate's Geographic Names, advice is provided to the applicant on how the naming proposal shall proceed or why it cannot.

The GNC is presented with naming actions that are considered to be of significance to the wider community, may be controversial in nature, are required in the interests of public safety or those applications seeking special consideration as they do not comply with the necessary policies and standards.

Each matter determined by the GNC is made on the basis of the unique circumstances associated with the particular issue. Such decisions are not to be taken as precedents in subsequent naming deliberations.

Naming submission presented to the GNC

When a naming action has been presented to the GNC, it shall:

- determine whether the naming proposal in its current form conforms to all required naming policies and standards
- seek further supporting evidence, if required, from the applicant, government departments or development bodies, and other interested parties such as affected local land owners, businesses or residents as required

- consult with relevant emergency service response or public service organisations if a question of public safety or confusion might arise
- consider all information for its relevance to the principles, policies and procedures, especially all objections received from members of the public and emergency service responders or other public service organisations.

The GNC will determine the merits of each proposal and/or identify issues arising from the application before making a final decision.

Review of a GNC decision

Apart from requests from the Minister, after making a determination, the GNC will only reconsider an issue if new or additional relevant information is provided by the proponent.

The Minister may be asked to review a GNC decision on a naming matter within Western Australia if the proponent feels aggrieved by the decision of the GNC. A copy of the submission requesting the review is to be sent to Landgate for its information.

Presentation policy for the GNC

Individuals, interest groups or organisations with a direct interest in a topic to be considered by the GNC may request to make a short formal presentation to the Committee. The Committee will determine if they will hear the presentation or not. Submissions for such requests and any supporting documents must be provided to Landgate no less than fourteen calendar days before the scheduled meeting.

Presenters will be allocated a minimum time of fifteen minutes and a maximum of thirty minutes, prior to the scheduled GNC meeting and before the discussion of this matter where a decision is to be made by the GNC. The GNC members will be able to ask questions of the presenters and the executive officer will record any discussions and or questions which will be included as an appendix to the final version of the minutes.

Questions raised must relate to the matters being discussed on the GNC agenda or to a function of the committee. No debate or discussion will be permitted on any question or answer.

The Chairman may accept or reject any question, or determine that any requiring a complex response which may need further research, be answered in writing following the meeting and these will also be included as an appendix to the meetings minutes.

Other naming groups and organisations

Permanent Committee on Place Names (PCPN)

In 1984, to assist with the coordination and communication for the consistent use of place names within Australia and New Zealand, the Committee for Geographical Names in Australasia (CGNA) was formed. In 1993, it became a standing committee within the Intergovernmental Committee on Surveying and Mapping (ICSM) and is now known as the Permanent Committee on Place Names (PCPN).

All of the principle naming authorities in Australia and New Zealand are represented on the PCPN including the Australian National Placenames Survey (ANPS), Great Barrier Reef Marine Park Authority (GBRMPA), Australian Antarctic Division (AAD), Australian Hydrographic Office (AHO) and the Department of Defence.

The PCPN meets annually to discuss issues of common interest to all states and territories and develop guidelines to reflect a national approach to nomenclature.

Its terms of reference include:

- The promotion of a greater community awareness of geographical names
- Development and promotion of national guidelines for geographical names
- Promotion of the use of correct names by map, chart and electronic application procedures
- Support for the maintenance and development of jurisdictional and national gazetteers, PCPN, Scientific committee on Antarctic Research (SCAR), and the Sub-Committee on Undersea Feature Names (SCUFN)
- Support of initiatives for the appropriate use and preservation of geographical names, and for the recognition of their heritage and cultural importance
- Support of the United Nations Group of Experts on Geographical Names (UNGEGN) and its initiatives.

United Nations Group of Experts on Geographical Names (UNGEGN)

International naming uniformity

In 1958, the Economic and Social Council of the United Nations passed a resolution requesting that the Secretary General draft a plan for achieving international uniformity on geographical names at the national and international level. As a result of this resolution, efforts to standardise geographic names for international use became the role of the United Nations Group of Experts on Geographical Names (UNGEGN).

UNGEGN functions through 23 geographical/linguistic divisions and working groups which address issues such as training courses, digital data files and gazetteers, romanisation systems, country names, terminology and toponymic guidelines. Activities include the sponsoring of conferences and sessions of a group of experts in the interests of developing guiding principles for attaining uniformity in the name-processing procedures and in the promotion of national standardisation by all countries.

Pacific South-West Division

Through the PCPN, Australia and New Zealand are represented at UNGEGN in the Pacific South West Division (PSW). Countries participating in this division include Australia, Fiji, Nauru, New Zealand, Papua New Guinea, Samoa, Solomon Islands, Timor-Leste, Tonga and Vanuatu

Section 9 Consulting with the wider community

Introduction

Consultation is a key component in the process of naming and renaming topographic features, administrative boundaries, localities and roads. The following process is recommended when consulting with the immediate and extended community in relation to naming and renaming processes.

This section provides information on the nature and extent of consultation required and when it is appropriate.

Using this section of the policy

For the purposes of this document, there is a distinction between 'immediate community' and 'extended community' for consultation.

Immediate community is considered to be:

- · people who live or work within the area
- · owners of properties or businesses in the area.

Extended community is considered to be:

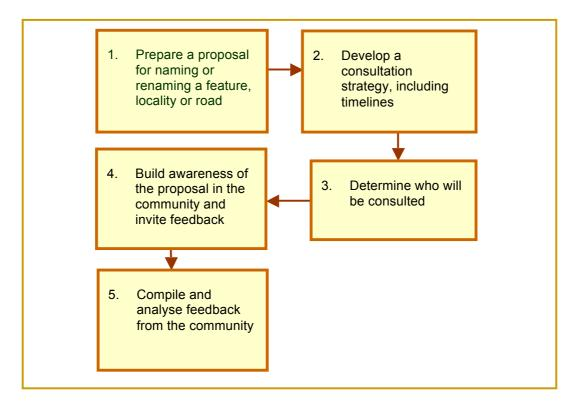
- visitors to the area (shoppers, tourists, recreational or dining visitors etc)
- organisations that have an interest in the area (Aboriginal associations, local historical societies and eminent individual historians, service clubs such as Lions Clubs and Rotary Clubs, Country Women's Associations, farmers groups, State Emergency Service, brigades, school parents associations, Probus clubs, senior citizens centres, ethnic associations, etc)
- government or non-government organisations that service the area.

The area' is different depending on the circumstances of the proposal. In general, it is considered to include (but is not be limited to):

- features (other than waterways): the sites themselves and the localities within which they fall
- localities: properties within the current and proposed locality's boundary and a generous buffer zone of properties adjoining or within 200 metres of the boundary
- · roads: properties accessed from the road or major roads of state significance.

The consultation process

The consultation process involves five steps, which are illustrated in the diagram below and described in detail to follow.



Local government is expected to cover costs associated with public consultation.

Step 1: Prepare a naming proposal

The naming proposal must be prepared according to the relevant sections of the Policies and Standards for Geographical Naming in Western Australia 2017.

If the proposed name is a traditional Aboriginal name or derived from an Aboriginal Australian language relevant to Western Australia, local governments must consult with the relevant Aboriginal groups prior to submitting the naming proposal. Further details on consultation with the Aboriginal community are provided later in this document under Consulting with Aboriginal Groups.

This portion of the document provides information on consultation with the wider community following endorsement of the proposal by the Aboriginal community.

The information below should be used as a guide to assist with consultation.

Step 2: Develop a consultation strategy

A strategy for consulting with the wider community should detail who will be consulted, how they will be consulted and how feedback will be compiled and analysed. Information on each of these topics is provided below.

In addition to this information the strategy documentation should outline a timeline for the consultation process, allocate staff and resources to different tasks and define the background purpose and intended goals to be achieved through consultation.

Preparing this information in advance means that it can be referred to in different information campaigns throughout the consultation process.

Step 3: Determine who should be consulted

Consultation should be held with the communities that will be affected by the proposed naming/renaming or boundary adjustment of any feature, locality or road. The following guide may be used to identify which members of the community to consult.

Proposal	Who to consult	Type of consultation
New feature	Immediate and extended community	 Notices Surveys Public meetings (only if this is a potentially contentious issue)
New locality	Immediate and extended community	 Letters to affected residents, ratepayers or businesses; and to residents, ratepayers and businesses in properties adjacent to the proposed new boundaries Notices Surveys Public meetings (only if this is a potentially contentious issue)
New road	Immediate and extended community	Notices (only if this is a potentially contentious issue)
Renamed feature	Immediate and extended community	 Notices Surveys Public meetings (only if this is a potentially contentious issue)
Renamed locality	Immediate community	 Letters to affected residents, ratepayers or businesses Notices Surveys Public meetings (only if this is a potentially contentious issue)
Renamed road	Immediate community	 Letters to affected residents, ratepayers or businesses Notices Surveys Public meetings (only if this is a potentially contentious issue)
Boundary change of a feature	Immediate and extended community	 Notices Surveys Public meetings (only if this is a potentially contentious issue)
Boundary change of a locality	Immediate community	 Letters to affected residents, ratepayers or businesses; and residents, ratepayers and businesses in properties adjacent to the proposed new boundaries Notices (if it is a large-scale proposal or potentially contentious issue) Surveys Public meetings (only if this is a potentially contentious issue)
Boundary change of a road	Immediate community	 Letters to affected residents, ratepayers or businesses Notices (if it is a large-scale proposal or potentially contentious issue) Surveys Public meetings (only if this is a potentially contentious issue)

Step 4: Build awareness of the proposal and invite feedback

The following methods can be used to build awareness of the proposal and invite feedback. Each method has its own strengths and prior to selecting one or more of the methods, naming authorities should give consideration to the proposal's aims and the required outcomes of community consultation.

Notices

This includes newspaper (including local and Aboriginal newspapers), radio and television. If an advertisement is to be placed and the local government is seeking to reduce costs, it is possible to place an advertisement or notice listing the basic details and referring readers to a website, phone number or council office for further details.

Advertisements in local newspapers alone are generally insufficient to draw people's attention to a proposal.

In addition to advertisements, notices can be placed in public places, for example:

- · at the site to be named or renamed
- · local council offices
- libraries
- · technical colleges and universities
- community centres and learning exchanges
- shops with community noticeboards such as bookshops, supermarkets, organic food stores
- · tourist information centres.

These notices should include the following:

- the proposed (new) name/boundary and why it has been nominated
- where the feature, locality or road is located
- information on how to provide feedback, such as a public meeting (give date, time and venue), phone number, mailing address, email details and the website's URL.

Alternatively, if there is no proposed name, notices should include the following:

- guidelines for nominating a name or names
- details of how the community can have input into endorsing or selecting a name (for example through a vote)
- information about how to provide feedback, such as at a public meeting (give date, time and venue), phone number, mailing address, email details and/or the website's URL.

Letters

Letters to members of the immediate or extended community should be clear and precise.

As a minimum they must refer to the principles and procedures of the relevant sections of the Policies and Standards for Geographical Naming in Western Australia 2017 and include the following information:

- the location and extent of the feature, locality or road proposed to be named or renamed (with a map and written description)
- the reason for choosing the proposed name
- the closing date for public feedback, which must be 30 days from the date of the letter and/or public advertisement (whichever is later)

an indication that, if the name or boundary change affects addresses, Australia Post may continue to record and recognise the old address for a period of six to 12 months to ensure a smooth transition from the old address to the new; however, it should also be stated that Australia Post might not guarantee the delivery of incorrectly addressed mail and customers should also be advised to use their official address.

NOTE: If property addresses are potentially affected by the proposal, the letter must include a survey seeking a response from the residents, rate payers and/or businesses in question. Refer to information below for further details about what should be included in the survey.

Surveys

Surveys should be used to gain an indication of community support or rejection of a naming/renaming or boundary change proposal. They must be used with the immediate community if they will be affected by an address change arising from the successful outcome of a proposal.

Surveys must refer to the Policies and Standards for Geographical Naming in Western Australia 2017 and include the following details:

- a statement outlining the background of the proposal
- information that the non-return of surveys will be treated as tacit consent for the proposal
- inclusion of two questions:
 - Do you approve the proposal to name/rename/adjust the boundaries of _____?
 - Do you support the proposed name _____ or boundary location (as shown on map)?
- space for respondents to include their name, address and contact details.

If a local government is seeking to gain support from the extended community for a proposal, it should avoid using surveys and do it by publishing notices inviting written submissions. The local government could also consider establishing an online campaign site and facility for registering support, objections or comments (refer to the 'Internet' section below for further details).

Internet

Internet sites can be valuable for collating all relevant information in one area for the benefit of immediate and wider communities. A website can be developed within the local government's existing website or as an additional site with its own domain name.

Websites are very useful for allowing members of the extended community to lodge expressions of support or objection to a naming/renaming or boundary change proposal. They are also a very practical facility for accommodating a naming competition.

When a website is used as a platform upon which to hold a naming competition, clear information must be provided about the requirement for names to conform to the principles of the Policies and Standards for Geographical Naming in Western Australia 2017.

As a minimum, websites promoting a naming/renaming or boundary change proposal or competition should include the following information:

- background to the proposal
- · maps indicating the location and extent of the feature, locality or road
- · the closing date for submissions
- information about how expressions of support or objection can be lodged
- · details on how naming proposals can be lodged, if relevant

• reference and links to the online Policies and Standards for Geographical Naming in Western Australia 2017.

Public meetings

If it is considered necessary, a public meeting could be held. The need for this depends on how important the feature, locality or road is to the community and how controversial the naming/renaming/boundary changing may be.

If a public meeting is held then it should be organised and chaired by the local government. Consideration must be given to the location and timing of any public meetings so that those in full-time work can attend.

The venue should be one that is acceptable to all sections of the community and held at an appropriate time in the evening (for example. 7.30pm).

If one or more public meetings are held, a reasonable amount of time between the last meeting date and the closing date for feedback submissions should be provided. This will give people time to think about the issue, talk it over with their families, colleagues and friends, and give feedback to the local government by letter, email or through the website.

Comments made at the meeting should be noted by a nominated recorder and passed onto the local government for analysis and consideration.

If the awareness campaign results in some sections of the community being opposed to the proposed name, a group may form to present a case against the name. If this occurs, care must be taken to take notice of concerns and determine to what extent the group is representative of the wider community.

It may be that the group represents particular business interests that may not align with broader community values. The only time a group may be seen as representative of the whole community is when the community elects representatives to act on its behalf, specifically on the subject of a naming or renaming proposal.

Existing groups that have been formed for other purposes (for example charity and support or special interest groups), and generally represent a small proportion of the community, cannot be seen to have a mandate to speak on behalf of the wider community. However, if groups have discussed the issue at a general meeting with a vote taken to tender a submission, this may be submitted to the consultation group for consideration.

If there is opposition a new proposal may be put forward. In this instance, the local government will need to recommence the naming proposal process.

Step 5: Analyse feedback from the community

To assist in analysing the feedback, a spreadsheet should be developed to collate and organise the information.

The spreadsheet should include:

- the source of the feedback (whether it is an individual or a community organisation, protest group, business or government department or authority)
- positive or negative responses to questions posed on the surveys
- if a respondent provided alternative suggestions.

If there was no specific name proposed by the local government, the consultation process may have generated a detailed list of possible names. Naming authorities should collate this information and check that the names conform to the principles of the guidelines. The names that conform should be shortlisted and then formed into a proposal as per the procedures outlined in the guidelines. This will require further community consultation to determine support for the final name for the proposal.

Confirming responses from written submissions

If a local government is determining community support for a proposal, the statistics related to letters of support and objection are important to consider. The number of letters received should be categorised by their expressions of support or objection, and this information should then be represented as a percentage of the total amount of submissions received.

This information should then be further analysed. In particular, the statements of objection should be categorised as to whether they have raised issues regarding the proposal not conforming to the principles and/or procedures of the guidelines, or are related to other topics.

Statements of objection that do not refer directly to ways in which the proposal does not conform to the guidelines must be discarded and cannot be included in the data analysis of community support.

Objections must be addressed when they raise an issue of the proposal not complying with the principles and procedures outlined in the guidelines. If it can be shown that the proposal does not conform to the requirements of the guidelines the local government must alter or abandon the proposal.

If the proposal is then altered to ensure compliance with the guidelines, the local government must re-consult with the community to ascertain support or opposition to the revised proposal.

When community support for a proposal is minimal, but the proposal has been put forward based on public safety and/or emergency service responder concerns, the local government should attempt to refine and/or change the proposal so that it meets community expectations.

If the local government believes that community support will not be forthcoming and non-approval of the proposal will maintain the risk to public safety, it should seek advice from Landgate, who can refer the matter to a Geographic Names Committee meeting for advice or support.

Confirming responses from survey material

When a survey is sent to the immediate community, consent is considered to be achieved when the number of respondents expressing consent, added to the number of non-respondents (indicating tacit consent) is greater than 50 per cent of the total surveyed population.

For example:

Population in immediate community 100
Respondents who objected 30
Respondents who expressed consent 30
Non-responses (tacit consent) 40
Total community that consents 70%

This proposal **can** be considered to have community consent.

Population in immediate community 100
Respondents who objected 55
Respondents who expressed consent 40
Non-responses (tacit consent) 5
Total community that consents 45%

This proposal **cannot** be considered to have community consent.

When community support for a proposal is minimal, but the proposal has been put forward based on public safety and/or emergency service responder concerns, the local government should attempt to refine and/or change the proposal so that it meets community expectations.

If the local government believes that community support will not be forthcoming and non-approval of the proposal will maintain the risk to public safety, it should seek advice from Landgate, which can refer the matter to a Geographic Names Committee.

Consulting with Aboriginal groups

Groups who should be consulted include the following:

Traditional owner groups:

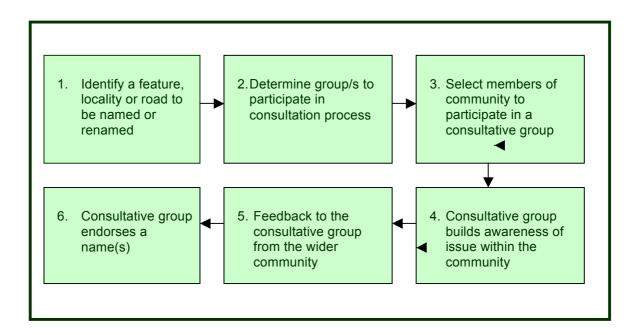
- Registered Native Title Holder
- · Aboriginal Land Use Agreement Holder
- Registered Native Title Claimants
- Kimberley Land Council
- Yamatji Marlpa Aboriginal Corporation
- · Central Desert Native Title Services
- Goldfields Land and Sea Council Aboriginal Corporation
- · South West Aboriginal Land and Sea Council.

Broader Aboriginal groups:

- local Aboriginal networks
- traditional language reference groups.

The consultation process

The consultation process involves six steps, which are illustrated in the diagram below and described in detail to follow.



Determining the Aboriginal group(s) for consultation

It is the responsibility of the local government to determine which Aboriginal group(s) should be contacted for consultation.

Local governments should refer to the available traditional owner information for the area in which the feature, locality or road is located and determine which traditional owner group(s) should be consulted.

When the local government identifies more than one group that must be consulted it should establish a consultative group with which to liaise and determine an appropriate name(s) for the proposal.

Selecting a consultative group

Because the area or feature to be named or renamed could embrace more than one Aboriginal group, for example a mountain range that includes more than one nation or clan, a special consultative group may need to be formed from members of two or more Aboriginal groups.

To establish the consultative group, the local government should contact all relevant traditional owners and/or broader Aboriginal groups by phone or letter, and outline the following information:

- background to the naming proposal
- location of the feature, locality or road to be named or renamed
- details of which Aboriginal groups have been identified as having heritage associated with the area
- information on the desirability of forming a c
- · consultative group, formed by members of relevant Aboriginal groups
- details on how Aboriginal groups can nominate a member for the consultative group and what their responsibilities will be
- a proposed timeline for the naming program, and a 'reply-by' date
- a contact officer within the council and contact details for the Office of Geographic Names.

The Aboriginal groups will decide who should be appointed to the consultative group, and guidance on appointments should be provided by the local government. In order to recognise the need for the local government to gain confirmation of the representative status of a nominee, if it is convenient, letters or emails supporting the membership should be provided from the representative groups, chief executive officer or board chairperson.

Traditional owners or members of a broader Aboriginal group selected to be members of the consultative group must have consent from their community to make decisions on naming or renaming geographic features, localities or roads. Each member of the consultative group should have equal voting rights and be appointed to assist the local government with identifying an appropriate name(s) for the naming proposal.

There is no intention to impose criteria demanding gender equity on the membership of the consultative group; however, it is important when communicating with the broader Aboriginal community that care is taken to ensure that both women and men are involved during all stages of the decision-making process.

Building awareness within the Aboriginal community

For the consultative group to legitimately represent the wider Aboriginal community, it is important that members represent traditional owners and/or broader Aboriginal groups and take responsibility for building awareness within their community of the proposed naming or renaming. Community awareness could be built in the following ways:

Media

Build awareness through Aboriginal radio stations and Aboriginal programs in the mainstream media. Radio stations can include (but are not limited to):

100.5 FM, Geraldton 100.9fm Noongar Radio 6AR 100.9 FM Dianella. Perth 6CCR Perth 6DBY Larrkardi 97.9FM 6FX 101.3 MHz, Wankgi 6PRK 98.1 FM, Halls Creek 6WR Waringarri Radio Beagle Bay Bidyadanga (Lagrange) Djarindjin/Lombadina Goolarri 99.7 FM Jigalong Kalumburu Looma Mulba 6HCR 101.3FM One Arm Point Oomburgurri Pilbara and Kimberley (PAKAM) Warmun (Turkey Creek) Yandeeyarra (Mugarinya) Yivili Yungngora (Noonkanbah)

Aboriginal newspapers and newsletters that reach the affected community might include the National Indigenous Times. Whatever media method is used, it is important that information is included on how the broader community might provide feedback to appointed members of the consultative group.

Notices

Notices can be placed in public places, for example at the following locations:

- the site to be named or renamed
- Aboriginal co-operatives or organisations
- · Native title group offices
- · local council offices
- libraries
- · colleges and universities
- · community centres and learning exchanges
- shops with community notice boards such as bookshops, supermarkets and organic food stores.

Meetings

Members of the consultative group should hold meetings with the communities they represent (or raise the naming proposal during normal meetings of the communities), and ensure that both women and men are invited and encouraged to provide input or feedback into the process.

Letters

Letters can be sent to community organisations such as Aboriginal associations, service clubs such as Lions Clubs and Rotary Clubs, Country Women's Associations, farmers groups, school parents associations.

This does not mean that clubs or organisations are legitimate representatives in the process. It is simply a means of bringing about awareness of the issue.

If the location or feature to be named or renamed is outside the town's limits, letters can also be sent to businesses that operate in that area (for example tour group operators).

Awareness building, whether it is through the public media or notices, should provide information on how the reader or listener may become involved in the consultation process.

Ideally this means advertising a public meeting that people can attend to get an overview of the issue, an outline of the process, and information about how they can become involved.

Feedback from the Aboriginal community

The broader Aboriginal community may provide feedback to the consultative group using the following methods:

- Meet with appointed members of the consultative group. It is the responsibility of the consultative group members to bring feedback to the consultative group
- Provide an opportunity for people to express their opinion by letter, phone call, email or
 possibly through an internet site, especially if public media such as radio or newspaper
 is used.

The consultative group may wish to hold a public meeting to allow the broader community to attend and express their views but this is not mandatory.

Endorsement of name(s)

The consultative group should establish a process for identifying an appropriate name(s) for the proposal and determine a method for achieving group consensus on a final name(s) to be endorsed and provided to the local government.

The process should include a final meeting of the consultative group, which will examine the feedback from (a) appointed members of the group that report feedback from their own communities, (b) other Aboriginal people who have written, phoned, etc.

If there is consensus at this point then the consultative group can endorse the name(s) and provide written or verbal advice of its decision to the local government.

If consensus is not reached on the name, the consultative group must contact the local government and/or Landgate's Geographic Names Team to discuss whether or not further support is required to reach a decision.

Once a final decision has been made, the local government and consultative group should work collaboratively to promote the naming proposal to the wider community. Information on how this may be achieved is outlined in the following section.

Building awareness of the proposal

Once a name(s) has been selected and approved by the relevant Aboriginal groups, and endorsed by the consultative group, it can be important to also involve the wider community in the decision-making process. This should be the responsibility of both the local government and the consultative group.

The local community should be made aware of the proposed name being considered and provided with the opportunity to give feedback. Any publicity should seek to build awareness and understanding of Aboriginal cultural heritage so that the proposed name can be seen in that context.

Methods outlined above for building awareness should be employed to raise awareness in the general community including public media, notices, letters and meetings. An appropriate timeline for feedback should be established. When the feedback period ends, an analysis sheet should be prepared summarising the responses according to category of response and where the response came from: an organisation, individual or business. This sheet, together with the letters, phone log, emails, etc. should be passed onto the consultative group.

Appendix 1A: Naming submission process

Landgate accepts applications for new names relating to roads, localities, administrative boundaries and topographic features. Such applications should be directed to the relevant local government for their endorsement prior to submissions being made to Landgate.

If a proposal is to change the name of a feature located across multiple local government areas, the respective local governments need to coordinate the proposal's submission prior to it being lodged with Landgate.

1. Who may submit a naming application?

1.1. General public

Members of the general public and community interest groups may submit a proposal to the relevant local government to name or change the name of a road, topographic feature, locality or administrative boundary. Such submissions may only be made if the naming or renaming proposal can be demonstrated to be in the best interests of the community.

The proposal must then be endorsed by the relevant local government who is responsible for the area in/across which the road etc. is located.

Upon receiving a naming proposal from the general public or community interest group, the local government should initiate the naming process and make a formal submission to Landgate.

1.2. Emergency response or other public service providers

Organisations that deal with the provision of emergency or other essential services (such as power, water, postal or telecommunications) may submit a proposal to name, or change the name of, a feature to the relevant local government responsible for the area in/across which the feature is situated. Such submissions may only be made if the naming or renaming proposal can be demonstrated to be in the best interests of the community.

Upon receiving a naming proposal from the emergency or other essential service provider, the local government should initiate the naming process and make a formal submission to Landgate.

If a request is made in the interests of public safety, the local government must respond within 30 days and action the request within one council meeting of that initial response. Often, an emergency service response or other public service provider will not provide a suggestion for the proposed new name. In these instances, the local government must provide a suitable name.

1.3. Local government

Local governments may submit an application to name or rename a feature. Renaming of existing features will only be considered if the local government is able to demonstrate that the proposal is being made in the best interests of the community for reasons of safety.

It is possible for local governments to hold naming competitions. In these instances the local government should contact Landgate and the processes described in Section 9: A Guide to consultation should be adopted for use.

If the local government is seeking to develop a naming or renaming proposal that uses an Aboriginal name(s), contact should be made with relevant Aboriginal communities to seek their input at the outset of the proposal process.

Once a name has been chosen, local governments should initiate the formal submission process.

2. General process steps

The following steps briefly outline local government requirements for preparing a naming submission:

Step 1 Check information

Local Governments are to ensure that all the necessary information has been provided by the party proposing the name. If insufficient, request additional information within a specified timeframe.

Step 2 Apply the policies

Upon selection of a new name, local governments must ensure the proposal conforms to all of the policies outlined in the relevant sections of this policy.

If the proposal does not comply with the relevant policies, or the local government determines that the proposal is frivolous in nature, the local government should seek more suitable names from the party proposing the name

Step 3 Consult with Aboriginal communities

If the proposed new name is derived from an Aboriginal language, from the outset the local government, or the party proposing the name, should consult with and obtain the input and approval of the relevant local Aboriginal community(s).

Details on the consultation process are provided in Section 9: A Guide to Consultation

Step 4 Consult with emergency service response and other stakeholders

When local governments have ensured that the proposal adheres to the relevant naming policies, there should be no further need for consultation with emergency service response and other service providers. This is due to these policies having been endorsed by Landgate and the relevant agencies.

In instances of local governments not being certain whether the naming or renaming proposal conforms to the policies (for instance, in cases of possible duplication or confusion) they should consult with Landgate, and seek feedback from emergency service response and public service providers. Such consultation and feedback processes should be undertaken prior to any public consultation to ensure that unsuitable proposals are not unnecessarily provided to the public for their feedback.

Step 5 Consult with the public

The immediate community, including residents, ratepayers and businesses, must be consulted on any naming or renaming proposals that will affect their address.

Consultation with the immediate and/or extended community should only occur once Local Government is certain that the proposed name conforms to the relevant naming policies. If councils are uncertain of this, they should contact Landgate for further advice.

Step 6 Council consideration

Once the above steps have been undertaken a report must be prepared on the proposal.

The local government's decision to accept or reject a proposal needs to be formally recorded. This also applies when the decision has been made under delegated authority.

Step 7 Lodgement of submission to Landgate

If the local government endorses the proposal, a formal request seeking approval of the submission should be made to Landgate, via an online submission.

All naming proposals should include:

- applicant LGA Contact details
- developer/Agent/Proposer details
- the location of the development site in which the proposed road or feature will be situated
- supporting information as to why Landgate should consider naming or changing the name(s)
- the proposed name(s) and the origin/source/historical context
- a final road design plan (where applicable) correctly marked with road extents and names
- where applicable, evidence of landowner, family or community support
- if the name is Aboriginal in origin, evidence of support from relevant Aboriginal Community
- if the application is for a renaming, evidence of consultation from the affected residents is required.

2.1. Landgate's consideration of submissions

Upon receiving a submission to name or rename a road, Landgate will notify the requestor acknowledging it has received the submission. This notification will confirm that all the necessary information has been included or notify the requestor that further information is required before the approval process can continue.

If the submission is not from a local government, and supporting documentation has not been received confirming that the relevant local government has supported the request, the requestor will be notified that the approval process will not continue.

When considering the proposal, Landgate will check that the proposed naming or renaming conforms to all the relevant naming policies.

If Landgate finds that the submission is non-compliant, the relevant local government and original requestor (if required) will be issued with either a request for further information, or advice that the submission needs to be modified to confirm its compliance.

If Landgate deems that the submission is compliant, the formal approval process will be undertaken.

Once a name has been formally approved, the new or amended name is entered into the State's Gazetteer and information regarding the name's origin, location, derivation, historical name/s (if available), the local government(s) and locality in which the name is located and the official approval date is also recorded. Landgate's other corporate databases will then be able to reflect the necessary additions, amendments or a deletions, thus ensuring this information is made available to Landgate stakeholders and the wider community.

2.2. Notification of approvals

Once the approval process has been finalised, Landgate will notify the relevant local government(s) and the original requestor (if required) and provide a copy of the official naming approval for their records. The relevant local government(s) is required to notify any relevant stakeholders or service providers of the naming approval.

Appendix 2A:

Road types suitable for use in Australia

The following table is an extract from Australian Standard AS/NZS 4819:2011 Appendix A 'Road Types – Australia'. Road types used in Western Australia shall be chosen from this list for open ended roads, cul-de-sacs or pedestrian only roads.

Road Type	Abbreviation	Description	Open ended	Cul-de-sac	Pedestrian only
Alley	Ally	Usually narrow roadway in cities or towns, often through city block or squares.	✓	√	
Approach	Арр	Roadway leading to an area of community interest (e.g. public open space, commercial area, beach etc.)	√		
Arcade	Arc	Passage having an arched roof, or any covered passageway, especially one with shops along the sides.	√		√
Avenue	Av	Broad roadway, usually planted on each side with trees.	✓		
Boardwalk	Bwlk	Promenade or path, especially of wooden planks, for pedestrians and sometimes vehicles, along or overlooking a beach or waterfront.			√
Boulevard	Bvd	Wide roadway, well paved, usually ornamented with trees and grass plots.	√		
Break	Brk	Vehicular access on a formed or unformed surface, which was originally prepared as a firebreak.	√		
Bypass	Вура	Alternative roadway constructed to enable through traffic to avoid congested areas or other obstructions to movement.	✓		
Chase	Ch	Roadway leading down to a valley	✓	✓	
Circuit	Cct	Roadway enclosing an area.	✓		
Close	CI	Short, enclosed roadway.		✓	
Concourse	Con	Roadway that runs around a central area (e.g. public open space or commercial area).	✓		
Court	Ct	Short, enclosed roadway.		✓	
Crescent	Cr	Crescent-shaped thoroughfare, especially where both ends join the same thoroughfare.	✓		
Crest	Crst	Roadway running along the top or summit of a hill.	√	√	
Drive	Dr	Wide thoroughfare allowing a steady flow of traffic without many cross-streets.	√		
Entrance	Ent	Roadway connecting other roads.	✓		
Esplanade	Esp	Level roadway, often along the seaside, lake or a river.	√		

Firetrail	Ftrl	Vehicular access on a formed or unformed surface, which was originally prepared as a firebreak.	✓		
Freeway	Fwy	Express, multi-lane highway, with limited or controlled access.	✓		
Glade	Glde	Roadway usually in a valley of trees.	✓	✓	
Grange	Gra	Roadway leading to a country estate, or focal point, public open space, shopping area etc.	√		
Grove	Gr	Roadway that features a group of trees standing together.	√	√	
Highway	Hwy	Main road or thoroughfare, a main route.	✓		
Lane	Lane	Narrow way between walls, buildings or a narrow country or city roadway.	√	✓	
Loop	Loop	Roadway that diverges from and re-joins the main thoroughfare.	√		
Mall	Mall	Sheltered walk, promenade or shopping precinct.			√
Mews	Mews	Roadway in a group of houses.		✓	
Parade	Pde	Public promenade or roadway that has good pedestrian facilities along the side.	√		
Parkway	Pwy	Roadway through parklands or an open grassland area.	√		
Passage	Psge	Narrow street for pedestrians.			✓
Path	Path	Roadway used only for pedestrian traffic.			✓
Place	Pl	Short, sometimes narrow, enclosed roadway.		✓	
Plaza	Plza	Roadway enclosing the four sides of an area forming a market place or open space.		✓	
Promenade	Prom	Roadway like an avenue with plenty of facilities for the public to take a leisurely walk, a public place for walking.	✓		
Quays	Qys	Roadway leading to a landing place alongside or projecting into water.	✓		
Ramp	Ramp	Access road to and from highways and freeways.	✓		
Retreat	Rtt	Roadway forming a place of seclusion.		✓	
Ridge	Rdge	Roadway along the top of a hill.	✓		
Rise	Rise	Roadway going to a higher place or position.	√	✓	
Road	Rd	Open way or public passage primarily for vehicles.	√		
Square	Sq	Roadway bounding the four sides of an area to be used as an open space or a	✓	✓	

		group of buildings.			
Steps	Stps	Route consisting mainly of steps.			√
Street	St	Public roadway in a town, city or urban area, especially a paved thoroughfare with footpaths and buildings along one or both sides.	✓		
Subway	Sbwy	Underground passage or tunnel that pedestrians use for crossing under a road, railway, river etc.			✓
Terrace	Tce	Roadway usually with houses on either side raised above the road level.	✓	√	
Track	Trk	Roadway with a single carriageway. A roadway through a natural bushland region. The interpretation for both Track and Trail is limited to roadways, whereas in many areas (e.g. Tasmania) these are often associated with walking rather than vehicular movement.	√		
Trail	Trl	See 'Track'.	✓		
View	View	Roadway commanding a wide panoramic view across surrounding areas.	√	✓	
Vista	Vsta	Roadway with a view or outlook.	✓	✓	
Walk	Walk	Thoroughfare with restricted access used mainly by pedestrians.			√
Way	Way	Roadway affording passage from one place to another. Usually not as straight as an avenue or street.	√		
Wharf	Whrf	A roadway on a wharf or pier.	✓	✓	✓

Appendix 3A:

Topographic feature classes suitable for use in Western Australia

The following table is a list of feature classes suitable for use within Western Australia for topographic feature naming.

Feature Class Abbreviation	FASTIIFA (:lace	Description
AOS	Aboriginal Outstation	ABORIGINAL OUTSTATION = A station in a remote or sparsely populated location OR camps or settlements established by Aboriginal people on their ancestral lands, away from the government town or missions or;
		an area of land on which a small community of Aboriginal people lives away from larger settlements
AF	Airfield	AERODROME = A landing area that is smaller than an airport, or Any licensed airfield or government airfield maintained by the Federal Airports Corporation, other than those designated airports.
		AIRFIELD = A level tract of land, maybe equipped with hard surfaced runways and buildings etc. for the operation and maintenance of mainly light aircraft.
		AIRPORT = A facility, either on land or water, where aircraft can take off and land; usually consists of hard-surfaced landing strips, a control tower, hangars, and accommodations for passengers and cargo.
		AIRSTRIP = A facility that consists only of a runway with perhaps fuelling equipment. They are generally in remote locations, or A level tract of land, usually without a hard-surfaced runway or maintenance facilities, but otherwise suitable for landing and take-off by light aircraft.
		LANDING GROUND = An area of flat land used by aeroplanes for landing and take-off and having only rudimentary facilities, or none at all, or A level tract of land, usually without a hard-surfaced runway or maintenance facilities, but otherwise suitable for landing and take-off by light aircraft.
		WATER AERODROME = Any area of water that is used for aircraft arrival or departure, or A body of water designated for the operations of seaplanes and with facilities licensed for such craft to use.
ANCH	Anchorage	ANCHORAGE = A sheltered place near a coast with sufficient depth of water and a sea bottom below that will hold an anchor securely, so that a ship may lie still in that location for an extended period of time or;
		an area for ships to anchor, sufficiently sheltered by reefs, sandbanks or islands to give protection from seas.
		ROAD[S] = A partly sheltered anchorage or;
		an area for ships to anchor, sufficiently sheltered by reefs, sandbanks or islands to give protection from seas.
		ROADSTEAD = An area near the shore, where vessels can anchor in safety; usually a shallow indentation in the coast or;
		an area for ships to anchor, sufficiently sheltered by reefs, sandbanks or islands to give protection from seas.
ARCH	Archipelago	ARCHIPELAGO = An archipelago is a landform which consists of a chain or cluster of islands. Archipelagos usually occur in the open sea; less commonly a large land mass may neighbour them.
		Archipelagos are often volcanic, forming along ocean ridges or hotspots, but there are many other processes involved in their construction, including erosion and deposition.
BANK	Bank	BANK = A portion of the sea bed raised above its surroundings, but covered with enough water to permit navigation or;
		the sloping ground along the edge of a river, stream or lake or;
		a broad elevation in the continental shelf lying some distance off the coast, over which the water is relatively shallow.
		BAR = A ridge or succession of ridges of sand (or other substances) extending across the mouth of a river or harbour and which may obstruct navigation.
		SANDBANK = An undersea bank of sand, which may be exposed at low tide.
		SANDBAR = A bar of sand formed in a sea or river by the action of the tides or

		currents or:
		an undersea ridge of sand, built up by the action of tides, currents, etc., and possibly exposed at low tide.
BAY	Bay	BAY1 = An open, curving indentation made by the sea or a lake into a coastline or
		a wide indentation in the coastline generally smaller than a gulf and larger than a cove or;
		a well-marked indentation made by the sea into a coastline, larger than a cove, whose penetration is in such proportion to the width of its mouth as to partly surround its waters, and which thus constitutes more than a mere curvature of the coast.
		BAY2 = A well-marked indentation made by a lake into its shoreline, larger than a cove, whose penetration is in such proportion to the width of its mouth as to partly surround its waters, and which thus constitutes more than a mere curvature of the shore.
		FJORD= Long narrow arm of the sea between high cliffs, but the term bay has also been applied to such a feature
всн	Beach	The sloping shore along a body of water that is periodically washed by waves or tides and is usually covered with sand or gravel or;
		The sloping shore of a lake usually covered with sand or gravel.
NAVB	Beacon,Light,Buoy	BEACON = A prominent specially constructed object forming a conspicuous mark as a fixed aid to navigation or;
		a navigational signal light on a tower or hill.
		BUOY = A floating object moored to the seafloor, as an aid to navigation or for other specific purposes or;
		a distinctively shaped and coloured float, anchored to the bottom, for designating moorings, navigable channels, or obstructions in a body of water.
		'BEACON = A prominent specially constructed object forming a conspicuous mark as a fixed aid to navigation or;
		a navigational signal light on a tower or hill.
		LIGHT = A lighted aid to navigation, i.e. a lighted buoy or;
		an aid to navigation, such as a buoy or minor structure, incorporating an illuminating source.'
BEND	Bend,Loop,Elbow,Mndr	BEND = A curve in the course of a stream and (or) the land within the curve; a curve in a linear body of water.
		ELBOW = A sudden turn in a channel, river, or shoreline OR a curve in the course of a stream.
		MEANDER = A curve in the course of a river which continually swings from side to side in wide loops, as it progresses across flat country or;
		a curve in the course of a stream, which because of the flat terrain, continually swings in wide loops as it progresses.
		RIVER BEND = A curved segment of a river or;
		a curve in the course of a stream.
BGHT	Bight	BIGHT = An indentation in the sea coast similar to a bay, but either larger or with a greater curvature or;
		a crescent-shaped indentation in the coastline usually of large extent and not more than a 90 degree sector of a circle.
BLHL	Blowhole	BLOWHOLE = A hole near the sea-shore which has been formed in the roof of a cave, and through which air and possibly water are forced by the rising tide or;
		a vent in a cliff connecting with a cave below through which spray is forced.
BORE	Bore	ARTESIAN BORE = A type of bore in which the water is forced to the surface by hydrostatic pressure or;
		a hole bored vertically into strata, producing a constant supply of water at the surface without pumping.
		BORE = A deep vertical hole of a small diameter made to obtain water; or to ascertain the nature of the underlying strata.
BRKY	Breakaway	Steep cliffs connecting the old and new plateaux formed by the collapse of the

		edges of a tabletop, mesa or similar.
BRKW	Draglaugter	
BRKW	Breakwater	BREAKWATER - A natural or artificial structure along a coast capable of checking the force of the waves, thereby reducing beach erosion or sheltering vessels from rough seas or;
		a barrier built to protect a coastal beach from the force of the waves, or to provide additional protection for vessels in a harbour.
		GROYNE = A low artificial wall-like structure constructed of timber, stone, concrete or steel, usually extending roughly perpendicular to the shoreline and designed to protect the shore from erosion or to trap sand or;
		a low wall or other barrier built out from a beach to prevent erosion or drifting of sand.
		MOLE = A massive structure of masonry or large rocks, built to protect a coastal beach from the force of the waves, or to provide additional protection for vessels in a harbour.
		TRAINING WALL = A barrier built to protect a coastal beach from the force of the waves, or to provide additional protection for vessels in a harbour.
BRDG	Bridge	BRIDGE = A structure that spans and provides a passage over a road, railway, river or some other obstacle or;
		a natural bridge, a bridge or arch of natural rock.
		CULVERT = A waterway, usually in the form of an arch or barrel of masonry, brickwork or concrete, beneath a road or channel
		or; a tunnel-drain for water crossing underneath a road, canal or similar feature
		CUTTING = An open excavation through high ground to enable road, rail or canal to pass with minimal gradient.
		FERRY = A vessel for transporting passengers and or vehicles across a body of water.
		RAILWAY CUTTING = An excavation in a piece of high land for a railway.
CP	Camp	CAMP = A group of tents or other temporary shelters in one place or;
		a place where tourists and holidaymakers can stay, in tents, cabins or vans.
		CAMPSITE = An area where a camp has been established or where it would be suitable to establish one; and area, often provided with amenities, where it is permitted to set up a camp.
		CAMPING GROUND = An area where a camp has been established or where it would be suitable to establish one; and area, often provided with amenities, where it is permitted to set up a camp.
		PICNIC AREA = A recreation site providing such facilities for outdoor meals as tables, benches, fireplaces, and sanitation for daytime use only.
CNAL	Canal	AQUEDUCT = A conduit or artificial channel for conducting water from place to place.
		CANAL = A large artificial channel used by vessels as a route over land or;
		a large artificial watercourse used for irrigation purposes.
		WATERWAY = A river, channel or other water feature which can be used for communication or transport.
CAPE	Cape	CAPE = A piece of land projecting into a body of water or;
		an elevated protrusion of land into the sea.
		NESS = A promontory or headland or an elevated protrusion of land into the sea.
CWAY	Causeway	CAUSEWAY = A raised way across a low or wet ground or water or;
		a raised roadway of solid structure built across low or wet ground or across a stretch of water.
CAVE	Cave	CAVE = A hollowed-out chamber in the earth, or in the side of a cliff or hill; especially a larger natural cavity in the earth with an opening to the surface or;
		a hollowed-out natural cavity in the earth with an opening to the surface.
		CAVERN = A term generally regarded as synonymous with CAVE, though sometimes implying one of the large dimensions or;

		GROTTO = A large cave produced in a limestone region; the term is sometimes loosely applied to other types of cave or;
		a small picturesque cave.
CEM	Cemetery	CEMETERY = A place (usually an enclosed area of land) in which dead bodies are buried. The term cemetery implies that the land is specifically designated as a burying ground or;
		a large burial ground.
		GRAVEYARD = A small burial ground, especially one in a churchyard.
CHAN	Channel	CHANNEL = A deeper or sufficiently deep waterway, natural or dredged, through a river, harbour, passage, strait or;
		a navigable route through shoals, which affords the best and safest passage for vessels or boats or;
		a comparatively deep and narrow marine route affording a passage for vessels through shallower waters.
		CUTTING (Waterway) = A navigable route through shoals, which affords a safe passage for vessels or boats.
		GUT = A narrow passage such as a strait or inlet in a bank or shoal, sometimes forming a channel through it.
		GUTTER = A narrow passage such as a strait or inlet in a bank or shoal, sometimes forming a channel through it.
		LEAD = A narrow channel, especially through drift ice, or in rock or coral studded waters.
		PASSAGE = A narrow navigable channel, especially one through reefs or islands or;
		a comparatively deep and narrow route affording a passage for a vessel between two landmasses.
		RACE = A man made watercourse where the water velocity is significantly higher than in an earthen channel.
CLAY	Claypan	CLAY FLAT = A wide area of hardened impervious clay which retains water but resists the growth of vegetation.
		CLAYHOLE = A depression in the ground of hardened impervious clay which retains water.
		CLAYPAN = A shallow depression, generally circular in outline, varying in diameter from a few to several hundred metres. Floored with clay, bare of vegetation and holding water for a time after rain or;
		a depression in the ground of hardened impervious clay which retains water.
CLIF	Cliff	CLIFF = A perpendicular or steep face of rock of considerable height either inland or along the coast.
		BLUFF = A headland or cliff with a bold and almost perpendicular face or;
		a high steep bank or cliff, especially one with a broad face.
		BUTTRESS = A rugged, protruding rocky ridge or face on a mountainside or;
		a very steep spur projecting from a hill, mountain, plateau, range etc., having the appearance of supporting it.
		ESCARPMENT = The steep slope terminating into a plateau or any level or upland surface or;
		a continuous line of cliffs or steep slopes, formed by faulting or erosion.
		PRECIPICE = A vertical or steep face of rock, cliff, mountain, etc. (usually at least one hundred metres high) or;
		a cliff with a vertical, or nearly vertical, or overhanging face.
		ROCK FACE = A perpendicular or steep face of rock or;
		an area of exposed rock, generally in a vertical position on an elevated relief feature.
		SCARP = The steep slope terminating into a plateau or any level or upland surface.
		STEEPS = A steep place (as on a hill) or the very steep and deep sides of a mountain or high plateau.
		WALL = A perpendicular or steep face of rock considerable in height, either

		inland or along the coast.
COST	Coast,Shore,Shoreline	COAST = The part of the land adjoining or near the ocean or;
		applied to that part of an island or continent that borders and ocean or its saltwater tributaries
		COASTLINE = A line on a map indicating the disposition of a coast but the term is often used to refer to the coast itself.
		SHORE - The narrow strip of land in immediate contact with any body of water, including the area between high and low water lines.
		SHORELINE = Where the shore and water meet. Shoreline and coastline are generally used as synonymous or;
		the edge of a body of water.
COVE	Cove	ARM = An arm of the sea or a lake extending into the land or;
		a comparatively long, narrow and natural body of water extending from a sea or harbour into the neighbouring landscape or;
		a comparatively long, narrow and natural body of water extending from a lake into the neighbouring landscape.
		COVE = A sheltered recess in a coast; a small bay, a creek or inlet where boats may shelter or;
		an indention made by the sea in the coastline, smaller than a bay, but with sufficient curvature to provide shelter or;
		an indention made by the waters of a lake in its shoreline, smaller than a bay, but with sufficient curvature to provide shelter.
CRTR	Crater	The funnel-shaped hollow at the top of the cone of a volcano or;
		a cup-shaped depression in a hill or mountain, produced by volcanic eruption or;
		the hollow caused by the fall of a meteorite on to the earth's surface or;
		a bowl-shaped depression formed by the impact of a meteorite.
DAM	Dam	BARRAGE = A large structure across a river or estuary to constrain the limit of tidal influence, and thus the ingress of sea water or;
		a structure built to store water, generally for irrigation.
		CATCHMENT = A drainage basin or watershed, the region of land whose water drains past a specific point along a river or into a specified body of water. The determination of the catmint area is important in the field of water supply and hydrology or the geographical area draining into a river or reservoir or;
		a large depression from which the rainwater that falls on it, apart from that removed by evaporation, is drained into a river or stream, which then carries the water into the sea or a lake; its boundary is defined by the ridge (or watershed) beyond which water flows in the opposite direction.
		DAM = A large manmade structure of earth, masonry, etc. built across a stream to impound water for any purposes or;
		a wall or barrier constructed of earth, masonry etc., to impound water or;
		an earthen structure in generally undrained areas, built to contain water for stock purposes.
		LEVEE = A broad low rise of alluvium which is formed in time of flood on the side of a river or stream or;
		an embankment built to confine a river within its bed or;
		an embankment built to confine a stream to its bed.
		WEIR = A dam across a stream over which the water is allowed to flow, although it raises the water-level. It is also used to measure the flow and control the depth of the water impounded or;
		a barrier erected across a stream to impound and raise the water level for the purpose of maintaining it at the level required for irrigation or navigation purposes.
DEPR	Depression	ARTESIAN BASIN = A basin-shaped, permeable layer of rock such as chalk, this is sandwiched between two.
		BASIN = A depression or hollow in the earth's surface, wholly or partly surrounded by higher land, particularly one which is drained by a river and its tributaries or;
		the tract of country drained by a river and its tributaries, or which drains into a

		particular lake or sea.
		DEPRESSION = A hollow or relatively sunken are, on land or in the sea.
		DOLINE = A small to medium sized closed depression, a few metres to a few hundred metres in diameter and depth. Formed by slow, concentrated solutional removal of rock in an area, from the surface downwards, or by the collapse of overlying rock into a cave or chamber beneath.
		DONGA = A shallow circular depression in the surface of a limestone plain.
		WATERSHED = The elevated boundary line separating the headstreams which are tributary to different river systems or basins.
DSRT	Desert	An almost barren tract of land in which the precipitation is barely sufficient or adequate that it will only support limited vegetation and is subject to extreme temperatures.
DOCK	Dock	ANCHORAGE = An area in port set aside for vessels to anchor.
		BASIN = An artificial basin which ships are built or repaired, also termed dry dock or;
		an artificial basin in which ships are maneuvered prior to being received for loading and unloading or;
		an artificial hollow place containing water, in which ships are docked.
		DOCK = An artificially enclosed body of water in which ships may be built, loaded or repaired.
		DRY DOCK = An artificial basin fitted with a gate, into which vessels can be floated and water pumped out to facilitate repairs on the vessel.
		WET DOCK = A dock in which the water can be maintained at the set level by opening or closing a gate.
DRN	Drain	BORE DRAIN = A man made drain to remove excess water from a free flowing bore or;
		a drain carrying water from an artesian bore to wherever it may be needed for sheep, cattle, irrigation, etc.
		CHANNEL = An artificial watercourse used for drainage or irrigation purposes.
		DRAIN = An artificially constructed watercourse designed for the purpose of removing surplus water from the land surface or;
		a channel constructed so that water is drained or gradually carried away.
DUNE	Dune	DUNE[S] = A mound, ridge or hill of drifted sand either in a desert, or along a sea coast. Formed by the action of wind or;
		a mound, ridge or hill of drifted sand, formed by the action of the wind.
		SANDRIDGE = A ridge of sand deposits or a mound, ridge or hill of drifted sand, formed by the action of the wind.
ENTR	Entrance	The seaward end of a channel, harbour, dock, etc. or;
		a passageway into enclosed waters or;
		an opening or passage into a harbour or lake.
ESTY	Estuary	ESTUARY = The mouth of a river where tidal effects are evident and where salt and fresh water occurs or;
		the widening out of the lower portion of a tidal river.
		RIVER MOUTH = The exit or point of discharge of a river into the sea, a lake, or another river or;
		the area at which a river makes contact with the sea.
FARM	Farm	FARM = A tract of land devoted for agricultural or horticultural purposes.
		FARM (Specialised) = An agricultural research station.
		RESEARCH ESTABLISHMENT = Land and associated facilities, devoted for agricultural or horticultural research purposes OR an agricultural research station.
		SPECIAL PURPOSE FARM = A tract of land, designated for special agricultural or horticultural purposes.
		SEWERAGE FARM = A farm equipped with apparatus for the disposal of sewerage and its utilisation as manure.

FENC	Fence	A manmade barrier of relatively light structure used as an enclosure or boundary or;
		a freestanding structure designed to restrict or prevent movement across a boundary. It is generally distinguished from a wall by the lightness of its construction: a wall is usually restricted to such barriers made from solid brick or concrete, blocking vision as well as passage (though the definitions overlap somewhat) or;
		a structure that serves to enclose an area usually a garden or a field.
FORD	Ford	CROSSING = The shallower part of a river or other body of water where it is crossed or;
		a shallow part of a stream, approached by a roadway, where it may be crossed.
		FORD = The shallow part of a river or other body of water which may be crossed by wading or by vehicle or;
		a shallow part of a stream, approached by a roadway, where it may be crossed.
		RIVER CROSSING = A shallow part of a river, approached by a roadway, where it may be crossed.
FRST	Forest	BRUSH = A dense growth of bushes.
		BRUSHWOOD = The small growing trees or shrubs of a wood; a thicket of small trees or underwood.
		BUSH = A large wilderness area or;
		a tract of country, not large in extent, which is uncultivated and which bears a dense growth of low-growing bushes or shrubs.
		COPSE = A small wood or group of trees.
		FOREST = A bounded area of land covered mainly with trees; an area of land proclaimed to be a forest reserve under a Forest Act or Ordinance or;
		uncultivated tree-covered land of considerable extent.
		GLADE = An open space or passage in a wood or forest, either natural or produced by the felling of trees.
		GROVE = A small shady wood; a cluster of trees set about a small open space or a small wood or group of trees.
		HEDGE = A fence formed by a row of closely planted shrubs or bushes.
		RAINFOREST = Tropical rain forest, a dense mixed forest characterised by a thick canopy of branches and leaves, generally in excess of 25m above ground level, and in a virgin state providing more than 85% ground cover, annual rainfall exceeds 1000mm and dense undergrowth are usually present or;
		dense evergreen forest found in tropical and temperate areas with heavy and constant rainfall.
		SCRUB = A tract of bushland, undergrowth, or stunted trees or;
		a tract of country, not large in extent, which is uncultivated and which bears a dense growth of low-growing bushes or shrubs.
		THICKET = A small wood or group of closely set trees, especially one with dense undergrowth or;
		a tract of country, not large in extent, which is uncultivated and which bears a dense growth of low-growing bushes or shrubs.
		WOOD[S] = A large and thick collection of growing trees, usually less extensive than a forest or;
		a tract of country, not large in extent, which is uncultivated and covered with trees.
GAP	Gap	A low point or opening between hills or mountains or in a ridge or mountain range or;
		a deep sloping ravine or cleft cutting a mountain ridge.
GRDN	Garden	GARDEN = A tract of land devoted to the growing of flowers, fruit, or vegetables or;
		an area of land used for the cultivation of ornamental plants, herbs, fruit, vegetables etc.
		NURSERY = A plot of ground in which young plants are reared for transplantation, especially trees, etc. for sale.

		VINEYARD = A plantation of grapevines. For producing grapes for wine-making, etc. or;
		agricultural holdings where grapes are grown on the vine.
GPL	Gas Pipeline	A tube of wood, metal, concrete, etc., especially for the conveyance of water, natural gas, petroleum, etc. or;
		a long pipe used to transport natural gas.
GOLF	Golf Course	'GOLF CLUB = A cub with grounds for members to play golf on, often combined with various social amenities.
		GOLF COURSE = An area of ground laid out for the playing of golf.
		GOLF DRIVING RANGE = An area (usually fenced) for the practice of driving (hitting) golf balls.'
GORG	Gorge,Ravine,Chasm	CANYON = A deep valley, relatively narrow but of considerable size, bounded by steep slopes, and formed by a river or;
		a deep valley with steep sides, often with a stream flowing through it. Usually called a gorge in Australia.
		CHASM = A particularly narrow portion of a canyon, gorge or ravine where the width is notably exceeded by the depth and the sides are vertical or nearly so.
		CIRQUE = A deep rounded hollow or amphitheatre on a mountain side formed by glacial action.
		GLEN = A narrow wooded valley with generally steep sides, usually having a river or stream at the bottom (term not in general use in Australia) or;
		a narrow wooded valley with steep sides, often with a stream feature flowing through it.
		GORGE = A valley which is more than usually deep and narrow, with steep walls. This term is preferred to canyon and glen in Australia or;
		a deep valley, relatively narrow but of considerable size, bounded by steep slopes, and formed by a river.
GULF	Gulf	Part of the sea, extending into the land, usually larger than a bay or;
		an area of sea partly enclosed by land, taking the form of a long narrow stretch of water larger than a loop.
GLLY	Gully	A small valley or gorge eroded by running water, but through which water commonly runs only after rain.
HBR	Harbour	HARBOUR = A natural or artificially improved body of water providing protection for vessels, and generally anchorage and docking facilities or;
		a large, naturally enclosed and sheltered area of water where vessels can anchor or berth.
		HAVEN = A small enclosed and protected harbour or a small, naturally enclosed and sheltered area of water where vessels can anchor or berth.
		MARINA = A protected area provided with berthing and shore facilities (including toilets, water and rubbish disposal) particularly for yachts and other pleasure craft or;
		a docking facility for yachts and other pleasure boats.
HLPT	Helipad, Heliport	HELIPAD = A place for helicopter to land and take off, or a landing place for helicopters.
		HELIPORT = A place for helicopter to land and take off. An airport specifically designed for helicopters
HILL	Hill	BUTTE = A flat topped hill, similar to, but small than a mesa or an isolated hill with steep sides and a small flat top, formed by weathering or a small residual of a mesa, the level top being the upper surface of the hard stratum but little lowered by erosion; the slopes on all sides are escarpments and its maximum horizontal dimension in any one direction is about 400 metres.
		CONE = A hill shaped such that it has a circular base and tapers to a point at the top.
		HILL = A small portion of the earth's surface elevated above its surroundings. in general, an eminence is not considered a mountain unless its elevation from foot to summit is over 300m, but this distinction is arbitrary or a conspicuous natural elevation of the earth's surface, rising to a peak less than 300m above its surrounding terrain.
		HILLOCK = A small hill or mound.

		KATTA = An Aboriginal term for a hill in South Western Australia.
		KNOB = A prominent rounded or hill.
		KNOLL = A small hill or eminence of more or less rounded form, and its altitude should not exceed 30m above the surrounding country or a rounded hill, smaller than a knob, rising to less than 30m above the surrounding terrain.
		KOPJE = An isolated hill, often formed by the denudation of the land around it; a South African term for a small isolated hill, presenting as a residual rock mass after desert denudation.
		MESA = A flat table-like upland, which falls away steeply on all sides as escarpments; it is larger in area than a butte but smaller than a plateau.
		PYRAMID = A high mountain peak formed by three or more adjacent steep- sided glacial basins.
		SANDHILL = A hill of sand deposits with a minimum height of less than one meter and a maximum height of about 50 meters. Found in hot deserts and along sandy coastlines or a mound, ridge or hill of drifted sand, formed by the action of the wind.
		SUGARLOAF = A hill or mountain, conical or cone shape, thus resembling a sugarloaf, i.e. a solid cone of refined sugar, the form in which it was previously distributed or a hill shaped such that it has a circular base and tapers to a point at the top.
		TOWER = Anything tall and thin approximating the shape of a column or tower or a prominent hill which is perceived as approximately cylindrical in its elevation.
HLS	Hills	DIVIDE = A ridge of land between two drainage basins or;
		the topographic ridge that separates drainage basins or;
		a line of hills or mountains which acts as a watershed.
		HILLS = A range of hill on the earth's surface elevated above its surroundings or;
		a range of naturally elevated landforms, with a general elevation of less than 300m above their surrounds.
		SANDHILLS = A ridge of sand deposits with a minimum height of less than one meter and a maximum height of about 50 meters. Found in hot deserts and along sandy coastlines or;
		a mound, ridge or hill of drifted sand, formed by the action of the wind.
SLP	Hillside (Slope)	GRADIENT = Commonly used to describe the measure of a slope (also called steepness, fall or incline) of a straight line or a significant inclination of the surface of the ground on the side or end of an elevated relief feature.
		HILLSIDE = The slope or declivity of a hill. An inclination, slope or gradual descent of the surface of the ground; an inclination downwards or the side or slope of a hill.
		JUMPUP = A point on a cliff face where a road or track rises abruptly from one level to another or;
		a sudden steep rise or escarpment, especially presenting as an elevated, step-like obstacle on an ascending road or track.
		SCREE = Scree or detritic cone is a term given to broken rock that appears at the bottom of crags, mountain cliffs or valley shoulders. The maximum inclination of such deposits corresponds to the friction angle of the mean debris size or;
		a sloping mass of loose rocks at the base of a cliff or;
		a slope or base of a cliff consisting of broken rock fragments.
		SLOPE = A gradient on the side or end of an elevated relief feature or;
		a significant inclination of the surface of the ground on the side or end of an elevated relief feature.
		TERRACE2 = A nearby level strip of land extending along the edge of a sea, river or lake, or on the sides of a hill or valley. It is bounded above and below by rather abrupt slopes or;
		a series of level narrow strips of land, or one such strip, lying between a slope upwards to hills on one side and a slope, often abrupt, downwards on the other.
HMSD	Homestead	HOMESTEAD = A main residence on a horticultural or agricultural farm or a house with outbuildings, on a farm or station.

		OUTCAMP = An area of land on which a small community of Aboriginal people lives away from larger settlements.
		OUTSTATION = An area of land on which a small community of Aboriginal people lives away from larger settlements.
		RUN = A term for a property on which livestock are husbanded.
INLT	Inlet	A basin at the lower reaches of a river, connected to the sea by a narrow opening and subject to tidal movements or;
		a narrow opening by which the water penetrates into the land or;
		a narrow stretch of water reaching inland from a sea or;
		a narrow stretch of water reaching inland from a lake or other body of water.
		LOOP = A long narrow stretch of water protruding into the land, often rounded or loop shaped at its extremity or;
		an incursion into the coastline, smaller than a gulf, and taking the form of a long narrow stretch of water, rounded or loop-shaped at its extremity.
INTL	Intermittent Lake	INTERMITTENT LAKE = A water body which shrinks and may become dry for long periods until replenished by rainfall.
		SALT PAN = A small non-vegetated hollow, formerly containing water, in which a deposit of salt is left behind owing to evaporation of the water.
IS	Island	ATOLL = A coral island consisting of a ring or horseshoe shaped reef, nearly or entirely surrounding a central lagoon.
		CAY = A low flat island of sand, mud, coral, etc., awash or drying at low tide or;
		a small sand or coral-fragment island with scant vegetation, formed by transient wind and sea action.
		CLUMPS = Mangrove islands. A cluster of small islands or a group of small islands, clustered closely together.
		CORAL ISLAND = An island principally or entirely formed of coral.
		EYOT = A small island in a river.
		ISLAND = A piece of land surrounded by water, in an ocean, sea, lake or river or;
		an area of land completely surrounded by the sea, and not large enough to be called a continent or;
		an area of land completely surrounded by the waters of a lake or other inland body of water.
		ISLE = A small island or an area of land completely surrounded by the sea, and not large enough to be called a continent or;
		an area of land completely surrounded by the waters of a lake or other inland body of water.
		ISLET = A small island, diminutive of isle or;
		an area of land surrounded by the sea, smaller than an island but larger than a cay or;
		a small island in a lake or other inland body of water.
ISGP	Island Group	A group or cluster of islands or;
		a group or chain of islands in the sea.
ISTH	Isthmus	ISTHMUS = A narrow strip of land bordered on both sides by water that connects two larger bodies of land.
		NECK = A narrow piece of land with water on each side or;
		a narrow strip of land bordered on both sides by water that connects two larger bodies of land.
LAGN	Lagoon	LAGOON = A relatively small enclosed area of water separated from the open sea by some more or less effective, but not complete, obstacle such as low sandbanks.
		An enclosed area of salt or brackish water separated from the open sea by some more or less effective, but not complete, obstacle such as low sand bank. The name most commonly used for the area of water enclosed by a barrier reef or atoll OR a small fresh or saltwater lake.
		LAKE = A relatively large enclosed area of water separated from the open sea by some more or less effective, but not complete, obstacle such as low

		sandbanks.
LAKE	Lake	LAKE = A body of fresh or salt water, natural or artificial, enclosed or nearly enclosed by land. It may or may not have in and out-flowing water or;
		an area of fresh water surrounded by land.
		LOCH = A lake or arm of the sea or;
		an area of fresh water surrounded by land.
		LOUGH = An Irish term for lake or arm of the sea or;
		an area of fresh water surrounded by land.
		MOUNTAIN LAKE[S] = A lake formed in the crater of an extinct volcano.
		TARN = A small mountain lake.
LNDG	Landing (Hydro)	LANDING = A place where boats receive or discharge passengers, freight, etc.
		LANDING PLACE = A place where boats receive or discharge passengers, freight, etc.
LDGE	Ledge	A projecting ridge on a mountain or submerged under water or a narrow shelf-LIKE projection on a cliff, the side of a hill or a mountain.
LH	Lighthouse	A distinctive structure on or off the coast, exhibiting a major light designed to serve as an aid to navigation or;
		a large coastal tower exhibiting a major light source serving as an aid to navigation.
LKOT	Lookout	A man made structure which is used as an observation or viewing point or;
		a level area on a hill or mountain which affords a view of the surrounding terrain or;
		a place on a high vantage point, especially a mountain, from which one can admire the view.
MET	Meteorological Stn.	A facility with instruments and equipment to make weather observations by monitoring atmospheric conditions to study the weather.
MINE	Mine	ADIT = A type of entrance to an underground mining operation in which the entrance shaft is horizontal or nearly horizontal. They are usually built into the side of a hill or mountain. The use of adits is generally called drift mining or a horizontal tunnel into a mine or other underground workings which is used for entry, drainage, transport etc.
		CLAY PIT = An open mine for the extraction of clay which is generally used for manufacturing pottery or bricks or;
		a small but relatively deep depression in the ground of hardened impervious clay which retains water.
		COALFIELD[S] = An area where coal is or was removed from the earth or an area with subterranean supplies of coal, where coal mines are established.
		GASFIELD = An area in which natural gas occurs in quantities worthy of exploration or an area where natural gas occurs and is extracted.
		GOLDFIELD[S] = An area where gold is or was removed from the earth or;
		a region in which gold deposits have been found and where mines have been established.
		MINE = An excavation in the earth from which ores and minerals are extracted or;
		a place or area from which ores, precious stones or minerals are or were extracted from the earth or any place in, on or under which mining operations are carried on for the purpose of removing commercial minerals.
		OILFIELD = An area of land or sea where oil is found and extracted or a region rich IN petroleum deposits, especially one with producing oil wells.
		OPALFIELD = An area where opals are mined.
		PIT = A hole made by digging for minerals or other industrial purposes.
		QUARRY = A place where stone or rock is extracted or;
		an open surface excavation or pit for the extraction of building stone, slate, marble etc.
		SAND PIT = An excavation in the ground for the extraction of sand for industrial purposes or;

		a large pit in sandy ground from which sand is dug.
		SHAFT = A vertical hole serving as access to a mine or other underground workings which is used for entry, transport, etc. or a vertical hole serving as access to a mine or other underground workings.
		SLATE QUARRY = An open surface excavation or pit for the extraction of slate.
MC	Mining Centre	A facility built to support a mine or other area from which ores, precious stones or minerals are or were extracted from the earth.
MSSN	Mission	A body of persons sent into a region for the betterment of the inhabitants or;
		a remote locality situated where a missionary practice is, or was founded or;
		an establishment administered by a religious community for the spiritual and social welfare of others, especially an outback community for Aboriginal people.
MONU	Monument	CAIRN = A pyramidal heap of stones to mark a summit, track boundary, historical event, or a memorial to a person.
		COLUMN = A pillar or solid body of wood or stone of considerably greater length than thickness. Used as a solitary monument. or;
		an upright structure shaped like a long cylinder, constructed as a memorial.
		CROSS = A monument in the shape of a cross.
		MARKER = A small structure marking the site of a historical event.
		MONUMENT = Anything by which the memory of persons or things are preserved; anything that serves as a memorial to a person, event or of past times or;
		an obelisk, statue or building erected to commemorate a person or event.
		OBELISK = A stone pillar having a rectangular cross section tapering towards a pyramidal top or;
		a tall, thin, four-sided, tapering monument which ends in a pyramidal top or;
		a tall tapering four-sided shaft of stone, erected to commemorate a person or an event.
		SHRINE = A place of worship hallowed by association with some sacred thing, person, an object or place, with or without buildings, memorialising a person, deity or event or;
		a place or site venerated for its association with a famous person or event.
MT	Mountain (300m+)	A natural elevation of the earth's surface rising more or less abruptly from the surrounding level, and attaining an altitude which, relative to adjacent elevations, is impressive or notable. in general the height of a mountain is 300m or more from foot to summit, but this distinction is arbitrary or a natural elevation of the earth's surface rising more or less abruptly at least 300m from the surrounding level.
OPN	Ocean Place Name	A place situated on or within the ocean.
OIL	Oil Well	A well that yields or has yielded oil or any perforation through the Earth's surface designed to find and release both petroleum oil and gas hydrocarbons.
OS	Outstation	OUTCAMP = A camp in a remote or sparsely populated location
		OUTSTATION = A station in a remote or sparsely populated location.
PARK	Park	CARAVAN PARK = A bounded area in which caravans are, or can be, parked, or where caravan type accommodation can be obtained. Domestic facilities may be provided.
		OVAL = A flat area, oval shaped, on which sporting activities can take place OR a level area of ground usually enclosed in a circular or ellipsoid shape and designated for sporting activities.
		PARK = An area of land, usually within a town, often with recreational and other facilities, which is set aside for public use OR an area of land, either in its natural state or improved, set aside for recreational use by the public.
		PICNIC AREA = A tract of land reserved for day picnic purposes, with constructed fire-places and other facilities OR a tract of ground maintained with amenities suitable for people to bring food for outdoor eating.
		SPORTS FIELD = A reserve used for sporting fixtures.
		SPORTSGROUND = A reserve used for sporting fixtures.
PASS	Pass	COL = A depression in a range of mountains or hills, usually providing a pass

		through the range or;
		a low point on a ridge between two higher-standing parts of a mountain range.
		OPENING = A narrow route across a relatively low notch or depression in a mountain barrier.
		PASS = A break or gap in a mountain range permitting easier passage from one side to the other, also called a col.
		PASSAGE = A narrow route across a relatively low notch or depression in a mountain barrier.
		SADDLE = A depressed part of a ridge between two summits or;
		a low point on a ridge between two higher-standing parts of a mountain range.
PSTL	Pastoral Lease	A particular type of leasehold that allows Crown Land to be used for grazing of stock.
PEAK	Peak	HILLTOP = The top or summit of a hill.
		MOUNTAIN PEAK = The top or obvious summit of a mountain.
		PEAK = The top or obvious culmination of a mountain or;
		The separately named summit on a hill or mountain range or;
		a prominent point in a plateau or a range of hills or;
		a mountain with a pointed summit.
		POINT = A bluff or natural overlook or;
		the top or obvious summit of a mountain.
		SUMMIT = A point higher than all the ground immediately surrounding it or;
		the top or obvious culmination of a mountain.
PEN	Peninsula	PENINSULA = A piece of land almost surrounded by water, especially one connected with the mainland by only a narrow neck or isthmus or;
		a land feature which projects into the sea, and which is connected to the mainland by a narrow isthmus.
		PRONG = A pointed elongated arm of land protruding into the sea.
PIER	Pier,Wharf,Jetty	JETTY = A structure of stone, or timber projecting into water and serving as a pier or wharf.
		PIER = A long narrow structure extending into the water to afford a berthing place for vessels; to serve as a pleasure promenade or;
		a structure built out in to the water to serve as a landing place for ships.
		QUAY = A wharf approximately parallel to the shoreline and accommodating ships on one side only, the other side being to the shore. It is usually of solid construction or;
		an artificial landing place, built of masonry etc., for vessels to receive or discharge passengers or freight.
		RAMP = An inclined surface connecting two levels or;
		a slope, usually paved, set aside for the launching of small water craft.
PLNA	Place Name	JUNCTION = A place where rivers, roads or railways meet.
		NEIGHBOURHOOD = A surrounding or nearby region. A small local district in an urban or suburban area.
		PLACE NAME = A place at which there is or was relatively minor human occupation or activity.
		POCKET = A small isolated group of people or a small local district in an urban or suburban area.
		ROAD BEND = A curved segment of a road or an unbounded locality centred on a bend in a road.
		ROAD CORNER = Intersection of two roads or an unbounded locality centred on a place where two roads meet.
		RURAL PLACE = A rural area of significance or a place, site or precinct in a rural landscape, generally of small extent, the name of which is in current use.
		URBAN PLACE = An urban area of significance or a place, site or precinct in an urban landscape, the name of which is in current use, but the limits of which have not been defined under the address locality program.

Plain	BOTTOM = Low-lying alluvial land adjacent to a river.
i idili	CLEARING = A piece of land cleared for cultivation, especially the primeval
	forest or;
	an area of ground within a forest area, where a degree of cultivation has resulted in less than 15% of the ground being covered by trees or scrub.
	DOWNS = Open rolling grassland, usually in the high country with fairly smooth slopes.
	FLAT[S] = A relatively level piece of ground, smaller in extent than a plain, within an area of greater relief.
	GRASSLAND = A generally open and continuous, fairly flat area of grass. Often located between temperate forests at high latitudes and deserts at subtropical latitudes or;
	land where grass or grass-like vegetation grows and is the dominant form of plant life or;
	an area in which the natural vegetation consists primarily of perennial grasses.
	PLAIN = A tract of land, the general surface of which is a comparatively flat or slightly undulating, and sparsely if at all timbered or;
	RIVER FLAT = A relatively LEVEL tract OF country WITHOUT hills AND smaller THAN a plain, caused BY THE laying down OF sediment BY a river.
	TIDAL FLAT = A large area OF nearly LEVEL land, usually OF mud, covered AT high water AND attached TO THE shore.
	UNCULTIVATED LAND = Land NOT cultivated OR tilled FOR pasture.
Plantation	ARBORETUM = A plot of land where different trees or shrubs are grown for study or popular interest or;
	a botanical garden facility where trees and shrubs are cultivated for exhibition.
	PLANTATION = A large quantity of trees that have been planted; a growing wood or;
	an estate where cash crops are grown on a large scale, especially in tropical areas or;
	a plot in which trees are planted and cultivated, usually for commercial purposes.
Plateau	PLATEAU = An elevated tract of comparatively flat or level land or;
	an elevated tract of comparatively flat land with an extent of at least 2500 hectares.
	TABLELAND[S] = A plateau bounded by steep cliff-like faces which lead abruptly down to the sea or adjoining lowlands. An elevated tract of comparatively flat land with an extent of at least 2500 hectares.
Point	BILL = A beak-like coast promontory or a small narrow beak-like projection of land into the sea.
	HEAD = A cape or promontory jutting seawards from a coastline, usually with a significant sea-cliff or;
	a comparatively high protrusion of land into the sea, with a steep face or;
	a comparatively high protrusion of land into a lake or other inland body of water, with a steep face.
	HEADLAND = A high projecting cliff face at the end of a range of hills or an escarpment. Note: an un-named head is usually described as a head-land although headland is occasionally used as a generic form or;
	a comparatively high protrusion of land into the sea, with a steep face or;
	a comparatively high protrusion of land into a lake or other inland body of water, with a steep face.
	POINT = The extreme end of a cape; or the outer end of any land protruding into the water, usually less prominent than a cape or;
	a small protrusion of land into the sea or;
	a small protrusion of land into a lake or other inland body of water.
	POINT [STREAM] = A promontory extending out into a large body of water.
	real ferritary and a ferritary and a series a series and
	Plateau

		an elevated protrusion of land into the sea or;
		an elevated protrusion of land into a lake or other inland body of water.
POOL	Pool	A small body of still or standing water, permanent or temporary, often in the bed of an intermittent river or stream, and sometimes spring fed, chiefly one of natural formation, or;
		a large partly enclosed arm of a sea or lake or;
		a small body of still water in a natural hollow.
PORT	Port	A place provided with terminal and transfer facilities for loading and discharging cargo or passengers, usually located in a harbour or;
		a major commercial and industrial area alongside navigable water with facilities for the loading and unloading of ships.
RTRK	Racetrack	AUTO TRACK = A circuit or course used for motor racing.
		RACECOURSE = A piece of ground on which horseraces are held for public entertainment; any place where horse races are held or;
		a place with a track which has been licensed by government for the holding of horse races.
		RACETRACK = A track on which races, especially motor races, are held, a racecourse or a circuit or course used for motor racing.
		SPEEDWAY = A racetrack for racing automobiles or motorcycles or a track, usually oval in shape, on which car and motorcycle races are held.
		VELODROME = An arena with a suitably banked track for cycle races or an arena with a banked track, usually oval in shape, constructed for cycle races.
RLY	Railway	LOOP = A railway branch line which leaves the main line and re-joins it after a short distance.
		RAIL LOOP = A stretch of rail track that provides a place for a train to halt temporarily while other trains pass on an adjacent main line. This configuration allows the sequence of trains along a track to change or;
		a short branch off a railway track often connected at both ends to the main track, where trains can pass on a single line stretch of railway.
		RAILROAD = A track consisting of two parallel steel (or in older networks, iron) rail tracks or;
		line that is the commercial organisation responsible for operating a system of transportation for trains that pull passengers or freight.
		RAILWAY = A track or set of tracks of iron or steel rails used for the passage of trains or;
		a permanent track composed of a line of parallel metal rails fixed to sleepers for transport of passengers and goods in trains.
		RAILWAY LINE = The road consisting of railroad track and roadbed or a permanent track composed of a line of parallel metal rails fixed to sleepers for transport of passengers and goods in trains.
		TRAMWAY = Usually a system of grooved tracks laid in urban streets. Forming routes for the conveyance of passengers in trams.
RSTA	Railway Station	RAILWAY SIDING or SIDING = A short branch off a railway track, often connected at both ends to the mainline track, and used for shunting or for loading, unloading and storing goods trucks or;
		a short branch off a railway track often connected at both ends to the main track, where trains can pass on a single line stretch of railway.
		RAILWAY STATION = A place where trains stop for passengers and/or freight or;
		a structure beside a railway line with facilities for receiving and discharging passengers and freight.
		STATION = A facility at which passengers may board and alight from trains and/or goods may be loaded or unloaded or;
		a structure beside a railway line with facilities for receiving and discharging passengers and freight.
RNGE	Range	HEIGHTS = The vertical dimension of extension, distance from the base of a landform to the top or the highest part of a range, especially the peaks of a set of hills or mountains.
		MASSIF = A block of the earth's crust bounded by faults and shifted to form peaks of a mountain range or a massif is a section of the earth's crust that is

		demarcated by faults or flexures.
		MOUNTAIN RANGE = A group of mountains bordered by lowlands or separated from other mountain ranges by passes or rivers.
		MOUNTAINS = A series of land masses that project well above its surroundings or a series or line of mountains with or without obvious peaks, in which the crests are relatively narrow, At least 16km in length.
		RANGE = A series or line of mountain or hill ridges with or without obvious peaks, in which the crests are relatively narrow, and are at least 16km in length.
		TOPS = The top point of a mountain or hill or the highest part of a range especially the peaks of a set of hills or mountains.
RAV	Ravine	A small narrow steep sided valley, larger than a gully and smaller than a canyon or;
		a deep valley, relatively narrow but of considerable size, bounded by steep slopes, and formed by a river.
RCH	Reach	A straight section of a river, especially a navigable river between two bends or;
		a comparatively straight part of a river or channel between two bends.
		Can also be referred to as an ARM.
		A narrow portion of the sea or a lake projecting from the mainland.
REEF	Reef	CORAL REEF = A reef, often of large extent, composed chiefly of coral and its derivatives.
		REEF = A ridge of rocks or coral lying near the surface of the sea, which may be visible at low tide, but is usually covered by water.
		May include man-made reefs.
RESV	Reserve	COMMON = A tract of land which belongs to the local community as a whole, and is open to common use, particularly for recreation.
		CONSERVATION PARK = An area set aside for the conservation of fauna and flora, usually with restricted access.
		CONSERVATION RESERVE = A tract of public land set apart for a specific purpose.
		FLORA RESERVE = Crown land set aside for the protection of flora, with access controlled by state or federal authorities.
		RESERVE = A tract of public land set apart for recreation, as a public reserve, or for a specific purpose, i.e., Nature Reserve, Game Reserve, showgrounds, etc. OR an area proclaimed to be a public park by government legislation.
		SHOWGROUND[S] = A tract of land with pavilion(s) an arena(s) for the exhibition and display of livestock and produce OR a reserve used for fairs, field days, and local shows.
RES	Reservoir	ARTIFICIAL LAKE = The waters impounded by usually the constructions of a reservoir or;
		a lake constructed for the containment of water.
		DAM = A body of water, impounded by a constructed wall or barrier, and stored for domestic or other uses.
		POND2 = A small body of still water; may be of natural or artificial formation or; a relatively small body of water retained by a barrier, usually for drinking or irrigation purposes.
		PONDAGE = The holding back of water for later release for power development above the dam of a hydroelectric plant to, equalize daily or weekly fluctuations of stream flow or to permit irregular hourly use of water by the wheels to care for fluctuations in the load demand or;
		in general the holding back of water for later releases or;
		the storage capacity available for the use of such water or;
		water in excess of normal levels temporarily trapped by an embankment.
		PUBLIC WATERING PLACE = An artificial waterhole for the watering of stock.
		RESERVOIR = An artificial lake for the storage, regulation and control of water for domestic or other use or;
		an artificial lake or structure storing water for domestic or other uses.
		RETARDING BASIN = An artificially maintained flood-control area into which

		floodwaters are deflected by means of a dam placed across a river channel.
RDGE	Ridge	FAULT = A crack in the earth's crust resulting from the displacement or one side with respect to the other of;
		a fracture in the earth's crust along which movement has taken place and where the rock strata one the two sides do not match.
		NECK = A narrow elongated projecting strip or land or;
		a long and narrow stretch of elevated ground, generally with a length of less than 16km.
		RIDGE = A long and narrow stretch of elevated ground either isolated or located in a range or a long and narrow stretch of elevated ground, generally with a length of less than 16km.
FRNG	Rifle/Rocket Range	BOMBING RANGE = A tract of land on which the military conducts bombing practice.
		RIFLE RANGE = A tract of land on which rifle shooting contests are held or;
		an area designated for target practice with rifles.
		ROCKET RANGE = An area of land designated for the launching of rockets.
RH	Rockhole	GNAMMA HOLE = Small holes of varying shape, diameter and depth, found in hard granite outcrops and in the decomposed granite of a breakaway, usually holding water or;
		a natural hole in a rock in which rainwater collects.
		ROCKHOLE = A hole excavated in solid rock by water action.
		SINK = A pit like hole in found in areas of karst. These features are caused by the weathering of limestone or dolomite by subsurface drainage or;
		a saucer shaped depression in the earth's surface, usually found in limestone regions, Through which water may enter the ground and pass along an underground course.
OFRK	Rocks (Offshore)	ROCK = An isolated rocky formation or a single large stone, usually one constitution a danger to navigation; can be submerged or partially submerged or;
		an isolated rocky formation submerged or partly submerged in the sea, which constitutes a danger to navigation or;
		a large rocky formation surrounded by the waters of an inland body of water.
		ROCKS = A large and isolated formation of rocky outcrops submerged or partly submerged in the sea, which constitutes a danger to navigation or;
		a large formation consisting of rocky outcrops surrounded by the waters of an inland body of water.
MTRK	Rocks (On Land)	BOULDER[S] = A large water-worn or weather-worn stone(s) or;
		a large detached rock, rounded OR worn.
		COLUMN = A large detached rock, taller than it is wide and roughly cylindrical in shape or;
		a large rock which is part of an elevated relief feature but which is prominent for its tall and cylindrical aspect.
		CRAG = A rough, steep rock or point of rock or;
		a prominent rocky outcrop on an elevated relief feature.
		MONOLITH[S] = A single great stone, often in the form of a column or obelisk or;
		a geological or technological feature such as a mountain, consisting of a single massive stone or rock. Erosion usually exposes these formations, which are most often made OF very hard AND solid metamorphic rock or an extremely large isolated rock.
		NEEDLE = A tall perpendicular sharp-pointed rock.
		PILLAR = A large rock which is part of an elevated relief feature but which is prominent for its tall and cylindrical aspect.
		PINNACLE = An isolated, tall, perpendicular sharp-pointed rock or;
		a sharp pointed rock, rising more or less vertically or a tall perpendicular sharp- pointed rock.

		one of the five major geographical divisions of the salt waters that cover the
SEA	Sea	OCEAN = The vast body of water on the surface of the globe, which surrounds the land or;
		a tertiary educational institution with the power to award postgraduate research degrees.
		UNIVERISTY = An educational institution for both instruction and examination in the higher branches of knowledge with the power to confer diploma, undergraduate or postgraduate qualifications or;
		TAFE = A facility used for providing education or instruction in technical, business or trade subjects at a post-secondary level.
		SPECIAL SCHOOL = A facility used for the education of children with special needs.
		SECONDARY SCHOOL = A facility used for full-time secondary institution of children, typically aged 12 to 17.
		an establishment for primary or secondary education created by the Education Act.
		SCHOOL = A place or establishment where instruction is given, especially one for children or;
		PRESCHOOL = A facility used for the tuition of young children prior to school age, usually children age of five.
		KINDERGARTEN = A facility used for the tuition of young children (usually under the age of 5) prior to preschool.
		INSTITUTE = An association organized to promote art or science or education or a building in which work of a literary, scientific or educational character is carried out.
		HIGH SCHOOL = A facility used for the full time tuition of children usually aged from 12 to 17 years.
		COMBINED PRIMARY AND SECONDARY = A facility used for full-time primary and secondary instruction of children, typically aged 6 to 17.
		an establishment for learning at post-secondary level, usually for vocational or technical education.
SUIL	SCHOOL	secondary school or;
SCHL	School	an establishment in which timber is sawn into planks or boards by machinery. COLLEGE = An institution for higher education; a large and important
SM	Sawmill	A mill for dressing logs and lumber or;
		a fallen and derelict building.
RUIN	Ruin	The remains of a fallen building, town etc., or of anything in a state of destruction or decay or;
		an isolated high rock, commonly one eroded by wind into unusual shapes.
		TOR = An isolated mass of rock, usually granite, which has been subject to considerable weathering, and often assumes peculiar shapes or;
		SPIRE = A large rock which is part of an elevated relief feature but which is prominent for its tall tapering aspect, resembling an inverted cone or a pyramid.
		a prominent outcrop consisting of several rocky crags on an elevated relief feature.
		an isolated group of large rocky outcrops, rising sharply from level terrain or;
		a prominent rocky outcrop ON an elevated relief feature or;
		an isolated rocky outcrop rising sharply from level terrain or;
		ROCK = A prominent or isolated outcrop of stone on land or a group of prominent or isolated outcrop of stones on land or;
		a group or formation of rocks, boulders or a prominent outcrop consisting of several rocky crags on an elevated relief feature.
		ROCK FORMATION = An isolated group of large rocky outcrops, rising sharply from level terrain or;
		a large rock which is part of an elevated relief feature but which is prominent for its tall and cylindrical aspect.

		SEA = One of the smaller divisions of the oceans, especially if partly enclosed by land or;
		one of the smaller divisions of the salt waters that cover the majority of the earth's surface, in particular one which forms part of one of the five oceans and which is partly enclosed by land.
SHOL	Shoal	PATCH[ES] = An alternative to a shoal when referred to a detached area constituting a danger, frequently used in the plural or;
		at shoal which constitutes a danger to vessels.
		SHALLOWS = An indefinite term applied to expanses of shoal or shallow water or an area of shallow water.
		SHOAL = A ridge of sand or of rocks just below the surface of the sea or;
		an area of shallow water.
SOAK	Soak	NATIVE WELL = A natural spring or a small pool fed from a spring or soak and sometimes improved by Aborigines; a type of waterhole or a natural receptacle for water, fed from a spring or soak, and possibly improved by Aborigines.
		SOAK = A damp or swampy spot around the base of granite rocks or in otherwise dry watercourses or;
		a hollow, often in sandy soil and around the base of granite rocks, where water collects, on or below the surface of the ground.
		SOAKAGE = Legal term for water that oozes, seeps or filters through the soil without a definite channel in a course that is unknown or not discoverable or;
		a hollow, often in sandy soil and around the base of granite rocks, where water collects, on or below the surface of the ground.
SND	Sound	A relatively long arm of the sea. Forming a channel between an island and the mainland, or connecting two larger bodies of water, as a sea and the ocean, or two parts of the same body, but usually wider and more extensive than a strait or;
		a relatively long arm of a sea or ocean forming a channel between an island and the mainland or connecting two larger bodies, as, a sea and the ocean, or two parts of the same body; usually wider and more extensive than a strait.
SPIT	Spit	SANDSPIT1 = A deposition land form found off coasts. They are a type of bar or beach that develops where a re-entrant occurs, such as a cove, bay, ria or river mouth and they are formed by the movement of sediment (typically sand) along a shore by a process known as longshore drift OR a small bank of low land projecting into the sea from the shore.
		SANDSPIT2 = A small bank of low land projecting into a lake or other inland body of water from the shore.
		SPIT1 = A small point of land or narrow shoal projecting into a body of water from the shore OR a small bank of low land projecting into the sea from the shore.
		SPIT2 = A small bank of low land projecting into a lake or other inland body of water from the shore.
SPRG	Spring	HOT SPRING[S] = A stream of hot water issuing from the ground OR a naturally heated mineral spring.
		MINERAL SPRING = A spring which contains a noticeable quantity of mineral matter in solution OR a spring of water which has in it a high proportion of naturally occurring mineral salts.
		POOL SPRING = A pool which is naturally replenished by a flow of water from a subterranean spring.
		SPRING = A place at which a flow of water issues naturally from the ground, either continuously or intermittently.
SPUR	Spur	SPUR2 = A minor linear projection off a range, ridge, mountain, hill, tableland or plateau being not more than 2kms in length and decreasing in altitude from the parent feature OR a minor linear projection off an elevated relief feature, less than 2km in length and decreasing in altitude from the parent feature.
STOK	Stock Route	STOCK ROUTE = A route designated for droving stock, with the intent of avoiding vehicular traffic.
STR	Strait	CHANNEL2 = A navigable stretch of water between two landmasses, wider than a strait.
		STRAIT = A narrow passage connecting two larger bodies of water OR a comparatively deep and narrow route affording a passage for a vessel between two landmasses.

SFSP	Surfing Spot	SURF BREAK = Refers to waves of the sea as they break in shallow water or upon the shore. A permanent obstruction such as a reef, bombora, rock or sandbar which causes waves to break thus making conditions conducive to surfing.
		SURFING SPOT = A place where the sport of surfing occurs. A permanent obstruction such as a reef, bombora, rock or sandbar which causes waves to break thus making conditions conducive to surfing.
SWMP	Swamp,Marsh,Morass	COWAL = A small swampy hollow in red-soil country.
		MARSH = A tract of low lying land, flooded at times and generally swampy. In Australia, often the same as swamp OR a tract of land normally saturated with water, having little or no drainage and characterised by a growth of grass or reeds.
		MORASS = A bog or marsh OR a tract of land normally saturated with water, having little or no drainage and characterised by a growth of grass or reeds.
		SALTMARSH = A marsh which at times is flooded by the sea, or an inland marsh in an arid region in which the water contains a high proportion of salt OR a marsh which is sometimes flooded by the sea or which for some other reason has water with a high saline content.
		SWAMP = A tract of low-lying land which is permanently saturated with moisture, and is usually overgrown with vegetation OR a tract of land normally saturated with water, having little or no drainage and characterised by a growth of grass or reeds.
		WETLAND[S] = An area inundated or saturated by surface water or groundwater at a frequency and duration sufficient to support vegetation typical of swamps, marshes, bogs, etc.
TANK	Tank	TANK = A large receptacle or structure for holding water or other liquids, or gas OR an artificial waterhole forming a reservoir for rainwater and adjacent run-off, made by building walls of earth either excavated or conveyed to the site.
ТО	Telegraph Office	TELEGRAPH OFFICE = A building which was purpose built FOR THE sending AND receiving OF telegraph transmissions.
TOWR	Tower	RADIO TOWER: An antenna for the transmission of sound by radio waves to a widely dispersed audience through radio receivers. Or
		A transmission tower for radio broadcasts.
		TELEVISION TOWER: An antenna for the transmission of sound and images by radio waves to a widely dispersed audience through television receivers. For example, MAWSON TELEVISION TOWER. Or
		A transmission tower for television broadcasts.
		TOWER: A structure taller than its diameter; can stand alone or be attached to a larger building. Or
		A high metal tower which carries conductors for the transmission of media broadcasts.
		TRANSMISSION TOWER: Tall structures designed to support antennas for telecommunications and broadcasting, including television. Or
		A high metal tower which carries conductors for the transmission of media broadcasts.
TRK	Track, Trail	BRIDLE PATH = A path fit for the passage of horses, but not motor vehicles.
		TRACK = A way made or beaten by the feet of men or animals; a formed and/or marked walking way OR an un-surfaced way, especially through rough country, for walking, riding or driving.
		TRAIL = A track or path for passage by foot or horse from one point to another; does not include roads or highways OR an un-surfaced way, especially through rough country, for walking, riding or driving.
TREE	Tree	TREE = A prominent lone or marked tree OR a large arboreal specimen, either living or preserved, identified as a cultural object, usually commemorating a historic event associated with it.
DEEP	Trough (Hydro)	TRENCH = A deep ocean trench or valley with steep sides, formed by depresses, usually to several kilometres in depth.
		TROUGH = A narrow, generally more shallow than a trench, depression with in the land surface or ocean bed.
TUNN	Tunnel	TUNNEL = An artificial subterranean passage through a hill, etc. or under a road or river, etc. especially for railway or road OR an enclosed subterranean excavation through high ground or under a body of water to enable road or rail

		traffic to pass the obstruction.
VAL	Valley	AMPHITHEATRE = A basin-shaped hollow, particularly one having steep sides.
		DALE = A wide open valley OR a small open river valley partly enclosed by low hills.
		DELL = A small wooded valley.
		VALE = A valley, usually of a broad, level type OR a long area of lower elevation in an area of elevated relief, bounded by hills or mountains, usually with a river flowing through it, and formed by erosion or by movements in the earth's crust.
		VALLEY = A long narrow depression in the earth's surface, usually with a fairly regular downward slope or a long area of lower elevation in an area of elevated relief, bounded by hills or mountains, usually with a river flowing through it, and formed by erosion or by movements in the earth's crust.
WINE	Vineyards and Wineries	Vineyards and Wineries - buildings or properties which produce wine or a business involved in the production of wine. Typically includes a plantation of grapevines, warehouse, bottling lines, laboratories and large tanks.
PATH	Walk Trail, Path	PATH = A way beaten or trodden by the feet of men or beasts; a course or track or;
		a way, paved or unpaved, for walking.
		TRAIL = A tail set aside for walking.
		WALK = A path set aside for walking.
WPL	Water Pipeline	CONDUIT = A large diameter pipeline FOR conveying liquids.
		WATER PIPELINE = A pipeline FOR THE conveyance OF water.
STRM	Watercourse	A natural or artificial channel through which water flows, or
		A stream, creek, brook, rill, ribulet, runnel, streamlet, run or river, or
		A channel, bed or route along which water flows, or
		A Tidal river, tidal stream, tidewater river, tidewater stream
WRFL	Waterfall	CASCADE = A waterfall over a set of steep rocks, or a series of small waterfalls.
		CATARACT = A waterfall usually of considerable size in both flow and height.
		FALL[S] = A perpendicular or very steep descent of water in the course of a stream OR a sudden steep descent of water over a natural step in the bed of a stream.
		RAPID[S] = A portion of a stream where it descends rapidly, without a break in the slope of the bed sufficient to form a waterfall.
		WATERFALL = A sudden steep descent of water over a natural step in the bed of a stream.
WTRH	Waterhole	BILLABONG = A river branch that forms a backwater or stagnant pool OR a waterhole in a stream or in an anabranch, which dries up outside the rainy season.
		HOLE = A natural hole or hollow containing water, especially one in the dry bed of an intermittent river.
		LAGOON2 = A small body of open fresh water, smaller than a lake, possibly appearing only seasonally.
		OXBOW = A lake formed when a meandering river, having bent in an almost a complete circle, cuts across the narrow neck of the land between the two stretches, and leaves a backwater; silt is gradually deposited by the river at the entrances to this backwater, until it finally becomes a lake OR a small bow-shaped lake, as a remnant of a former meander of a river after the river has straightened its course by cutting through the neck of the meander.
		POND2 = A small body of still water in a natural hollow.
		WASHPOOL = A natural pool in a stream in which sheep are washed before shearing.
		WATER = Large pools of water in arid regions, usually permanent and not normally located in a watercourse.
		WATER FEATURE = A feature within water.

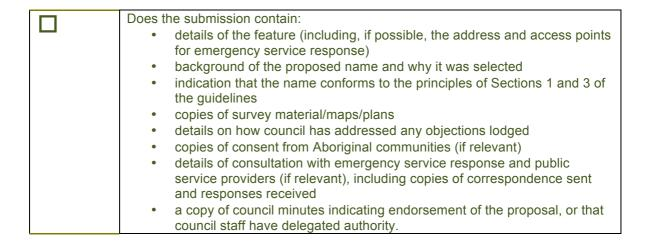
		containing water, especially one in the dry bed of an intermittent river.
WBRG	Weighbridge	A weighbridge is a large set of scales, usually mounted permanently on a concrete foundation that is used to weigh entire vehicles and their contents.
		By weighing the vehicle both empty and when loaded, the load carried by the vehicle can be calculated.
WELL	ARTESIAN WELL = A type of well in which the water is forced to the surface by hydrostatic pressure.	
		WELL1 = A hole drilled into the ground to extract oil or gas.
		WELL2 = A natural spring or small pool fed by a spring or soak and sometimes improved by Aborigines OR a hole or pit dug in the ground to obtain water, often lined with stone OR a hole or pit dug or drilled into the ground to extract water.
WHRF	Wharf	WHARF = A platform, contiguous to and more or less parallel with the shoreline, alongside of which ships may be secured for loading or unloading cargo or passengers OR a platform, such as a jetty, pier or quay, alongside of which ships may be secured for loading or unloading cargo or passengers.
WRCK	Wreck	AIRCRAFT WRECKAGE = The remnants of a crashed aircraft such as a plane or helicopter.
		WRECK = The ruined remains of a stranded or sunken vessel, which has been rendered useless OR the ruined remains of a sunken vessel.
YD	Yard	PADDOCK = A piece of land, especially on used for pasture or tillage OR a tract of land, fenced or otherwise marked off, used for rural production.
		STOCKYARD = An enclosure forming a pen for livestock etc., a stockyard OR an enclosure for the temporary keeping of livestock, such as horses, sheep or cattle.
		YARD = An enclosure forming a pen for livestock etc., a stockyard OR an enclosure for the temporary keeping of livestock, such as horses, sheep or cattle.

Appendix 3B:

Topographic feature naming checklist

The following checklist will help ensure naming proposals have followed the necessary processes and complied with the required policies as shown in *Sections 1* and 3 of the *Policies and Standards for Geographical Naming in Western Australia*.

Is the feature of greater than local significance (e.g. located in more than two local governments; in a tourist precinct or major city centre)? Does advice need to be sought from Landgate before proceeding with the submission?				
Does the submission name conform to the policies in Section 1?				
	Yes	No	N/A	
Language	ī	ī	ī	
Recognising the public interest	i	i	i	
Ensuring public safety	i	i	i	
Cardinal indicators/prefixes/suffixes avoided	i	i	i	
Assigning the complete extent to the feature	i	i	i	
Correct use of commemorative names	i	i	i	
Name is not discriminatory	i	i	i	
Recognition and use of Aboriginal names	i	i	i	
Dual naming	i	i	i	
Consultation with the public	i	i	i	
Provided evidence of objections	i	i	i	
Is the 'feature class' used in the name compliant with the classes for Western Australia?	ne approv	ed list of	feature	
Is the feature situated on land administered by another government agency? Is the land privately owned or part of a commercial area? Has consultation with these groups been undertaken? (See Section 9)				
If the naming submission originally came from a membinclude sufficient background information on why the nation (See Section 9)				
If the naming proposal comes from a local government and relates to the local area, has consultation with relevant interest groups such as historical societies and community groups been undertaken? (See Section 9)				
Is the name of Aboriginal origin? If so, have the relevant consulted and provided their consent (See Sections 7 a		nal group:	s been	
Have the policies been complied with? If not, is consult emergency service response and other service provide		iired with		
Have the relevant residents, ratepayers and businesse	s been co	nsulted?		
Have objections received during public consultation be	en addres	sed?		
Has a report on the naming proposal been discussed a councillors prior to lodgement with Landgate? OR If a delegation of authority has been used, have details	_	-		
officially provided to Landgate?	or tile ren	C Faire Offi	JOI DOON	



Appendix 4A:

Locality naming and boundary checklist

The following checklist will help ensure naming proposals have followed the necessary processes and complied with the required policies as shown in Sections 1 and 4 of the Policies and Standards for Geographical Naming in Western Australia.

	As localities are considered to be of greater than local significance has advice been sought from Landgate before proceeding with the submission?					
	Does the submission name conform to the policies in	nission name conform to the policies in Section 1?				
_		Yes	No	N/A		
	Language	i	i	i		
	Recognising the public interest	i	i	i		
	Ensuring public safety	i	i	i		
	Cardinal indicators/prefixes/suffixes avoided	i	i	i		
	Assigning the complete extent to the feature	i	i	i		
	Correct use of commemorative names	i	i	i		
	Name is not discriminatory	i	i	i		
	Recognition and use of Aboriginal names	i	i	i		
	Dual naming	i	i	i		
	Consultation with the public	i	i	i		
	Provided evidence of objections	i	i	i		
	If this is an approval request for a new locality, does the lot and size requirements?	ne area me	et the ne	cessary		
	Is the locality situated on land administered by another government agency? Is the land privately owned or part of a commercial area? Has consultation with these groups been undertaken? (See Section 9)					
	If the naming submission originally came from a member of the public, does it include sufficient background information on why the name and/or boundary change would be appropriate? (See Section 9)					
	If the naming proposal comes from a local government and relates to the local area, has consultation with relevant interest groups such as historical societies and community groups been undertaken? (See Section 9)					
	Is the name of Aboriginal origin? If so, have the releval consulted and provided their consent (See Sections 7		nal group	s been		
	Have the policies been complied with? If not, is consultation required with emergency service response and other service providers?					
	Have the relevant residents, ratepayers and businesses been consulted?					
	Have objections received during public consultation be	een addres	sed?			
	Has a report on the naming proposal been discussed councillors prior to lodgement with Landgate? OR If a delegation of authority has been used, have detail		•			
	officially provided to Landgate?					

Does the submission contain: details of the locality background of the proposed name and why it was selected indication that the name conforms to the principles of Sections 1 and 4 of the guidelines copies of survey material/maps/plans
 copies of consent from Aboriginal communities (if relevant) details of consultation with emergency service response and public service providers (if relevant), including copies of correspondence sent and responses received a copy of council minutes indicating endorsement of the proposal, or that council staff have delegated authority

Appendix 5A: Local park and recreational reserve naming worksheet

The following checklist will help ensure naming proposals have followed the necessary processes and complied with the required policies as shown in Sections 1 and 5 of the Policies and standards for geographical naming in Western Australia.

	Is the local park or recreation reserve of greater than local significance? Does advice need to be sought from Landgate before proceeding with the submission?				
П	Does the submission name conform to the policies in Section 1?				
_		Yes	No	N/A	
	Language	i	ī	i	
	Recognising the public interest	i	i	i	
	Ensuring public safety	i	i	i	
	Cardinal indicators/prefixes/suffixes avoided	i	i	i	
	Assigning the complete extent to the feature	i	i	i	
	Correct use of commemorative names	i	i	i	
	Name is not discriminatory	i	i	i	
	Recognition and use of Aboriginal names	i	i	i	
	Dual naming	i	i	i	
	Consultation with the public	i	i	i	
	Provided evidence of objections	i	i	i	
	If this is an approval request for a new local park or recafter an adjoining street or is it a unique name?	creation re	serve, is	it named	
	Is the local park or recreation reserve situated on land administered by another government agency? Is it on land that is privately owned or part of a commercial area? Has consultation with these groups been undertaken? (See Section 9)				
	If the naming submission originally came from a membinclude sufficient background information on why the n change would be appropriate? (See Section 9)				
	If the naming proposal comes from a local government and relates to the local area, has consultation with relevant interest groups such as historical societies and community groups been undertaken? (See Section 9)				
	Is the name of Aboriginal origin? If so, have the releval consulted and provided their consent (See Sections 7		nal group:	s been	
	Have the policies been complied with? If not, is consult emergency service response and other service provide		uired with		
	Have the relevant residents, ratepayers and businesse	s been co	nsulted?		
	Have objections received during public consultation be	en addres	sed?		
	Has a report on the naming proposal been discussed a councillors prior to lodgement with Landgate? OR If a delegation of authority has been used, have details		-		
	officially provided to Landgate?				

Does the submission contain:
 Does the submission contain: details of the local park or recreation reserve (including, if possible, the address and access points for emergency service response) background of the proposed name and why it was selected indication that the name conforms to the principles of Sections 1 and 5 of the guidelines copies of survey material/maps/plans details on how council has addressed any objections lodged copies of consent from Aboriginal communities (if relevant) details of consultation with emergency service response and public service providers (if relevant), including copies of correspondence sent and responses received a copy of council minutes indicating endorsement of the proposal, or that
council staff have delegated authority

Appendix 6A:

Administrative boundary feature classes suitable for use in Western Australia

The following table is a list of feature classes suitable for use within Western Australia for administrative boundary naming.

Feature Class Abbreviation	Feature Class	Description
AA	Agricultural Area	The area taken up by arable land, permanent pasture and meadow, land used for permanent crops and kitchen gardens
ABF	Administrative Boundary Feature	A limit or border of a geographic area under the jurisdiction of some governmental or managerial entity.
DCA	Development Control Area	The Development Control Areas include the waters of rivers and adjoining parks and recreation reservations of specific areas to protect, regulate and control development in these areas.
DI	District	A division of an area for administrative purposes.
ELEC	Electoral Boundary	An electoral boundary (also known as a constituency, riding, ward, division, district, electoral area or electorate) is a distinct territorial subdivision for holding a separate election for one or more seats in a legislative body. Generally, only voters who reside within the geographical bounds of an electoral district (constituents) are permitted to vote in an election held there.
LAD	Legislative Assembly District	A district used to determine the geographical bounds of a legislative assembly district (constituents) are permitted to vote in an election held there. The Legislative Assembly is the lower chamber of the bicameral state legislatures in some Commonwealth countries, such as Australia
LCD	Legislative Council District	Western Australia has been divided into six regions for electing the Legislative Council, three regions in Perth and three covering the rest of the state.
LDIS	Land District	Western Australia is divided into five land divisions which are divided into officially gazetted land districts (for cadastral purposes), which are then further divided into numbered locations.
LDIV	Land Division	There are five land divisions in Western Australia, as specified in Schedule 1 of the Land Administration Act 1997: Eastern Land Division; Eucla Land Division; Kimberley Land Division; North-West Land Division; South-West Land Division.
LGA	Local Government Authority	That part of the state which deals mainly with such matters as concern the inhabitants of a particular district or place, and which it is thought desirable should be administered by local authorities, subordinate to the central government.
LGAT	Local Govt Town	Land that was declared to be a townsite under the Local Government Act.
LGAW	Local Govt Ward Boundary	A ward is a subdivision of a municipality. In Western Australia they are an electoral district within a municipality used in local politics.
MHA	Marine & Harbour Area	Bounded areas created under the Marine and Harbours Act.
MMA	Marine Management Area	The reservation of an area for the purpose of managing and protecting the marine environment so that it may be used for conservation, recreational, scientific and commercial purposes.
		Commercial purposes includes-aquaculture, commercial fishing and pearling activity; mining, within the meaning of the Mining Act 1978; seismic surveys and exploratory drilling for petroleum; and production of petroleum and associated activities.
MNR	Marine Nature Reserve	The reservation of a marine nature reserve for the conservation and restoration of the natural environment; the protection, care and study of indigenous flora and fauna; and the preservation of any feature of archaeological, historic or scientific interest.
MPAR	Marine Park	The reservation of an area for the purpose of allowing only that level of recreational and commercial activity which is consistent with the proper conservation and restoration of the natural environment, the protection of indigenous flora and fauna and the preservation of any feature of archaeological, historic or scientific interest.
NP	National Park	A tract of land declared public property by a national government with a view to its preservation and development for purposes of recreation and culture.
PA	Port Authority	Most ports are managed by port authorities with different levels of state control. These are mostly separate bodies that run the port on behalf of government,

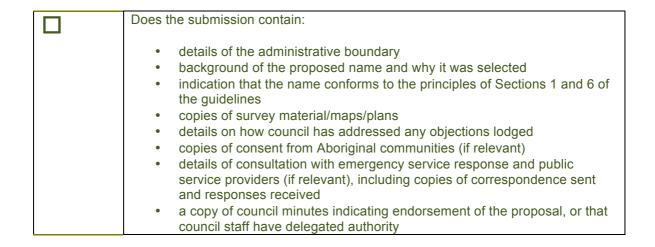
		being responsible for port management and governance.
RIVR	River Reserve	That area reserved under the Metropolitan Region Scheme (MRS) for waterways.
RPA	Riverpark Area	Areas managed by the Swan River Trust comprising waterways, land adjoining those identified waters excluding freehold land in private ownership.
SA	Suburban Area	An area which has been developed for residential use located outside of a 'city' area.
SFST	State Forest	Forest areas protected by state laws and acts.
STAT	State	A state is the bounded area which is administered by a government, a country subdivision in a federal form of government which shares political jurisdiction with a federal or national government.
		There are six states in Australia: New South Wales (NSW), Queensland (Qld), South Australia (SA), Tasmania (Tas.), Victoria (Vic.) and Western Australia (WA).
		There are ten Australian territories outside the borders of the states. two mainland territories, Australian Capital Territory (ACT) and Northern Territory (NT) and one offshore territory, Norfolk Island, which have been granted a limited right of self-government by the Australian Government.
		Seven territories are governed only by Commonwealth law, usually through an Australian Government-appointed Administrator. They are: Ashmore and Cartier Islands; Australian Antarctic Territory; Christmas Island; Cocos (Keeling) Islands; Coral Sea Islands; Jervis Bay Territory; Territory of Heard Island and McDonald Islands.
TNST	Townsite	Gazetted townsites as created under the Land Administration Act.
WCA	Water Control Area	Water Control Area's as defined by the Department of Water.
WCT	Water Catchment Area	Water Catchment Area's as defined by the Department of Water.

Appendix 6B:

Administrative boundary naming worksheet

The following checklist will help ensure naming proposals have followed the necessary processes and complied with the required policies as shown in Sections 1 and 6 of the Policies and Standards for Geographical Naming in Western Australia.

	As administrative boundaries are considered to be of greater than local significance has advice been sought from Landgate before proceeding with the submission?			
П	Does the submission name conform to the policies in Section 1?			
_	Yes No N/A			
	Language			
	Recognising the public interest			
	Ensuring public safety			
	Cardinal indicators/prefixes/suffixes avoided			
	Assigning the complete extent to the feature			
	Correct use of commemorative names			
	Name is not discriminatory			
	Recognition and use of Aboriginal names			
	Dual naming			
	Consultation with the public			
	Provided evidence of objections			
	·			
ш	If this is an approval request for a new administrative boundary, does the area meet the necessary lot and size requirements?			
	Is the administrative boundary situated on land administered by another government agency? Is it situated on land that is privately owned or part of a commercial area? Has consultation with these groups been undertaken? (See Section 9)			
	If the naming submission originally came from a member of the public, does it include sufficient background information on why the name and/or boundary change would be appropriate? (See Section 9)			
	If the naming proposal comes from a local government and relates to the local area, has consultation with relevant interest groups such as historical societies and community groups been undertaken? (See Section 9)			
	Is the name of Aboriginal origin? If so, have the relevant Aboriginal groups been consulted and provided their consent (See Sections 7 and 9)			
	Have the relevant policies been complied with? If not, is consultation required with emergency service response and other service providers?			
	Have the relevant residents, ratepayers and businesses been consulted?			
	Have objections received during public consultation been addressed?			
	Has a report on the naming proposal been discussed and signed off by all councillors prior to lodgement with Landgate? OR			
	If a delegation of authority has been used, have details of the relevant officer been officially provided to Landgate?			



Appendix 7A:

Other policy documents relating to Aboriginal and dual naming

The following table is a list other relevant policy documents regarding the application of Aboriginal or dual names to features within Western Australia.

Document title	Author / Source
	Committee for Geographical Names in Australasia (ICSM)
	Permanent Committee on Place Names (PCPN)

Appendix 7B:Aboriginal and dual naming worksheet

The following checklist will help ensure naming proposals have followed the necessary processes and complied with the required policies as shown in Sections 1, 3 and 7 of the Policies and Standards for Geographical Naming in Western Australia.

	Is the feature of greater than local significance (e.g. located in more than two local governments, in a tourist precinct or major city centre)? Does advice need to be sought from Landgate before proceeding with the submission?				
	Does the submission name conform to the policies in Section 1?				
_		Yes	No	N/A	
	Language				
	Recognising the public interest				
	Ensuring public safety				
	Cardinal indicators/prefixes/suffixes avoided				
	Assigning the complete extent to the feature				
	Correct use of commemorative names				
	Name is not discriminatory				
	Recognition and use of Aboriginal names				
	Dual naming				
	Consultation with the public				
	Provided evidence of objections	i	i	:	
	Is the 'feature class' used in the name compliant with the approved list of feature classes for Western Australia?				
	Is the feature situated on land administered by another government agency? Is it situated on land that is privately owned or part of a commercial area? Has consultation with these groups been undertaken? (See Section 9)				
	If the naming submission originally came from a member of the public, does it include sufficient background information on why the name would be appropriate? (See Section 9)				
	If the naming proposal comes from a local government and relates to the local area, has consultation with relevant interest groups such as historical societies and community groups been undertaken? (See Section 9)				
	Have the relevant Aboriginal groups been consulted an (See Sections 7 and 9)	d provide	d their co	onsent?	
	Have the relevant policies been complied with? If not, is emergency service response and other service provide		ation requ	ired with	
	Have the relevant residents, ratepayers and businesses	s been co	nsulted?		
	Have objections received during public consultation bee	en addres	sed?		
	Has a report on the naming proposal been discussed a councillors prior to lodgement with Landgate? OR		-		
	If a delegation of authority has been used, have details officially provided to Landgate?	of the rel	evant offi	cer been	

	Does the submission contain:
-	 details of the feature (including, if possible, the address and access points
	for emergency service response)
	 background of the proposed name and why it was selected
	 indication that the name conforms to the principles of Sections 1 and 3 of the guidelines
	copies of survey material/maps/plans
	 details on how council has addressed any objections lodged
	copies of consent from Aboriginal communities
	 details of consultation with emergency service responders and public service providers (if relevant), including copies of correspondence sent and responses received
	 a copy of council minutes indicating endorsement of the proposal, or that council staff have delegated authority

195



1 Midland Square, Midland WA 6056 PO Box 2222, Midland WA 6936

Telephone: +61 (0)8 9273 7373 email: customerservice@landgate.wa.gov.au

				Strategic	Plan Link		Priority Action - Linked to Corporate	
Performance Area	Project Goal	Expected Outcome	Goal	Outcome	Strategy	Action	Business Plan	Quarterly Status
								Some research into management models for community galleries has been undertaken.
								Council approved the formation of the Kalamunda Arts Advisory Committee. Positions on the Advisory Committee have been approved and meetings commenced. It has been
								clarified that the Advisory Committee will assist with the investigation of alternative management models. The first meeting took place in February 2018. The Committee has
							Investigate alternative management	requested funding for an external operational review to inform their recommendations.
Activated cultural facilities	Auto O Cultura	Review completed, identified	١.		١ ,		models for the Zig Zag Art Gallery tha	the second of the Ti-Ti-Ti-Ti-Ti-Ti-Ti-Ti-Ti-Ti-Ti-Ti-Ti-T
Activated cultural facilities	Arts & Culture	initiatives implemented	1	. 3	2	1/	are community driven.	Management of the Zig Zag Gallery will be a subject for discussion in due course. The 2017/18 Zig Zag Cultural Centre (ZZCC) Business Plan guides the direction and operations of the ZZCC for the current financial year. A key focus area includes the continued
								drive to grow the promotion of Perth Hills as a tourism destination with local members and also collaboratively with Experience Perth, Tourism WA and neighbouring Local
							Develop and annually review a	Governments.
							business plan for the Zig Zag Cultural	
Activated cultural facilities	Community Facilities	Business Plan is developed and	l .		2	1 45	Centre to guide the future direction of the Centre and increase utilisation.	There have been no new volunteers in the last 12 months despite promotion on the City website. A volunteering strategy is being developed through People Services to recruit new volunteers.
Activated cultural facilities	Community Facilities	implemented	1	. 3		15	or the Centre and increase utilisation.	new volunteers. The 2017/18 Business Plan guides the direction and operations of the Kalamunda Performing Arts Centre. Focus areas include the promotion and delivery of a diverse theatre
								program, including Morning Music; purchase of priority theatre equipment; progression of security and safety initiatives.
							Develop and annually review a	
							business plan for the Kalamunda	Recent performances included Menopause the Musical, A Fine Romance and Summer of the Seventeenth Doll, which attracted good attendance numbers. The Morning Music
							Performing Arts Centre to guide the	pre-booking system has been working well with good attendance figures for the first Wednesday of each month.
Activated cultural facilities	Community Facilities	Business Plan is developed and implemented	1 1	2	,	14	direction of the Centre and increase utilisation.	Maintenance works have given the foyer a much needed refresh. CCTV is currently being installed for the safety of patrons and staff.
Activated cultural racinities	Community Facilities	Implemented	<u> </u>			177	delisation.	insulational works have given the royer a mount needed refresh. Cert is currently obling installed for the surety of participations durin.
								The Kalamunda History Village programme for school visits continues to operate at capacity. The term-time bookings are almost at full capacity for the 2018 school year.
		l.,						
Connected to history and		Attendance increased; Community are satisfied with level of service					Promote and provide Kalamunda History Village programs to schools	The City has been successful in its application for funding through the Lotterywest Heritage and Conservation Grants for the Kalamunda History Village locomotive remediation and refurbishment project. Lotterywest has indicated that the 50% requested from has been approved and a report was subsequently approved by Council for the remediation
education	Community Facilities	received	1 1	3	,	19	and the community.	and refunds inherity project. Outcome years has indicated that the store requested from the common time remembers of the location of interest documentation is currently being assessed.
								The 60 day public consultation period commenced on 13 October and closed on 13 December 2017. There were 294 responses received from the consultation which have been
								collated and analysed.
Connected to history and							Monitor and review the Lesmurdie Community and School Library Joint	Outcomes of the consultation were presented to Councillors in February 2018.
education	Lifelong Learning	Agreement review is completed	1 1	1	3	3	Use Agreement.	At the Ordinary Council Meeting 27 March 2018, Council resolved to maintain the current Licence Agreement with Department of Education.
Cadadion	Enclosing Economic	/ greenene review is completed		1			ose rigireement.	The state of the s
							Participate in the Better Beginnings	
Connected to history and		Families with young children are		1			program for Kindergarten and Pre-	This year a total of 2,146 young children and their parents have participated in the Libraries Better Beginnings program. Along with attending Rhymetime and Story time
education	Lifelong Learning	receiving appropriate services	1	. 1	3	4	Primary through local schools.	sessions, children and their families have been linked to Library resources and activities to enhance Literacy Development. The Business and Marketing Plan has been updated for 2017/18, with key focus areas as follows:
								- Review of the Lesmurdie Community and School Library has been completed, with Council endorsing a decision to maintain the current licence agreement with the Department
								of Education.
								- Radio Frequency Identification has been implemented at the Kalamunda Library.
								- Pop Up Libraries have continued throughout the City as means to promote Library Services to our community.
							Develop and annually review a Library	- Early childhood learning opportunities (Rhymetime, Better Beginnings) have been held across all libraries Eservices actively promoted and reviewed.
							Services Business/Marketing Plan to	- Eservices activery prioritized and reviewed Review of Van Delivery Service was completed.
							guide the direction of Library Services	
Connected to history and							and increase utilisation of the	- A variety of school holiday programs have been held at across libraries at the end of each school term.
education	Lifelong Learning	Library Services Plan is delivered	1	. 1	3	1	libraries.	- Themed events and displays as part of Library week, Children's Book Week, National Science Week held across all four Libraries.
							Review every two years before	
							elections all existing management	
							and advisory committees to	
							determine their effectiveness and	All Advisory Committees were reviewed in September 2017.
		Review completed, identified					identify whether there is a need for	
Engaged communities	Community Committees	initiatives implemented	1	. 3	1	9	an improved structure and purpose.	Council endorsed revised Terms of Reference and installed new and existing committees. The City of Kalamunda Community funding Program has two rounds during each financial year.
								The City of Natanionida Community funding Program has two founds during each infancial year.
								In the first round in October 2017, the City received funding applications from 12 sporting and community groups for funding for various projects and fundraising events. Ten of
								the 12 groups received funding totalling \$8,250. The Kalamunda Sports Star Awards received 48 applications for funding support for athletes representing WA or Australia in
								their chosen sport. 37 athletes were funded totalling \$7,580.
								During the March round of funding in 2018, the City received funding applications from 14 sporting and community groups for funding for various projects and fundraising
								Journing the Marter formula or funding in 2018, the Cuty received unioning applications from 14 sports Star Awards received 43 applications for funding to various projects and funding storage levents. Twelve of the 14 groups received funding totalling \$8,010. The Kalamunda Sports Star Awards received 43 applications for funding support for athletes representing WA
							Ensure the effective provision of the	or Australia in their chosen sport. 37 athletes were funded totalling \$9,800.
	Community Group	City sporting clubs have clear					City's Community Funding Program in	
Engaged communities	Sustainability	direction around funding	1	. 3	1	1	accordance with set funding rounds.	In total the City provided funding totalling \$33,640 to community and sporting groups as well as individual athletes over the 17/18 financial year.

				Strategic	Plan Link		Priority Action - Linked to Corporate	
Performance Area	Project Goal	Expected Outcome	Goal		Strategy	Action	Business Plan	Quarterly Status
								The Community Services team continues to meet with, and provide guidance and support to, a wide range of community groups, organisations and individuals to encourage everyone to play their part in creating a thriving, inclusive and welcoming community for Kalamunda.
							Investigate, adopt and implement a	A Connecting Communities 'all ages, all abilities' event was held on 26 April 2018 at Hartfield Park Recreation Centre aimed at encouraging the community to become more active and showcasing the many participation opportunities offered by local sporting and community groups. Over 800 people of all ages came along and participated in a wide range of sporting, arts, music, play, dance and cultural activities. This successful event was the result of cross-departmental working, with seniors, disability, youth, early years, recreation, libraries, public relations and health promotion team input.
	Community Group						policy framework that will clarify provision of City support for existing	The City's community partnership with Act, Belong, Commit was also launched at this event, complementing the information about a positive approach to physical and mental
Engaged communities	Sustainability	Policy is endorsed	1	. 3	1	2	and new community groups.	health and wellbeing.
							Secretary description	Collectively 25 Friends Groups have been supported this period to undertake weed control, plant native species, survey bushland, treat Phytophthora Dieback and attend environmental education workshops. The City assists with guidance and advice, providing labour, materials, training, monitoring, debris collection and disposal and joint funding submissions. This includes around 150 members of the community working towards the Group's Action plan for each year to achieve quality management of our most important environmental assets. Their work covers more than 36 hectares of the City's key natural areas.
Engaged communities	Environmental Partnerships	Volunteers satisfied with their role and level of support received	1	3	1	11	Promote and support local environmental Friends Groups within the City.	The City celebrates the enormous efforts of the Friends Groups with a lunch and thank you at the Hartfield Park Recreation Centre in December, where around 200 volunteers
Engagea communicio	Environmental i artifetsings	and text of support received					the day.	Community Services staff regularly attend the monthly Zig Zag Early Years Partnership (ZZEYP) meetings, for which the Youth Officer also provides administrative and promotional support.
								The City's Early Years Network, the Zig Zag Early Years Partnership, is regarded as one of the most successful in the Metro area. This is further reinforced by the upcoming visit by the Commissioner for Children and Young People to see what lessons can be shared from our network.
								Pop Up Play sessions have been a strong focus in 2018, with four taking place from February to May 2018, with the aim of improving physical outcomes for young children. The February Pop Up Play at High Wycombe attracted almost 300 children and parents. The second in March at Lenihan Nature Playground in Wattle Grove, with the theme of exploring nature, saw over 150 parents, grandparents and children enjoy the wide variety of active play opportunities on offer. The third combined with the City of Kalamunda's Have a Go Hartfield event on Thursday 26 April, where total attendance was 800, mostly families with young children. The final Pop Up Play before the winter break in May, hosted by Walliston Primary School with the theme: Let's Go Wild also attracted around 100 people! The youth team sponsored Kanyana Wildlife's attendance and multiple ZZEYP partners support all of these activities.
Engaged communities	Services for Families with Young Children	Families with young children are receiving appropriate services	1	3	1	3	Maintain relationship with the Early Years Group Network, considering opportunities to advocate and promote initiatives.	A parenting seminar on Screens & the Early Years was another highlight earlier in the year, as well as the service providers' professional development event focussing on local outcomes of the Australian Early Development Census. These outcomes will be further addressed by the partnership as we work with industry professionals to introduce further learning opportunities around the topic of speech development.
Engaged communities	Volunteer Support	Volunteers satisfied with their role and level of support received	1	3	1	14	Ensure each service area using volunteer assistance takes responsibility for managing their volunteers fairly and equitably and recognises them as a valuable sector of the City's workforce.	Superseded by the Active Citizens Strategy.
								There are 4 community exhibitions held each year.
								Lions Club Contemporary Art Awards were held in January 2018. They were open to hobbyists as well as professional artists from the wider community with a prize pool of around \$2,700. Artists are invited to submit work in three categories one of which includes 'Kalamunda Captured'. In the February 2018 award exhibition, 46 artists participated showing 60 works. This is considered to be a large exhibition for the Zig Zag space.
								NAIDOC Week exhibition is open to aspiring and professional artists both indigenous and non-indigenous. Artists are invited to submit recent work reflecting the annual theme. For 2018 it will be 'Because of Her, We Can' celebrating the contribution of women to the culture. The exhibition has run since 2014 attracting indigenous artists such as Sharon Egan, Robyn Hardy, Shelley Paing-Nee, Neroli Blurton, Aurora Abraham and Norma McDonald. Often, multiple family members will contribute works for exhibition. This exhibition is free of fees to the artist. For the 2017/2018 financial year it was held in July 2017.
							Conduct an annual Community Art Exhibition for residents and members of the City's local visual arts	The annual Youth Art exhibition has been presented through varied platforms. First through schools, then open invitation to aspiring artists between 12 and 25, then artists who have completed an arts degree. The overarching approach to this exhibition is that it is driven by the artists with an eye to provide fundamental information to other young aspiring artists about art practice, exhibiting in a professional space and marketing. This opportunity is provided free of fees to the artists. It was held September 2017.
Firm a share what has a	Arts 9 Culture	Community Art Exhibition is					community to provide local artists with the opportunity to gain	Senior Resident Exhibition is held annually during Seniors Week. Artists at all skill levels are invited to submit newly created works. Participating artists are drawn from community groups such as Kalamunda Learning Centre and local arts and crafts groups. A Peoples Prize is announced at the end of the exhibition. This exhibition is free of fees to
Expression through the Arts	Arts & Culture	delivered Local Community Health &	1	3	2	3	exposure. Implement the Local Community	the artist. It was held November 2017. The review of the Community Health Plan was finalised at the end of December 2017. Improvements were made to the plan both in content and readability. The draft
Healthy communities	Community Health	Wellbeing Plan is delivered	1	2	2	2	Health & Wellbeing Plan.	Community Health and Wellbeing Plan will be presented to Council in the coming months for their comment and consideration.

				Strategic			Priority Action - Linked to Corporate	
Performance Area	Project Goal	Expected Outcome	Goal	Outcome	Strategy	Action	Business Plan	Quarterly Status
Healthy communities	Community Health	Local Community Health & Wellbeing Plan is delivered	1	2	2	1	Establish and develop sustainable programs and activities that promote health and wellbeing for all in the City of Kalamunda.	The recreation facilities conduct regular group fitness classes, lifestyle programs, junior programs, active seniors classes and netball competitions each month. Hartfield Park Recreation Centre had a total of 23,548 participants and High Wycombe Community and Recreation Centre had a total of 1,416 participants in programs for the year.
Healthy communities	Recreation Facilities & Spaces	Attendance increased; Community are satisfied with level of service received	1	2	3	7	Ensure maximum utilisation of the City's recreation facilities by providing high quality, affordable activities, programs and support services.	High Wycombe Community and Recreation Centre had 3,847 visits in June 2018 and 56,427 for the year. Hartfield Park Recreation Centre had 8,470 visits in June and 124,842 for the year.
Healthy communities	Recreation Facilities & Spaces	Attendance increased; Community are satisfied with level of service received	1	2	3	10	Oversee the effective management of the Kalamunda Water Park by the contractor, to ensure maximum untilisation of the facility and that the operational budget is maintained.	Belgravia Leisure and Health Group were appointed to manage the Kalamunda Water Park commencing in the 2017/2018 financial year. The season opened in November 2017 with Belgravia introducing some new elements to the park including an inflatable water slide. Attendance figures for the 17/18 financial year increased from 33,785 in 16/17 to 35,328. Kalamunda Water Park monthly reports are reviewed by City Staff and Belgravia Leisure to monitor attendance and financial results against budget.
Healthy communities	Recreation Facilities & Spaces	Rike Plan is delivered	1	2	3	4	Develop and implement the Bike Plan to promote cycling in the City and to increase the number of cyclists using the bicycle network and facilities.	The Bicycle Plan 2017 was endorsed by Council in December 2017 and was released for public comment on 12 February 2018. The results were then reported to Council in June 2018 and the plan has now been adopted. Projects identified in the plan have been included in the 2018/2019 capital works budget.
Healthy communities		Community engagement; Masterplan is completed	1	2	3			The final draft Masterplan has been developed and will be presented to Council at the Ordinary Council Meeting on 24 July. Following endorsement of the draft document, it is anticipated that a period of 40 days public comment will commence.
,		Community engagement;	1				Develop a Masterplan to guide future development of Scott Reserve and	The City received notification on 21 June 2018 that the application for funding through Community Sport and Recreation Facilities Fund to support a Masterplan for Scott Reserve had been successful.
Healthy communities	Recreation Facilities & Spaces	Masterplan is completed Community engagement;	1	2	3	6	consult with user groups. Ensure that the development of all future neighbourhood level parks	The City is currently undertaking the process of engaging a suitable consultant to commence the project. Stage Two of the Ledger Road playground upgrade is now complete. New shade sails and poles were installed in early June 2018. New outdoor gym equipment and mini basketball court is proposed for installation at Lenihan Corner, Wattle Grove in conjunction with the "Living Streams" development in the
Healthy communities	Recreation Facilities & Spaces	Satisfaction with standard of parks Community engagement;	1	2	3	8	considers the needs of families. Plan for priority park and reserve developments in accordance with the community need and the land	2018/2019 financial year.
Healthy communities	Recreation Facilities & Spaces	Satisfaction with standard of parks	1	2	3	11	development process.	Annual reviews of the Community Facilities Plan and the Long Term Financial Plan are undertaken to determine priority park and reserve developments.
Healthy communities	Recreation Facilities & Spaces	Completion of redevelopment project	1	2	3	1	Design and implement the redevelopment of Woodlupine Brook including Lot 35 (348) Hale Road.	Design approval received from both the Water Corporation and the Department of Water. Stage 2 "Living Stream" works (including Lot 35) nearing completion, with Practical Completion scheduled for late July 2018, weather permitting. Stage 2 "Plant Supply/Delivery" completed. Stage 3 "Plant Supply/Delivery" tender advertising placed on hold until July/August 2019. Stage 3 "Living Stream" detailed design to be finalised pending outcome of Acid Sulphate Soils investigation to be commissioned/completed in July 2018, noting that tender advertising has been placed on hold until September 2019 due to acquisition of land relating to two lots located within the Stage 3 alignment still needing to be finalised.
Healthy communities	Recreation Facilities & Spaces	Implemented Trails Loop projects	1	2	3	12	Progress relevant approvals and secure external funding opportunities for the Perth Hills Trails Loop Masterplan.	Trail locations and detailed designs for stage one of the Kalamunda Loop Trail from Kalamunda to Pickering Brook have been completed. The Kalamunda Mountain Bike Collective (KMBC) submitted a funding application to Lotterywest to assist with trail development costs. Unfortunately due to new grant criteria the funding application was unsuccessful. City Officers are now working with the KMBC to progress stage one with their increased in-kind and cash contributions. A State Government Trails Reference group have also commenced engaging with key stakeholders and approval authorities to progress the development of stage two of the trail loop project.
Healthy communities	Recreation Facilities & Spaces			2	2		Implement Ray Owen Masterplan subject to securing a suitable funding source.	A consultant has completed the Court Redevelopment Review for Ray Owen Sports Centre. The report is to be considered by Council at the Ordinary Council Meeting in July. A revised concept design for the Car Park, taking into consideration feedback received from reserve stakeholders, is anticipated to be ready for consideration in August 2018.
nearing communities	necreation racilities & Spaces	iviasterpian is denvered	1		3	9	Source.	A revised concept design for the Call Park, taking into consideration received from reserve stakeholders, is anticipated to be ready for consideration in August 2018.
Healthy communities	Recreation Facilities & Spaces	Parks Asset Management Plan is delivered	1	2	3	2	Develop a Parks Asset Management Plan to guide future development and maintenance programs for the City.	The Parks Asset Management Plan was completed and accepted by Council in August 2018. The next phase of work in this area will involve creating maintenance strategies during 2018/2019.

Performance Area Project Goal Expected Outcome Goal Outcome Strategic Plan Link Goal Outcome Strategy Action Project Goal Outcome Strategy Action Strategy Act	Term Financial Plan includes paths already identified
A draft policy has been created, and new criteria for have been set up for identifying and assessing paths. The current Long Ter from the early work. Policy is endorsed and annual Healthy communities Recreation Facilities & Spaces Recreation Facilities & Spaces Inclusive connected A ged Care and Disability A draft policy has been created, and new criteria for have been set up for identifying and assessing paths. The current Long Ter from the early work. The finalisation of the plan has been deferred due to work on the asset valuations and asset management plans. The Pathways September 2018. Advocate and monitor trends in aged care to attract funding for increased housing, aged care places and service	Term Financial Plan includes paths already identified
Policy is endorsed and annual Healthy communities Recreation Facilities & Spaces Recreation F	reministrative medacs patris arready racritimed
Healthy communities Recreation Facilities & Spaces program is delivered 1 2 3 3 implementation of new pathways. September 2018. Advocate and monitor trends in aged care to attract funding for increased housing, aged care places and service	
Healthy communities Recreation Facilities & Spaces program is delivered 1 2 3 3 implementation of new pathways. September 2018. Advocate and monitor trends in aged care to attract funding for increased housing, aged care places and service	
Advocate and monitor trends in aged care to attract funding for increased housing, aged care places and service	ays Expansion Plan will be reported to Council in
Implemented Aged Care Strategy and advocacy for development of housing, aged care places and service	
Inclusive connected Aged Care and Disability and advocacy for development of housing, aged care places and service	
communities Services Services	
	Council via the Aged Care Committee.
Council adopted an Age Friendly Strategy and Action Plan in September 2017, replacing the previous Positive Ageing Plan as th	the City's primary guiding document for older
people.	
Extensive community consultation shaped the direction of the plan which focusses new activity in four key areas: Transportati	ation, Housing, Social Participation and
Communication & Information. This is in addition to maintaining existing activities and programs.	
Since then an activity schedule has been developed to progress these key areas in 2018, with some already underway or comp	
• The Age Friendly Strategy and Action Plan is available online and in hard copy, as is the now updated Seniors Information Dir	
Information sessions commenced in March with Living Well and Rightsizing in Retirement, followed by Laughter Yoga (May):	y) attended by 90 participants, and Decluttering and
Plastic free living (June).	
Intergenerational activities are also planned from June, starting with young people sharing their skills with older techno (pho	hone, tablet, laptop etc.) gadget users, then later in
the year we will be capturing memories and dreams from young and old.	
New for 2018 was a mature age job seekers focus to the Kalamunda Careers Expo with Council of the Ageing represented an	and a presentation by Greg Mitchell tailored to this
age group. Feedback was very positive from those attending, though numbers not as high as anticipated.	
The street white and sould be a provided by a provided by a sould be be a provided by a sould be a sould be be a provided by a sould be a sou	
The aging population and people with disability are receiving Inclusive connected Aged Care and Disability Aged Care and Disability The aging population and people with disability are receiving Resource, deliver and regularly The development of the Age Friendly Communities Plan was made possible by a grant from the Department of Communities, a with disability are receiving The Plan will be implemented over a period of four years from 2017-2021 and although the City applied to the Department of	
Inclusive connected Aged Care and Disability with disability are receiving appropriate services appropriate servic	or communities for a further grant towards
Communities Services appropriate services 1 1 1 4 review use Positive Aging Plan (PAP). Implementation, it was unsuccession. Actions were developed against the strategies identified in the endorsed DAIP 2017-2022.	
Actions were developed against the strategies identified in the endorsed DAIP 2017-2022.	
These initiatives will build on existing activities, such as an Accessible Business program and an environmental volunteering pr	project with students from Valamunda Education
Support Senior Simon, as well easing professional and introduction of new necessach as Connecting Communities, an 'all ages - all abilities' ever	
Jacptonity alms to strong variety and to help build an inclusive community.	ent in April 2018, attended by around 800 people. All
activity ains to improve accessioning in the city and to neep band an inclusive community.	
An Accessible Business Toolkit has been developed and was formally launched on 15 March 2018 at a Business Breakfast hoste	sted by the City. This initiative will continue to grow
as new resources become available. Raising awareness in the business, and wider community, of how to make everyone feel w	
Disability Awareness Week in December each year.	
The aging population and people Disability Access & Inclusion Plan	
Inclusive connected Aged Care and Disability with disability are receiving (DAIP) is funded and implemented Administrative support continues to be provided to the City's Disability are receiving	of a number of other disability related networks in the
communities Services appropriate services 1 1 1 1 2 annually. metro area.	
The aging population and people	
with disability are receiving	
appropriate services; External funding for PAP & DAIP	
Inclusive connected Aged Care and Disability Disability Access and Inclusion Plan actions is monitored and all grants	
communities Services is delivered 1 1 1 1 7 available are sought after. Funding sources are constantly being monitored e.g. Department of Communities, Lotterywest, State and Federal Government	
The City currently holds a number of culturally diverse and inclusive community events, with collaborations across various por	ortfolios, with youth, seniors, libraries, environment
and other business units.	
The City of Kalamunda Libraries are running free English Conversation classes.	
Provide culturally diverse and Corymbia Festival has a multicultural theme.	
inclusive community events that Recent Food trucks event in High Wycombe had a multicultural food component.	
Inclusive connected Attendance at events increased, enable greater involvement from Seniors Week programme has been finalised for November 2017.	
communities Cultural Diversity greater community engagement 1 1 2 7 people of all cultural backgrounds. A series of inclusive movie nights will be held over Summer 2017/2018.	
An allocation was included in the 2017/18 budget to support the development of a Reconciliation Action Plan (RAP) and a proj	roject plan was developed. As specialised
consultation is essential to the development of the City's first RAP, an external consultant is leading on this project.	
	ad the constitue of the DAD
Project activity will comprise: desk research/review of documents; staff training; community and stakeholder consultation and	nd the writing of the KAP.
Inclusive connected Reconciliation Action Plan is Develop, resource and deliver the The project schedule aims for a completion date of December 2018. Specific community conversations are now underway and	nd internal stakeholder group training in
Inclusive Communities Reconciliation Reconciliation delivered 1 1 1 2 4 Reconciliation Action Plan. Reconciliation Scheduled for 4 July with our consultants.	na mema stakenoluer group training in
processing of the processing o	

				Strategic F	Plan Link		Priority Action - Linked to Corporate	
Performance Area	Project Goal	Expected Outcome	Goal	Outcome	Strategy	Action	Business Plan	Quarterly Status
								The Youth Officer continues to provide administrative support for the Coordination Group of the Zig Zag Early Years Partnership (ZZEYP).
								A two year Action Plan (2016-2018) was developed in consultation with the ZZEYP and excellent progress has been made, prompting an early review in June 2018 to develop
							Develor receives and deliver also	new actions and targets for 2018-2020.
							Develop, resource and deliver a plan to establish support networks in the	Activities this year have included 4 Pop Up Play sessions, a Screens and the Early Years parenting seminar and a professional development session for service providers based
							community to enable families with	around the local findings of the Australian Early Development Census.
Inclusive connected	Services for Families with	Families with young children are			2	,	young children to be socially	The City of the Control of the Contr
communities	Young Children	receiving appropriate services	1	1		3	connected.	The City also continues to provide financial support to Child Health Centres in Kalamunda, High Wycombe and Forrestfield.
								The Youth Plan guides youth services, events and programmes over the next five years and focuses on four areas: participation, wellbeing, communication and organisation -
								with strategies, actions, timeframes and measures developed for each.
								The 2018 youth program is now well underway, with the latest events being an Eco Festival, planned and implemented by a team of local young people, to celebrate WA Youth
								Week in mid April and the Careers Expo with over 600 students in May. New for this year is the development of a Youth Advisory Council which includes an outdoor team
							Coordinate and/or implement	building day in Bickley and a range of intergenerational 'all ages, all abilities' activity in partnership with the Senior and Disability Officer.
							consultation-based programs,	Throughout Terms 1 & 2, continuous engagement continues to flourish with regular skate clinics at Forrestfield and High Wycombe Skate Parks (and in the school holidays at
Inclusive connected							activities and initiatives related to the	Kalamunda Skate Park). The youth team's Facebook page: The Influence contains more detailed information about upcoming events and opportunities and ensures we keep in
communities	Youth Services	Youth Plan is delivered	1	1	2	2	Youth Plan.	regular contact with the youth community.
							Undertake an annual service review	The City Rangers currently have 5 full-time and 2 casual officers.
		Community are satisfied with level					of capacity and procedures to ensure a well-resourced and accountable	The casual officers work on alternate weekends to support the permanent staff. This provides two officers each weekend, making it safer to impound and release animals plus
Safe and secure communities	Community Safety	of service received	1	2	1	17	Ranger service for the community.	attend to urgent business matters, for example dog attacks.
C-fditi	Community Coffee	Community are satisfied with level				١.,	Deliver an effective graffiti	
Safe and secure communities	Community Sarety	of service received	1	2	1	4	management plan for the City. Investigate and implement options	This is an ongoing program throughout the year, which targets known hot spots as priority areas. Control of graffiti is being accommodated within current resources.
							for a community safety education and	
Safe and secure communities	Community Safaty	Community are satisfied with level of service received		ا	1	11	awareness raising initiative for the City.	Positions were advertised to fill four vacancies on the Community Safety and Crime Prevention Advisory Committee. Recommendations for the final appointment of the four positions will be brought to Council in June.
Sale and secure communities	Community safety	or service received	1		1	- 11	City.	positions will be prought to council in June.
							Undertake an annual service review of capacity and procedures to ensure	
		Community are satisfied with level					a well-resourced and accountable	Statistics are being collected throughout the year to allow for the capacity of the health program to be effectively monitored. The program is currently reaching its KPIs, however
Safe and secure communities	Community Safety	of service received	1	2	1	16	Health service for the community.	there are a number of changes in legislation planned for the coming 18 months which may impact the capacity of the team.
								The services of a certified playground assessor are employed to undertake inspections of all of the City's playground facilities on an annual basis. The playgrounds are checked
								for operational compliance and condition, and minor repairs and servicing are completed within a month of the inspection. The data collated from each inspection assists with
								developing a renewal program and proposing improvements to meet up to date standards for component provision and to improve the usability of a playground.
		Regular inspection program is					Undertake playground safety	There are currently 65 standard playgrounds of various styles and sizes in the City of Kalamunda. Every five years each playground is assessed in detail against Australian
Safe and secure communities	Community Safety	delivered	1	2	1	21	compliance and condition audits.	standards for safety and construction. This informs the ten year replacement program priorities.
								The 2017-2018 annual powerline and traffic clearance vegetation pruning program was completed prior to the summer fire ban season beginning December 2017. This allows machinery to operate in the vicinity of powerlines without risk of causing canopy and pole top fires or electrocution to operators. This contracted work addresses around 11,000
								trees per year.
								Further to this scheduled work, the City responds to pedestrian and vehicle sight line or overhanging vegetation pruning requirements. This year has seen excessive growth and fruit weighting as a result of the warm wet weather throughout our summer and winter seasons in particular. Where excessive growth of some species has resulted in non-
								compliance with powerline and traffic sightline clearances, the City has utilised annual contractors to complete a second service for the year, undertaken in stages throughout
								summer and in preparation for winter storm damage.
								Western Power undertake inspections and issue work notices to the City for powerline clearance tree pruning or tree removal works on an ad hoc basis. In 2017-2018 the
								frequency of the inspections and notices varied and increased from previous years, which is likely to have been in response to the prevailing weather conditions causing
Safe and secure communities	Community Safety	Regular maintenance program is delivered		,	1	20	Maintain clearances to power lines, vehicles and pedestrians.	excessive seasonal growth. The City is required to undertake the works in compliance with the 30 day, 60 day or 90 day work notices. Variations in budget expenditure for this high risk activity need to be carefully managed against available allocations.
Sale and secure communities	Community Safety	uenvereu	1	2	1	20	vernicies and pedestrians.	Inigit has octivity need to be calciumy managed against available and dituditoris.
							Undertake Road Safety Audits at key	
Safe and secure communities	Community Safety	Road Safety Audits completed, improvement in traffic safety	1	2	1		locations where traffic management issues have been identified.	Road Safety Audits are only undertaken when a significant change in road design has happened. An RSA will be arranged for Williams / Railway and Elizabeth / Railway Road intersections.
Sare and secure communities	Community Salety	improvement in traine safety	1	2	1	3	Provide adequate resources to ensure	INC. SCHOOL
							the City is well prepared for a disaster	
Safe and secure communities	Emergency Management	Fire Mitigation Program is delivered and budget allocated	,	,	1	10	or danger that may confront its community.	The City continues to fund the DFES Community Emergency Manager officer and has a service unit dealing with Emergency Management.
Sare and Secure Communities	Lemeracine y management	Jana Budget anotated	1 1		1	10	community.	The exty somewhat the original transferred manager orner and no service unit dealing with Linesgenicy management.

				Strategic I	Plan Link		Priority Action - Linked to Corporate	
Performance Area	Project Goal	Expected Outcome	Goal	Outcome	Strategy	Action	Business Plan	Quarterly Status
							Coordinate and support the ongoing	Local Emergency Management Committee and Recovery Groups meet regularly as required under legislation. The committee has been well attended.
Safe and secure communities	Emorgonsy Managament	Regular meetings are held		2		0	function of the Local Emergency Management Committee.	Efforts are being made to revive the committee. This will allow for more proactive planning to come out of the Local Emergency Management Committee.
Sare and secure communities	Етпегденсу манадетент	Regular meetings are neid	1		1	9	Management Committee.	Errors are being made to revive the committee. This will allow for more proactive planning to come out or the Local Emergency Management Committee.
							Local Emergency Management	Meetings have been well attended. Terms of reference for the Local Emergency Management Committee are being reviewed to improve the outcomes for the committee's
Safe and secure communities	Emergency Management	Regular meetings are held	1	2	1	12	Committee (LEMC) meets quarterly.	meeting.
Safe and secure communities	Emergency Management	Regular meetings are held	1	2	1	15	The City's Emergency Recovery Committee meets regularly and receives regular training.	The committee meets twice a year. In March 2018, a workshop was held with representatives from the City's nursing homes. The workshop addressed issues relating to the evacuation of their facilities and the need for the management of the nursing homes to plan ahead to ensure all vulnerable residents can be safely evacuated. Activation procedures and operational plans are being developed to allow for a seamless recovery.
Safe and secure communities	Fire Prevention	Compliance with fire break requirements	1	2	1	8	Continue to deliver a range of fire management services to the community in partnership with State and local volunteer services.	At the end of December 2017 18,000 properties were inspected with 1,340 work orders issued. This equates to a 92% compliance rate. Feedback received from residents following this season's inspection program has promoted a review of the operating procedures which govern how it is administered. This has led to some positive initiatives being proposed to allow City staff more flexibility with how they engage with our residents. The goal is to bring about a higher level of compliance before the fire season commences, through an effective engagement and education program.
							Fire Mitigation Program is developed, delivered and resourced annually with input from key stakeholders - DEC, DFES and Environmental	In addition, major projects including 2 hectares of mature woody weeds mulched in Jorgensen Park to complement an environmental restoration project.
Safe and secure communities	Fire Prevention	Fire Mitigation Program is delivered	1	2	1	19	Services.	The City's Fire Mitigation team have also reached targets of 28.69 hectares of hazard reduction burns with a total fuel reduction of approximately 479.63 tonnes.
								The Summer Series of Movie Nights took place from January - March and has been a huge success. Planning is underway for 2019. Corymbia Multicultural Festival was held on 10 March 2018 with one of the largest turnouts ever and a significant amount of positive feedback. The Corymbia Multicultural Festival is always a popular community event. It's wonderful for everyone to be able to come together and celebrate our diversity. The day was jam-packed with fun and excitement, including multicultural food stalls, free amusement rides, inflatable fun for all ages, arts & crafts activities, face painting and market stalls. There were performances from Akwabba Africand furnaming, Taiko Do and Phili Walley-Stack. Phil is one of Australia's top didgeridoo players and admired entertainers and draws on his culture and life experiences to deliver powerful performances. Plus of course the ever- popular fireworks finale. One of the highlights of Corymbia is our in the Mix youth music program. 2018 was the fifth year for the annual youth music program. In the Mix gives emerging young artists the opportunity to connect, collaborate and make music with other young people in their community. In 2018 sixteen young musicians took part in the program, ranging in ages from 12 to 20. These musicians brought to the program a diverse range of instruments, talents and experience levels. Bickley Harvest Festival was held in May.
art i te						_	Deliver an annual program of City	
Vibrant and fun events Vibrant and fun events	Community Events Community Events	Annual program is delivered Annual program is delivered	1	3	2		controlled community based events. Deliver an annual program of civic events that builds pride and gives recognition to our local heroes (e.g. ANZAC Day, Australia Day celebrations and volunteer recognition events).	Preparation is also complete for the Emergency Services Dinner in July, which is a part of our recognition of Emergency Services Volunteers in the District. Civic events held in the 2018/2019 financial year include various Citizenship Ceremonies, Australia Day Celebrations, Thank a Volunteer Day and also ANZAC Day Ceremonies, with assistance provided to the RSL and Pickering Brook Heritage Group.
Vibrant and fun events	Community Events	Policy developed and endorsed	1	3	2	9	Develop and implement a Significant Events Sponsorship Policy to enable the annual pursuit of sponsorship funding to community groups from the City and from the corporate sector to the City.	Policy & Procedures adopted at September Ordinary Council Meeting. Roll out now underway.
	,	, ,			_		Implement the City's standard	
		Annual report completed and					evaluation process for all City events and compile an annual report to	
Vibrant and fun events	Community Events	submitted to Council	1	3	2	11	Council.	Standard evaluation process is to be implemented now that the new Policy has been adopted.
Vibrant and fun events	Community Events	Process is endorsed and implemented	1	3	2	7	Design an events evaluation methodology and process for assessing the value and satisfaction levels of City organised events.	Completed and implemented.

waste Management Waste Management occurred, waste sent to lendfill 2 3 1 2 Waste Strategy. A presentation on the key concept, programs and financial implications for the defit new Waste Strategy 2018-2012 was provided at the Councillor Strategic Reterat on 1D February 2018. February 2					Strategic	Plan Link		Priority Action - Linked to Corporate	
Community Fuests of Community Fuests of Science Implementation of Science Implementation (and the Science Implementation of Science Implementation (and Science Implementa	Performance Area	Project Goal	Expected Outcome	Goal	Outcome	Strategy	Action	Business Plan	Quarterly Status
Community Fuests of Community Fuests of Science Implementation of Science Implementation (and the Science Implementation of Science Implementation (and Science Implementa									
Degrees progress continues to be made on mightenering institution from the 2013-202 Waster Surger, significantly the egoportment of a Waster Expending on the capture recording institution from the 2013-202 Waster Surger, significantly the egoportment of a Waster Expending on the capture recording and progress of the capture of the skip bins precise with a view to increasing skip use and view collections were considerable and a program the encountage greater use of the skip bins precise with a view to increasing skip use and view collections with a capture contained and a program to encountage greater use of the skip bins precise with a view to increasing skip use and view collections with a capture contained and program to encountage greater use of the skip bins in source contained and program to the exception when the contained with a capture contained and program to the exception on the very form the contained and program to the exception of the skip bins in source contained and beautiful and the same wide services. Stroking 70 bins in source contained and beautiful and the same wide services for the skip bins in source contained and beautiful and the same wide services. Stroking 70 bins in source contained and beautiful and the same wide services for the skip bins in source contained and beautiful and the same wide services. Stroking 70 bins in source contained and the same wide services of the same wide services. Stroking 70 bins in source contained and the same wide services of the same wide services of the same wide services of the same wide services. Stroking 70 bins in source distinguishment of the same wide services of the same wide services of the same wide services of the same wide services. The same wide services of the same wide services of the same wide services of the same wide services. The same wide services of the			1						
promote recopling and max. Improvements to battow, play gibble and waste collection services. The interdection of an on-the bedries postering and max. Improvements to battow, play gibble and a program to encourage greater use of the dial plan service with a view to increasing dial pure and relativing capacity resident waste for the companient of the c	Vibrant and fun events	Community Events	initiatives implemented	1	3	2	13	the delivery of high quality events.	
The introduction of an ordine booking system for sky bins that transitioned well and a gorgan to excurage generar run of the sky bin service with a view to laxersasing sky use and reflacing capacity runs. ## Works Management Works Management Works Management Works Management Works Management Discreption in works own to load### 2 3 1 2 Works Strategy Works St									
and reflecting cascify tissues at Walliton Transfer Station has commenced. We continue to lister with the Staten Metropolition Regional Council on the establishment of the Bringy from Waste fiscality at East Reckleging. 3 at 1 2 Visiter Visiting. And the State of									promote recycling and reuse, improvements to battery, light globe and E-waste collection services.
and reflecting cascify tissues at Walliton Transfer Station has commenced. We continue to lister with the Staten Metropolition Regional Council on the establishment of the Bringy from Waste fiscality at East Reckleging. 3 at 1 2 Visiter Visiting. And the State of									The introduction of an online booking system for skin hirs has transitioned well and a program to encourage greater use of the skin hir service with a view to increasing skin use
Bet practice waste management waste Management Decrease in waste sent to landfill 2 3 3 1 2 Waste Strategy. We confinue to listin with the Eastern Metrogolitan Regional Council on the establishment of the Energy from Waste Exciting at East Rousingham. Stage 1 of the introduction of excepting bits in Troum Centro has also been completed. The Waste Strategy be being reviewed and will consider any cury Poward or outstanding Been from the 2013-2022. Waste Strategy. Waste Management Decrease in waste sent to landfill 2 3 3 1 5 Regularly review and update the Mountain Strategy and the Strategy waste brieflegs to Council current, culminating in a Strategy Waste Day being held at the Operations Centre on 12 May 2018. This provided direction with significant contemporary 2018. For practice waste management Waste Management Decrease in waste sent to landfill 2 3 3 1 5 Regularly review and update the Mountain Strategy. We have been support the development of a strategy waste brieflegs to Council current, culminating in a Strategy Waste Day being held at the Operations Centre on 12 May 2018. This provided direction with significant charges to entry requirements to the Waste Strategy shelf to the Operations Centre on 12 May 2018. This provided direction with significant charges and strategy waste to interpret sentence of a strategy waste to the Operations Centre on 12 May 2018. This provided direction with significant charges and strategy waste to interpret sentence of a strategy waste to interpret sentence of a strategy waste only to be previously and strategy waste only to be previously and strategy waste only to be previously and strategy which management was a strategy waste on the proposed Waste from the group of the Participants Agreement for a Waste Strategy waste from the Company of t									
Description waste management Water Management Occase in waste sent to landfill 2 2 3 1 2 Water Strategy. A presentation on the eyecycling bins in Toom Certer has also been completed. The Waste Strategy visit previewed and will consider any carry forward or outstanding learns from the 2013-2022 management waste sent to landfill 2 2 3 1 2 Water Strategy. A presentation on the learn for the draft new Waste Strategy Visits 2012 the strategy. A presentation on the learn for the draft new Waste Strategy Visits Day being held at the Coperations Centre on 12 May 2018. This provided direction with significant transport control occurred, cultimating in a Strategy Water Day being held at the Coperations Centre on 12 May 2018. This provided direction with significant transport to the learn from the strategy with a determination to hold off on a decision until issues associated with resulting strategy. The coperations Centre on 12 May 2018. This provided direction with significant transport to the learn from the control occurred, cultimating in a Strategy Water Day being held at the Coperations Centre on 12 May 2018. This provided direction with significant transport to the proposed by Council at the meeting on 28 May 2018. This provided direction with significant transport to the proposed by Council at the meeting on 28 May 2018. This provided direction with significant transport to the proposed by Council at the meeting on 28 May 2018. This provided direction with significant transport transport to the Provided Strategy with the development of a strategy with the provided of the Council occurred to the Council occurred									and reading expectly issues at Walliston Harister Station lies commenced.
Waste Management waste earned to lendfill a language of the service of the servic									We continue to liaise with the Eastern Metropolitan Regional Council on the establishment of the Energy from Waste facility at East Rockingham. Stage 1 of the introduction of
Approximation on the key concepts, programs and financial implications for the draft new Waste Strategy 2018-2011 was provided at the Council or Strategic Retreat on 10 relevance of the Character of the Charact	Best practice waste							Implement the initiatives from the	recycling bins in Town Centre has also been completed. The Waste Strategy is being reviewed and will consider any carry forward or outstanding items from the 2013-2022
February 2015. Further enging waste briefings to Council occurred, culiminating in a Strategic Waste Day being held at the Operations Centre on 12 May 2018. This provided direction with algorificant changes to entry requirements to the Walliston Transfer Station adopted by Courcil at its meeting on 29 May 2018. Best practice waste management Waste Management Waste Management Decrease in waste sent to landfill 2 3 1 5 Waste Strategy. Work this feet Mich to support the development of a secondary waste of the City has now signed the Participants Agreement for a Waste Supply Agreement for the proposed Waste from Energy plant in East Rockinghum. Finance due by February restricted with the City has now signed the Participants Agreement for a Waste Supply Agreement for the proposed Waste from Energy plant in East Rockinghum. Finance due by February restricted with the City has now signed the Participants Agreement for a Waste Supply Agreement for the proposed Waste from Energy plant in East Rockinghum. Finance due by February restricted with the City has now signed the Participants Agreement for a Waste Supply Agreement for the proposed Waste from Energy plant in East Rockinghum. Finance due by February 2019. Dest Practice waste Review complined, identified Review complined, identified Review complined, identified Review complined, identified Review compliance in a secondary waste to provide the City has now signed the Participants Agreement for a Waste Supply Agreement for the proposed Waste from Energy plant in East Rockinghum. Finance due by February 2019. Port Redevelopment (Juggrade Plan as percent and these appears, and there appears, and therefore the Draft Redevelopment/Juggrade Plan as percented on these appears, and there appears, and therefore the Draft Redevelopment/Juggrade Plan as percented on the Councilion Strategic Review on Draft Redevelopment/Juggrade Plan as percented on the Councilion Strategic Review on Draft Redevelopment/Juggrade Plan was percented to the Councilion Strategic Revie	management	Waste Management	Decrease in waste sent to landfill	2	3	1	2	Waste Strategy.	strategy.
Best practice waste management Action Pan developed, identified Invasigate and develop and actions in Invasigate and develop options for Juggrading the Wallation Resource Juggrading the Wallation Resourc									A presentation on the key concepts, programs and financial implications for the draft new Waste Strategy 2018-2021 was provided at the Councillor Strategic Retreat on 10
Best practice waste management Waste Management Decrease in waste sent to landfill 2 2 3 1 1 5 Waste Strategy. Work with the EMRC to support the development of a secondary waste for a secondary was									February 2018.
Best practice waste management Waste Management Decrease in waste sent to landfill 2 2 3 1 1 5 Waste Strategy. Work with the EMRC to support the development of a secondary waste for a secondary was									Europe a propriate variety briefings to Council accurred culminating in a Strategic Waste Day being hold at the Operations Control on 12 May 2019. This provided direction with
Best practice waste management Waste Man									
Maste Management Oerease in waste sent to landfill 2 3 1 5 Waste Strategy. Regular meetings are held 2 3 1 5 Waste Strategy. Regular meetings are held 2 3 1 5 Very with the MERC to support the development of a secondary waste supply Agreement for a Waste Suspiy Agreement for the proposed Waste from Energy plant in East Rockingham. Finance due by February 2016. Draft Redevelopment/Upgrade Plan received from consultants (Tails) and reviewed by officers. This has been put on hold until such time as the outcome of an application made to the Department of Environmental Regulation on a December 2017 for a licence to operate the Transce with the Environmental Protection Act 1386. The Department of Environmental Regulation on a December 2017 for a licence to operate the Transce with the Environmental Protection Act 1386. The Department of Environmental Regulation on a Spects around green waste storage, fire prevention, dust suppression, tyres and more recently on noise modeling. It is anticipated that should a licence be issued it is likely to have conditions around these aspects, and therefore the Draft Redevelopment/Upgrade Plan will not be implemented until that outcome is known. Waste Management initiatives implemented in 1 streams and serves park and the suppression of the protection of the Part of the Waste Management initiatives implemented in 1 streams and serves park and the protection of the protection of the protection of the part of the Waste Management initiatives implemented in 1 streams and serves park and the protection of the protection of the protection of the part of the Waste Management initiatives implemented in 1 streams and serves park and the protection of the protection									assimilation changes to citely requirements to the waniston manager station adopted by contended a nectal great plant and party 2010.
Best practice waste management Waste Management Regular meetings are held Z Z Z Z Z Z Z Z Z Z Z Z Z	Best practice waste							Regularly review and update the	Extensive financial analysis was undertaken on 5 options in considering the introduction of a third bin, with a determination to hold off on a decision until issues associated with
development of ascendary waste management Waste Management Regular meetings are held Regular meetings and regulation has been put on hold until such times as the outcome of an application made to the Department of Environmental Regulation on a December 2017 for a licence to be issued it is likely to hew conditions around these aspects, and therefore the Draft Redevelopment/Upgrade Plan was presented to the Councilions Strategic Retreat on 10 February 2018. Asset maintenance and environmental Regulation on 8 December 2017 for a licence to issued it is likely to have conditions around these aspects, and therefore the Draft Redevelopment/Upgrade Plan was presented to the Councilions Strategic Retreat on 10 Februa	management	Waste Management	Decrease in waste sent to landfill	2	3	1	5	Waste Strategy.	recycling and the State Government releases its Waste Strategy which may mandate an option for implementation.
Maseement Waste Management Regular meetings are held 2 3 1 7 treatment plant. 2019. Draft Redevelopment/Upgrade Plan received from consultants (Tails) and reviewed by officers. This has been put on hold until such time as the outcome of an application made to the Department of Environmental Regulation no a December 2017 for a licence to operate the Transfer Station in accordance with the Environmental Protection Act 1986. The Department of Environmental Regulation has sought comment on aspects around green waste storage, fire prevention, dust suppression, tyres and more recently on noise modelling. It is anticipated that should a licence be issued it is likely to have conditions around these aspects, and therefore the Draft Redevelopment/Upgrade Plan will not be implemented until that outcome is known. Draft Redevelopment/Upgrade Plan was presented to the Counciliors Strategic Retreat on 10 February 2018. Asset maintenance and environmental officers have closely monitored the stormwater improvement projects implemented this financial year, from the first of the winter rains in late May through to the end of June. These projects have demonstrated an outstanding success for erosion control measures implemented in streams and across parklands and drainage infrastructure: - Ridge Hill Opposite John Farant Drively, Malda Vale - 1-15 Isacelles Parant Drively, Mald								Work with the EMRC to support the	
Draft Redevelopment/Upgrade Plan received from consultants (Talls) and reviewed by officers. This has been put on hold until such time as the outcome of an application made to the Department of Environmental Regulation on 6 December 2017 for a licence to operate the Transfer Station in accordance with the Environmental Protection Act 1386. The Department of Environmental Regulation has sought comment on aspects around green waste storage, fire prevention, dust suppression, tyres and more recently on noise modelling, it is anticipated that should a licence be issued it is likely to have conditions around these aspects, and therefore the Draft Redevelopment/Upgrade Plan will not be implemented until that outcome is known. Draft Redevelopment/Upgrade Plan was presented to the Councillors Strategic Retreat on 10 February 2018. Asset maintenance and environmental officers have doosely nonitored the stormwater improvement projects implemented this financial year, from the first of the winter rains in later May through to the end of June. These projects have demonstrated an outstanding success for erosion control measures implemented in streams and across parklands and drainage infrastructure. Ridge HII (poposite Julia Prayan the Eastern Virol) and the difference of the City's drainage streams and across parklands and drainage infrastructure. Action Plan developed, identified Draft Redevelopment/Upgrade Plan received from consultants (Falls) and inexperience to operate the Transfer Station in accordance with the Environmental Regulation on 6 December 2017 for a licence to operate the Transfer Station in accordance with the Environmental Regulation on 6 December 2017 for a licence to operate the Transfer Station in accordance with the Environmental Regulation on 6 December 2017 for a licence to its eligited to the vincent and the provision o	Best practice waste							development of a secondary waste	The City has now signed the Participants Agreement for a Waste Supply Agreement for the proposed Waste from Energy plant in East Rockingham. Finance due by February
best practice waste management Waste Management initiatives implemented of a large of the management waste on the Councillors Strategic Retreat on 10 February 2018. Asset maintenance and environmental Regulation has sought comment on aspects around green waste storage, fire prevention, dust suppression, tytes and more recently on noise modelling, it is anticipated that should a licence be issued it is likely to have conditions around these aspects, and therefore the Draft Redevelopment/Upgrade Plan was presented to the Councillors Strategic Retreat on 10 February 2018. Asset maintenance and environmental Regulation has sought comment on aspects around green waste to should a licence be issued it is likely to have conditions around these aspects, and therefore the Draft Redevelopment/Upgrade Plan was presented to the Councillors Strategic Retreat on 10 February 2018. Asset maintenance and environmental Regulation on 6 December 2017 for a likely to have condit	management	Waste Management	Regular meetings are held	2	3	1	7	treatment plant.	2019.
best practice waste management Waste Management initiatives implemented of a large of the management waste on the Councillors Strategic Retreat on 10 February 2018. Asset maintenance and environmental Regulation has sought comment on aspects around green waste storage, fire prevention, dust suppression, tytes and more recently on noise modelling, it is anticipated that should a licence be issued it is likely to have conditions around these aspects, and therefore the Draft Redevelopment/Upgrade Plan was presented to the Councillors Strategic Retreat on 10 February 2018. Asset maintenance and environmental Regulation has sought comment on aspects around green waste to should a licence be issued it is likely to have conditions around these aspects, and therefore the Draft Redevelopment/Upgrade Plan was presented to the Councillors Strategic Retreat on 10 February 2018. Asset maintenance and environmental Regulation on 6 December 2017 for a likely to have condit									
The Department of Environmental Regulation has sought comment on aspects around green waste storage, fire prevention, dust suppression, tyres and more recently on noise modelling. It is anticipated that should a licence be issued it is likely to have conditions around these aspects, and therefore the Draft Redevelopment/Upgrade Plan will not be implemented until that outcome is known. Draft Redevelopment/Upgrade Plan was presented to the Councillors Strategic Retreat on 10 February 2018. Asset maintenance and environmental officers have closely monitored the stormwater improvement projects implemented this financial year, from the first of the winter rains in late May through to the end of June. These projects have demonstrated an outstanding success for erosion control measures implemented in streams and across parklands and drainage infrastructure: Review completed, identified Asset maintenance and environmental officers have closely monitored the stormwater improvement projects implemented this financial year, from the first of the winter rains in late May through to the end of June. These projects have demonstrated an outstanding success for erosion control measures implemented in streams and across parklands and drainage infrastructure: Review completed, identified Asset maintenance and environmental officers have closely monitored the stormwater improvement projects implemented this financial year, from the first of the winter rains in late May through to the end of June. These projects have demonstrated an outstanding success for erosion control measures implemented in streams and across parklands and drainage infrastructure: - Ridge Hill (lopposite John Farrant Drive), Maida Vale - 15 Lascelles Parade, Gooseberry Hill - 25 Gooseberry Hill - 25 Gooseberry Hill - 25 Gooseberry Hill - 28 Joseberry Hill - 28 Joseberry Hill - 29 Josephine Crescent, Kalamunda - 29 Josephine Crescent, Kalamunda - 29 Josephine Crescent, Kalamunda - 21 Josephine Crescent, Kalamunda - 21 Josephine Crescent, Kala									
management Review completed, identified management Waste Management Maste Management observed by Management and fishers have closely monitored the stormwater improvement projects implemented nil the outcome is known. Draft Redevelopement/Upgrade Plan was presented to the Councillors Strategic Retreat on 10 February 2018. Draft Redevelopement/Upgrade Plan was presented to the Councillors Strategic Retreat on 10 February 2018. Draft Redevelopement/Upgrade Plan was presented to the Councillors Strategic Retreat on 10 February 2018. Draft Redevelopement/Upgrade Plan was presented to the Councillors Strategic Retreat on 10 February 2018. Draft Redevelopement/Upgrade Plan was presented to the Councillors Strategic Retre									to the Department of Environmental Regulation on 6 December 2017 for a licence to operate the Transfer Station in accordance with the Environmental Protection Act 1986.
management Review completed, identified management Waste Management Maste Management observed by Management and fishers have closely monitored the stormwater improvement projects implemented nil the outcome is known. Draft Redevelopement/Upgrade Plan was presented to the Councillors Strategic Retreat on 10 February 2018. Draft Redevelopement/Upgrade Plan was presented to the Councillors Strategic Retreat on 10 February 2018. Draft Redevelopement/Upgrade Plan was presented to the Councillors Strategic Retreat on 10 February 2018. Draft Redevelopement/Upgrade Plan was presented to the Councillors Strategic Retreat on 10 February 2018. Draft Redevelopement/Upgrade Plan was presented to the Councillors Strategic Retre									The Department of Environmental Regulation has squight comment on aspects around green waste storage, fire prevention, dust suppression, types and more recently on poise
Review completed, identified initiatives implemented 2 3 1 1 4 Recovery Facility. Waste Management Waste Management initiatives implemented 2 3 1 1 4 Recovery Facility. Draft Redevelopment/Upgrade Plan was presented to the Councillors Strategic Retreat on 10 February 2018. Asset maintenance and environmental officers have closely monitored the stormwater improvement projects implemented this financial year, from the first of the winter rains in late May through to the end of June. These projects have demonstrated an outstanding success for erosion control measures implemented in streams and across parklands and drainage infrastructure: - Ridge Hill (opposite John Farrant Drive), Maida Vale - 15 Lascelles Parade, Gooseberry Hill - 25 Gooseberry Hill - 25 Gooseberry Hill - 25 Gooseberry Hill - 24 Winjana Road, Lesmurdie - Woodlupine Brook, Forrestfield - 14 Winjana Road, Lesmurdie - Woodlupine Brook, Forrestfield - 18 Josephine Crescent, Kalamunda - 13 Gooseberry Hill - 13 Masmunda Road, Kalamunda - 13 Gooseberry Hill - 14 Winjana Road, Cooseberry Hill - 15 Dawson Avenue, Forrestfield - 19 Kalamunda Road, Kalamunda - 19 Kalamunda Road, Kalamunda									
Management Waste Management initiatives implemented 2 3 1 4 Recovery Facility. Draft Redevelopment// Upgrade Plan was presented to the Councillors Strategic Retreat on 10 February 2018. Asset maintenance and environmental officers have closely monitored the stormwater improvement projects implemented this financial year, from the first of the winter rains in late May through to the end of June. These projects have demonstrated an outstanding success for erosion control measures implemented in streams and across parklands and drainage infrastructure: - Ridge Hill (opposite John Farrant Drive), Maida Vale - 15 Lascelles Parade, Gooseberry Hill - 25 Gooseberry Hill - 25 Gooseberry Hill - 25 Gooseberry Hill - 25 Gooseberry Hill - 21 Winjana Road, Lesmurdie - Woodulpine Brook, Forrestfield - Woodulpine Brook, Forrestfield - 18 Josephine Crescent, Kalamunda - 13 Gooseberry Hill - 16 Dawson Avenue, Forrestfield - 15 Lasumunda - 13 Gooseberry Hill - 16 Dawson Avenue, Forrestfield - 16 Jawson Avenue, Forrestfield - 18 Josephrine Crescent, Kalamunda - 18 Josephra Medical Medi								Investigate and develop options for	
Asset maintenance and environmental officers have closely monitored the stormwater improvement projects implemented this financial year, from the first of the winter rains in late May through to the end of June. These projects have demonstrated an outstanding success for erosion control measures implemented in streams and across parklands and drainage infrastructure: - Ridge HIII (opposite John Farrant Drive), Maida Vale - 15 Lascelles Parade, Gooseberry HiII - 25 Gooseberry HiII - 25 Gooseberry HiII - 24 Kalamunda Road, Kalamunda - 34 Torwood Drive, Gooseberry HiII - 24 Torwood Drive, Gooseberry HiII - 41 Winjana Road, Lesmurdie - Woodlupine Brook, Forrestfield - 18 Josephine Crescent, Kalamunda - 133 Gooseberry HiII Road, Gooseberry HiII - 14 Winjana Road, Kalamunda - 14 Gooseberry HiII Road, Gooseberry HiII - 15 Dawson Avenue, Forrestfield - 16 Dawson Avenue, Forrestfield - 19 Kalamunda Road, Kalamunda	Best practice waste		Review completed, identified					upgrading the Walliston Resource	
in late May through to the end of June. These projects have demonstrated an outstanding success for erosion control measures implemented in streams and across parklands and drainage infrastructure: - Ridge Hill (Opposite John Farrant Drive), Maida Vale - 15 Lascelles Parade, Gooseberry Hill - 25 Gooseberry Hill - 91 Kalamunda Road, Kalamunda - 34 Torwood Drive, Gooseberry Hill - 41 Winjana Road, Lesmurdie - Woodlupine Brook, Forrestfield - 18 Josephine Crescent, Kalamunda - 133 Gooseberry Hill - 135 Gooseberry Hill - 141 Winjana Road, Lesmurdie - Woodlupine Brook, Forrestfield - 18 Josephine Crescent, Kalamunda - 133 Gooseberry Hill - 136 Gooseberry Hill - 137 Gooseberry Hill - 138 Gooseberry Hill - 139 Gooseberry Hill - 140 Josephine Crescent, Kalamunda - 137 Gooseberry Hill - 140 Josephine Crescent, Kalamunda - 138 Gooseberry Hill - 140 Josephine Crescent, Kalamunda - 138 Gooseberry Hill - 140 Josephine Crescent, Kalamunda	management	Waste Management	initiatives implemented	2	3	1	4	Recovery Facility.	Draft Redevelopment/Upgrade Plan was presented to the Councillors Strategic Retreat on 10 February 2018.
and drainage infrastructure: - Ridge Hill (opposite John Farrant Drive), Maida Vale - 15 Lascelles Parade, Gooseberry Hill - 25 Gooseberry Hill (od, Gooseberry Hill - 25 Gooseberry Hill - 21 Kalamunda Road, Kalamunda - 34 Torwood Drive, Gooseberry Hill - 41 Winjana Road, Lesmurdie - Woodlupine Brook, Forrestfield - Woodlupine Brook, Forrestfield - 18 Josephine Crescent, Kalamunda - 13 Gooseberry Hill - 18 Josephine Crescent, Kalamunda - 13 Gooseberry Hill - 18 Josephine Crescent, Kalamunda - 13 Gooseberry Hill - 18 Josephine Crescent, Kalamunda - 13 Gooseberry Hill - 18 Josephine Crescent, Kalamunda - 13 Gooseberry Hill - 18 Josephine Crescent, Kalamunda									Asset maintenance and environmental officers have closely monitored the stormwater improvement projects implemented this financial year, from the first of the winter rains
Ridge Hill (opposite John Farrant Drive), Maida Vale 1.5 Lascelles Parade, Gooseberry Hill 2.5 Gooseberry Hill 2.5 Gooseberry Hill 2.5 Gooseberry Hill 2.6 Harmunda Road, Kalamunda 3.4 Torwood Drive, Gooseberry Hill 4.4 Winjana Road, Lesmurdie 4.4 Woodlupine Brook, Forrestfield 4.4 Woodlupine Brook, Forrestfield 5.4 Howodlupine Brook, Forrestfield 6.5 Rosephine Crescent, Kalamunda 7.5 Soesberry Hill Road, Gooseberry Hill 8.5 Lascelles Parade, Gooseberry Hill 8.6 Lascelles Parade, Gooseberry Hill 8.7 Lascelles Parade, Gooseberry Hill 9.7 Lascelles Parade, Goo									
- 15 Lascelles Parade, Gooseberry Hill - 25 Gooseberry Hill - 27 Gooseberry Hill - 28 Jamunda Bood, Lasmunda - 34 Torwood Drive, Gooseberry Hill - 41 Winjana Road, Lesmurdie - Woodlupine Brook, Forrestfield - Woodlupine Brook, Forrestfield - 18 Josephine Crescent, Kalamunda - 18 Josephine Crescent, Kalamunda - 18 Joseberry Hill Road, Gooseberry Hill - 41 Winjana Road, Lesmurdie - Woodlupine Brook, Forrestfield - 18 Josephine Crescent, Kalamunda - 18 Joseberry Hill Road, Gooseberry Hill - 41 Winjana Road, Casmunda - 18 Josephine Crescent, Kalamunda									
- 25 Gooseberry Hill Road, Gooseberry Hill R									9 111
- 91 Kalamunda Road, Kalamunda - 34 Torwood Drive, Gooseberry Hill - 41 Winjana Road, Lesmurdie - Woodlupine Brook, Forrestfield - Woodlupine Brook, Forrestfield - 18 Josephine Crescent, Kalamunda - 133 Gooseberry Hill - 16 Dawson Avenue, Forrestfield - 18 Josephine Crescent, Kalamunda									
- 34 Torwood Drive, Gooseberry Hill - 41 Winjana Road, Lesmurdie - Woodlupine Brook, Forrestfield - Woodlupine Brook, Forrestfield - Woodlupine Brook, Forrestfield - Woodlupine Brook, Forrestfield - Ha Josephine Crescent, Kalamunda - 18 Josephine Crescent, Kalamunda									
- 41 Winjana Road, Lesmurdie - Woodlupine Brook, Forrestfield - Identify City reserves prone to - erosion and develop an action plan - that links to elements of the City's - Action Plan developed, identified - 41 Winjana Road, Lesmurdie - Woodlupine Brook, Forrestfield - 15 Josephine Crescent, Kalamunda - 133 Gooseberry Hill - 15 Dawson Avenue, Forrestfield - 91 Kalamunda Road, Kalamunda - 91 Kalamunda Road, Lesmurdie - 91 Kalamunda - 91 Kalamunda									·
- Woodlupine Brook, Forrestfield - 18 Josephine Crescent, Kalamunda - 13 Gooseberry Hill - 18 Josephine Crescent, Kalamunda - 133 Gooseberry Hill - 16 Dawson Avenue, Forrestfield - 19 Josephine Crescent, Kalamunda - 18 Josephine Crescent, Kalamunda									
Identify City reserves prone to erosion and develop an action plan that links to elements of the City's Action Plan developed, identified drainage strategy and the Eastern 91 Kalamunda Road, Kalamunda									
erosion and develop an action plan that links to elements of the City's Action Plan developed, identified erosion and develop an action plan that links to elements of the City's drainage strategy and the Eastern erosion and develop an action plan that links to elements of the City's drainage strategy and the Eastern erosion and develop an action plan that links to elements of the City's								Identify City reserves prone to	
that links to elements of the City's Action Plan developed, identified that links to elements of the City's drainage strategy and the Eastern -91 Kalamunda Road, Kalamunda									
Action Plan developed, identified drainage strategy and the Eastern - 91 Kalamunda Road, Kalamunda								1	
			Action Plan developed, identified						·
	Biodiversity conservation	Natural Resource Management	1 ' '	2	1	1	7	0 0,	·

				Strategic I	Plan Link		Priority Action - Linked to Corporate	
Performance Area	Project Goal	Expected Outcome	Goal	Outcome		Action	Business Plan	Quarterly Status
Performance Area	Project Goal	Expected Outcome	Goal	Outcome	Strategy	Action	Business Plan	Weed control in road, park, drainage facility and environmental value reserves is undertaken annually in 2 main campaigns, after winter rains commencing in May/June, and to control spring germinating weeds in September and October. Additional services are required where unseasonal rain causes further germination of annual weeds. Declared weeds of state or national significance are targeted throughout the year to ensure long term control is effective, particularly for persistent weeds such as Caltrop, Tambooki Grass, non-native wattles, Patterson's Curse and Japanese Pepper. Parks and Environmental Services maintain registers for Patterson's Curse and Caltrop to ensure elimination of these persistent weeds. This is supported by advertising campaigns on Facebook and the City's website to identify locations, and brochures are issued to assist residents with identifying, controlling and reporting the weeds. Sports grounds and fine turf playing surfaces are managed for the control of a range of annual weeds, particularly broadleaf weeds, and for diseases affecting the turf cover, such as Sting Nematode and fungal infestations. Significant effort is invested in maintaining a healthy grass surface that is able to resist disease and weed infestation under normal wear and tear. Dieback control stem injection of susceptible trees at our conservation value reserves, Fleming Reserve, High Wycombe, Hartfield Park, Forrestfield and Maida Vale Reserve were increased this year to assist trees with resisting infection.
Biodiversity conservation	Natural Resource Management	Annual program is delivered	2	1	1	9	Monitor and implement an annual program to control important weeds, dieback and feral animals in City reserves, through liaison with all relevant City service areas.	Monitoring and trapping of the introduced catfish <i>Tandanus tandanus</i> in Ledger Road Reserve saw the eradication of the pest before it reached our waterways. The City has conducted fox trapping in June or July for the previous 2 years, with great success in capturing and removing mature breeding age foxes from bushland reserves - 6 foxes and 3 feral cats in 2017. This program is coordinated with the Department Biodiversity Conservation and Attractions to ensure the control of foxes moving into vacated territories or turning their predation to native animals when the rabbit controlling Calicivirus is released each year. The primary objective for the City is to limit the impact of foxes on our native fauna, which is under serious threat, and to help protect domesticated animals such as chickens and rabbits. Monitoring is continued throughout the year for all weeds, diseases and pests to determine base levels and level of risk and to develop targeted programs of control.
Biodiversity conservation	Natural Resource Management	Budget allocated; Annual program is delivered	2	1	1	3	Continue to resource and implement the Woodlupine Living Stream Project.	Resourcing and implementation committed/programmed, with status of remaining works noted as follows: Stage 2 "Plant Supply/Delivery" completed. Design approval received from both the Water Corporation and the Department of Water. Stage 2 "Living Stream" works (including Lot 35) nearing completion, with Practical Completion scheduled for late July 2018, weather permitting. Stage 3 "Plant Supply/Delivery" tender advertising placed on hold until July/August 2019 given acquisition of land relating to two lots located within the Stage 3 alignment still needing to be finalised. Stage 3 "Living Stream" detailed design to be finalised pending outcome of Acid Sulphate Soils investigation to be commissioned in July 2018, noting that tender advertising has been placed on hold until September 2019 given acquisition of land relating to two lots located within the Stage 3 alignment still needing to be finalised.
Biodiversity conservation	Natural Resource Management	Framework developed and endorsed	2	1	1	4	Develop a framework that identifies all available land areas that can be rehabilitated / revegetated through offset plans for the City to utilise as environmental offsets.	Officers identified sites within management control suitable for rehabilitation offsets related to City projects in 2016, such as for the Hartfield Hockey development. These are currently managed in-house to meet the requirements for those projects. Planning Services developed an implementation plan in collaboration with other business units for delivery of the adopted Public Open Space Strategy and a joint outcome of this is the identification of opportunities for enhancement of biodiversity value reserves and public open spaces through development applications. The City has identified an opportunity to negotiate with the Perth Transport Authority for the acquisition of ecologically significant community lands as part of the Forrestfield North development.
Biodiversity conservation	Natural Resource Management	Local Environment Strategy developed and endorsed	2	1	1	5	Develop and implement a Local Environment Strategy to provide strategic direction in the delivery of best practice environmental stewardship in the City.	A significant project of Council's Kalamunda Environmental Advisory Committee (KEAC) is the finalisation of the City's first Local Environment Strategy for adoption by Council in 2019. The project was initiated in 2017 and developed through an extensive community and internal stakeholder engagement process in the first half of 2018. Consultants were engaged to review the strategy framework and informing document schedule prepared by KEAC, to research background information and rationalise the feedback gained through the engagement. At the end of June 2018, the document is in first draft form including four key themes and key priorities drawn from the data collected. Workshops were conducted for developing actions in timeframes to deliver on the key themes and priorities. The project is on target for Council's consideration for adoption in late 2018.
Biodiversity conservation	Natural Resource Management	Policy completed and endorsed	2	1	1	6		Officers prepared a proposed Planning Scheme amendment for Council's consideration February 2018. The matter was deferred and subject to further review. The Kalamunda Environmental Advisory Committee (KEAC) have included in their items for advice to Council, a discussion paper providing clarity around current issues, decision making frameworks, regulations, guidelines and initiatives for biodiversity and landscape enhancement. The paper will include current information on vegetation matters relevant to the public and private realms; and will propose themes for further discussion, advocacy and policy consideration relevant to the public realm.

				Strategic I	Plan Link		Priority Action - Linked to Corporate	
Performance Area	Project Goal	Expected Outcome	Goal	Outcome	Strategy	Action	Business Plan	Quarterly Status
								In 2017, the City was successful in gaining a State Natural Resource Management (State NRM) grant for \$4,500 to run citizen science workshops over 18 months and to purchase 2 iPad tablets. Community environmental training events were held in April, May and October 2017 with excellent attendance and the tablets continue to be used for school, community and Friends of Group Coordinator training events and monitoring projects. State NRM notification of completion of the "citizen science project" was received in May 2018, "We wish to extend our special thanks to you and your team for the wonderful work that you have done. Should your project be selected for a random audit, your organisation will be contacted by the State NRM Program office for further information."
City leadership in biodiversity		Availability of funding researched, applications & advocacy undertaken					Seek grant funding and contributions for the implementation of local	Other successful 2017-2018 environmental funding projects include: - Swan Alcoa Landcare Program (SALP) funding for Phosphite Injection Dieback treatments on Friends Group Sites - SALP funding for Jorgensen Park woody weed control and stream restoration - State NRM funding for planting as part of the Woodlupine Living Stream Project near the Nature Playground - Riverbank Grants are currently available and present an opportunity to seek funding for erosion control along waterways in locations such as Poison Gully, Crumpet Creek, Woodlupine Brook, Lower Lesmurdie Falls, or Yule Brook Community and Friends of Group volunteers (of more than 150 regular participants) continue to contribute significant working hours across the City's bushland and waterway
conservation	Environmental Partnerships	where applicable	2	1	2	7	environmental projects.	restoration projects, promoting the importance of the local environment and advocating for resources and state agency assistance with management.
								The Eastern Region Metropolitan Council (EMRC) and member Council officers work together to implement the Regional Catchment Management Plan and coordinate activities to optimise community environmental education. A part time staff member from the EMRC supports the City with private landowner education, significant weed control and catchment management and liaises with the Upper Lesmurdie Falls and Piesse Brook Friends Groups.
								Perth Natural Resources Management (Perth NRM) have collaborated with the City for delivery of a number of community environmental education programs this year.
							Engage with regional partners to	On an ongoing basis, officers liaise and work with officers from the Department Fire and Emergency Services (DFES) and Department Biodiversity Conservation and Attractions (DBCA) to coordinate complementary management of reserves for conservation values and fire mitigation management.
City leadership in biodiversity conservation	Environmental Partnerships	Program of engagement developed	2	1	2	3	implement federal and regional environmental goals.	Federally and state protected species or wetlands and ecological communities are monitored in our reserves and where a development proposal may include a significant environmental asset it is referred to the relevant agency for advice.
								All of the 20 active environmental Friends Groups have annual action plans in place to guide their bushland restoration activities and record completion of projects and programs for each year. Priorities are set annually for meeting long term goals.
							Develop annual action plans to assist groups to deliver on-ground environmental conservation	New groups starting up develop new Action Plans and in the 2017-2018 year, interest from the community in forming two additional Friends Groups at Hartfield Park and Cayden Reserve was received. Officers are supporting the formation of the Groups and developing priorities.
Community involvement	Environmental Partnerships	Action Plans developed	2	1	3	3	programs.	Action Plans for each location can be viewed on the City's website and new members are encouraged to join the Friends Groups or volunteer for one or many activities.
Community involvement	Environmental Partnerships	Annual program is delivered	2	1	3	2	Deliver environmental training and events to build citizen science capacity and environmental skills.	See - 2.1.3.4 Partner with organisations to support and train volunteers to deliver on-ground environmental conservation programs, and 2.1.2.7. Seek grant funding and contributions for the implementation of local environmental projects
								The Parks and Environmental Services team are active participants in the Corymbia Festival and other City community events where the promotion of the local environment and opportunities to participate in the City's programs are provided.
							Deliver community environmental events, presentations, training	Officers presented on skills development for environmental volunteers at the South Australian State Natural Resources Management (SA State NRM) conference in Adelaide in April.
Community involvement	Environmental Partnerships	Annual program is delivered	2	1	3	1	sessions and workshops to increase environmental values.	A significant engagement program was launched in the first half of 2018 to capture community and key stakeholder views on what they value in the local environment and where the City should direct efforts in this regard. This informs the City's Local Environmental Strategy to be completed in the second half of 2018.

				Strategic I			Priority Action - Linked to Corporate	
Performance Area	Project Goal	Expected Outcome	Goal	Outcome	Strategy	Action	Business Plan	Quarterly Status
								The Parks and Environmental Services team partners with the Dieback Working Group implementing the disease control program with Friends of Group volunteers. This program was expanded in the 2017/2018 year with increased Friends of Group engagement and the assistance of a successful Swan and Alcoa Landcare Program grant application for Dieback control.
								As part of the Eastern Region Catchment Management Plan implementation, officers provided Green Card training under the Bush Skills for the Hills program.
								Finalisation of the Citizen Science State Natural Area Management project in January 2018 resulted in increasing the capability of volunteers to carry out monitoring and reporting in our bushland reserves and facilitated the purchase of iPads and a promotional marquee. This allowed the team to provide a further 4 environmental education workshops utilising applications for Murdoch University's student education and Marri App for Dieback disease monitoring, Cockie counts and data collection for the Atlas of Living Australia.
								While the City utilised the volunteer workforce Green Army Program for bushland reserve works in the second half of 2017, the team provided cultural awareness training for them in collaboration with the Department for Biodiversity, Conservation and Attractions' Nearer to Nature Program. The City also partnered with Birdlife Australia to provide: - A community information session 19 October 2017 to learn about ducks, birds of prey, honeyeaters, insect eaters and other common bird species found in our local area. - Three Bird Watching Tours were conducted at Jorgensen Park on 14 October (28 people), Schipp Reserve (15 people) and Piesse Brook on 21 October where many woodland birds were seen. - A Birds in Backyard application training session was attended by 10 people and included how to download the App and fill in the fields, with a practical demonstration to record their sightings.
							Partner with organisations to support and train volunteers to deliver on-	
Community involvement	Environmental Partnerships	Annual program is delivered	2	1	3	4	ground environmental conservation programs.	Other collaborations provided excellent results for increasing community awareness and care of our bushland reserves, through Kalamunda Senior High School Student Support Program, Landcare and Conservation Volunteers Australia.
Community involvement	Environmental Partnerships	Annual program is delivered	2	1	3	5	Partner, promote and support regional community environmental events.	In partnership with a range of other organisations, the Parks and Environmental team have delivered: - Eastern Regional Catchment Management Plan (ERCMP) member Council and key stakeholder Steering Group establishment for overseeing the ERCMP implementation in alignment with member Council strategic directions. - ERCMP environmental events and management programs across the member Council catchments implemented on target for 2017-2018: - Bush Skills for the Hills 24 November 2017 - Bush Skills 4 Youth - Kanyana Workshop #2 of 5 attracted 70 people to Bill Shaw Park. - Kanyana Workshop #3 of 5 attracted 70 people to Kalari Park in November. - ERCMP implementation is through the catchment and Friends of Groups who operate on land other than the City's and are either coordinated by the Eastern Metropolitan Region Council (EMRC) or stand-alone incorporated organisations. The City provides operational support through adjoining land management programs (coordinating activities and sharing promotions), providing advice, directing interested community members and sharing information. - Private landowner support and education through EMRC shared Environmental Projects Officer. - Contribute to regional EcoNews, Bushland News, GreenPage newsletters, EMRC and Perth Natural Resource Management networks. - Promote all regional partner activities through City of Kalamunda Public Relations team. - Support and promote Healthy Wildlife Healthy Lives program. - Provide community skills training for Australia Living Atlas and other citizen science application uses. - Community Planting Day plant request received from Friends Groups The Parks and Environmental Services team delivered standalone environmental community events: - Plants to Residents at Gooseberry Hill and Forrestfield in June 2018, giving away 14,000 plants and a range of environmental and safety education information - National Tree Day at Fleming Reserve and 2 school selected sites - The Forever Project biodiversity workshop 20 April - Friends Gro
Sommunicy involvement	announterror carrierships	Auron Andi an in a cuse en		1	3		Ensure that Alan Anderson and	Asbestos Management Plan has been rewritten for Ledger Road Reserve. This was handed to the Department of Water Environment and Regulation and Department of Health in August 2017. The Department of Water Environment and Regulation and the Department of Health met with representatives of the City and the City's consultant 360 Environmental to discuss the document in early January 2018. Amendments are being made to the document in accordance with the advice given. An improved asbestos management plan will be provided to the Department of Water Environment and Regulation and the Department of Health in March 2018.
Contaminated sites are safe	Contaminated Site Remediation	Asbestos Management Plan resourced and delivered	2	4	1	2	Ledger Reserves are managed in accordance with an approved asbestos management plan.	Works to remediate Alan Anderson Reserve will be commencing in the second half of the 2017/2018 financial year. This work includes the covering of the site with fill, laying of grass and revegetation of the site.

				Strategic I	Plan Link		Priority Action - Linked to Corporate	
Performance Area	Project Goal	Expected Outcome	Goal	Outcome	Strategy	Action	Business Plan	Quarterly Status
								Currently only municipal funds are available for related works. Emailed the regional Environmental Health Managers to determine how they have approached this issue. Most have sought municipal funds, confirming no external funding is available at present to manage ongoing costs.
		Availability of funding researched,					Identify alternative funding sources to enable investigation, required	Request made to WALGA regarding advocating on behalf of Local Government seeking funding from the State (waste levy) to assist in undertaking contaminated sites actions.
Contaminated sites are safe	Contaminated Site Remediation	applications & advocacy undertaken where applicable	2	4	1	3		There may be an opportunity to seek some grant funds for redevelopment from with the Commonwealth Government. Efforts are being made to identify this source and implement a project to improve some of the identified contaminated sites.
Contaminated sites are safe	Contaminated Site Remediation	Contaminated Site Management Plans resourced and delivered	2	4	1	6	Regularly review and implement contaminated sites management plans for all City sites.	Asbestos Management Plan for Ledger Road has been updated and sent to Department of Water Environment and Regulation and the Department of Health. The service's contaminated site consultant and an auditor were procured to investigate the operations of Brand Road and Dawson Avenue. The primary focus was given to Brand Road to facilitate works for Forrestfield North. Works are planned for the remediation of Brand Road and Dawson Avenue to facilitate the return of the land for community use. East Terrace Reserve has been fully remediated with a report covering works undertaken with Department of Water and Environment Regulation for their consideration. The following works are underway regarding the management of the City's contaminated sites: - Brand Road (former landfill site) soil, gas and leachate monitoring and tests have been undertaken. The site has a high level of groundwater present in the former landfill. Further tests will be undertaken to determine the source of the water. The results will be used in the production of a detailed site investigation and provide the necessary intelligence to develop an ongoing maintenance program for the site. - Dawson Avenue, investigations have commenced for the future use of the former landfill. The same consultants who are assisting with Brand Road are also working on this project for the City. The Eastern Metropolitan Regional Council did not provide a quote for the ongoing management of the City's contaminated sites.
Contaminated sites are safe Contaminated sites are safe	Contaminated Site Remediation Contaminated Site Remediation	Contaminated sites are transparent to community Review completed, identified initiatives implemented	2	4	1	4	Investigate all City controlled contaminated sites and identify potential risks and issues that require mitigation in line with Department of Water and Environmental Regulation requirements. Investigate possible future uses for land within Pioneer Park.	project for the City.
Low carbon efficient energy	Environmental Sustainability	Annual energy use is reduced	2	2	1	7	Undertake a rolling program of energy audits to identify mitigating actions to reduce energy consumption.	The City collects annual data through the Greensense program and undertakes improvements as part of the City's standard financial budget management, monitoring and reporting. - Improved operational budget management and maintenance scheduling has provided for problem solving and billing rationalisation. In 2017-2018, officers checked all metered locations and matched all supplies against uses, particularly where leased buildings, club use lighting and park irrigation pump supplies were not clearly differentiated. As a result leased and non-leased supplies are allocated to the correct users, electrical installation compliance is met and reductions in operational costs directly to the City have been reduced. Ongoing expenditure monitoring supports the business case for solar panels to key facilities at the City. - The annual data collection of data input into the Greensense program will allow the City to utilise the advanced features of the program to identify further energy supply and use improvements across the City and report our progress. This is a future funding consideration for Council.
								As part of the City's standard financial budget management, monitoring and reporting, the City has improved operational budget management and maintenance scheduling to provide for problem solving and billing rationalisation. In 2017-2018, officers checked all metered locations and matched all supplies against uses, particularly where leased buildings, club use lighting and park irrigation pump supplies were not clearly differentiated. As a result leased and non-leased supplies are allocated to the correct users, electrical installation compliance is met and reductions in operational costs directly to the City have been reduced. Ongoing expenditure monitoring supports the business case for solar panels to key facilities at the City. Upgrading of lighting and irrigation systems has allowed power supply and billing to be updated in 2017-2018 at Scott Reserve, Ray Owen Reserve and Kostera Oval.
Low carbon efficient energy	Environmental Sustainability	Annual energy use is reduced	,	2	2	4	Use energy use data and technologies to improve efficiencies in reserve lighting, barbeques and irrigation.	Development proposals for local park barbeque installations at The Hales was not supported given the high power and maintenance demand more suited to a district level facility of high use.
		and the second second					Develop a Renewable Energy Plan that identifies and implements opportunities where renewable energy can be applied to City owned	
Low carbon efficient energy	Environmental Sustainability	Plan developed and implemented	2	2	1	4	facilities.	This is a specialist area that was not able to be resourced. The priority and scope needs to be reviewed in 2018/2019.

				Strategic	Plan Link		Priority Action - Linked to Corporate	
Performance Area	Project Goal	Expected Outcome	Goal	Outcome		Action	Business Plan	Quarterly Status
				_			to implement efficiencies in the City's	Along with park reticulation system renewals and maintenance improvements to reduce irrigation demands, the City has identified the specific need for a dedicated Water Manager and resourced a position, to develop innovative approaches to water resources for park irrigation and technologies to improve irrigation efficiencies. The foundations
Water efficiency	Environmental Sustainability	Annual water use is reduced	2	2	1		water use.	of this work will provide further opportunities and applications for water provision and management for other Citywide projects.
Water efficiency	Environmental Sustainability	Effectiveness reported on regularly	2	2	2	1	Finalise the implementation of the Hartfield Park water harvesting project and monitor results.	Water harvesting was initiated during July through September 2017, with some 16 million litres of water injected into the aquifer (i.e. "banked" for future irrigation use). Testing of water quality was undertaken and results analysed, with a report presented to the Department of Water and Environmental Regulation - approval to proceed full-scale has been received.
	, , , , , , , , , , , , , , , , , , , ,	,						Investigation in relation to potential water availability in fracture rock formations has proven inconclusive, with investigation now focused on pumping "banked" water arising
Water efficiency	Environmental Sustainability	Review completed, identified initiatives implemented	,	2	,		to supplement the City's water requirements.	from the Hartfield Park Managed Aquifer Facility to the Perth Hills area within the City. A Feasibility Study has been undertaken, with detailed design scheduled to be undertaken in 2018/2019.
water emelency	Environmental Sastamasmey	initiatives implemented					requirements	Staff continue to liaise closely with the Kalamunda Chamber of Commerce and wider business community. Monthly meetings have been taking place at an operational level.
							Ongoing liaison with the Kalamunda	Actions have been allocated from the newly adopted Economic Development Strategy.
A robust and diversified		Business community are satisfied					Chamber of Commerce and the wider	The Chamber arranged a meeting with the Shadow Tourism Minister and the Tourism Minister with representatives from the City of Kalamunda. The close working relationship
economy	Economic Development	with level of service received	3	3	1	3	business community.	continues with the Executive Officer.
								The Economic Development Strategy was adopted by Council in November 2017, enabling officers to identify and commence delivering priority actions during 2018. A review of the proposed program of activities has been undertaken.
								A meeting took place with the Kalamunda Chamber of Commerce with an agreed focus on business capacity building, strong local identity and tourism for the remainder of the
								financial year. The Chamber will concentrate on delivering relevant business training, mentoring and networking opportunities.
								The Chamber organised meetings with both the Minister for Tourism and the Shadow Minister for Tourism to raise the profile of tourism in the Perth Hills.
A robust and diversified economy	Economic Development	Economic Development Strategy is delivered	3	3	1	1	Deliver the actions outlined in the Economic Development Strategy.	Meeting held with local business regarding a 'buy local programme'.
,	·						, ,,	
							Develop Investor Attraction resources to highlight opportunities for	A concept has been developed after investigating a range of promotional material including digital platforms, video and print. A brief has been refined to focus on the digital delivery of suitable investor attraction material and quotations have been requested for a series of short videos promoting the stories of successful local businesses.
A robust and diversified		Resources are maintained and					businesses, and continue to promote	uelivery of suitable investor attraction inacerial and quotations have been requested for a series of suitable investor actuation inacerial and quotations have been requested for a series of suitable investor actuation in
economy	Economic Development	updated annually	3	3	1	2	opportunities for businesses.	Research currently being carried out into attracting major companies into relocating from eastern states.
							Subscribe to and develop locally- based statistical analysis capability,	Online subscriptions were renewed for 2017/18, and continue to be promoted through regular attendance at business group meetings.
A robust and diversified		Subscriptions are current; Statistics					including Community Profile, Community Atlas, Economic Profile	The results of the 2016 Census have now been incorporated which has triggered a complete update of profile.id and forecast.id.
economy	Economic Development	are current and relevant	3	3	1	4	and Population Forecasts.	Briefings have been provided to staff and Council.
							Summarise the objectives, strategies and statutory actions from the Hills	Land capability information provided by Department of Primary Industries and Regional Development (Previously Department of Agriculture). Water information provided by Department of Water and Environmental Regulation, and Water Corporation. Land capability and water information to feed into finalisation of draft Strategy. Remainder of the draft Strategy is 70% complete. Requires further investigations into water availability.
A robust and diversified							Rural Study for action and inclusion within the new Local Planning	Pickering Brook Townsite identified as an investigation area by the North-East Subregional Structure Plan. A task force to be set up to review this area and the rural area more
economy	Hills Rural Study	Hills Rural Study is being achieved	3	1	1	31	Strategy.	broadly. The Rural Strategy to also be informed by the Tourism Strategy 2018.
								Department of Agriculture land capability mapping has been completed. This is in the process of being reviewed by the City. This process is being undertaken as part of the Hills Rural Strategy and future considerations as part of the Local Planning Strategy.
							Commence a Local Planning Scheme No 3 amendment for the purpose of	State Government announced that a task force has been formed to establish a new planning and tourism strategy for the Perth Hills and Pickering Brook area. The City's Rural Strategy will progress in parallel with the State planning and tourism strategy for the area.
A robust and diversified economy	Hills Rural Study	Hills Rural Study is being achieved	3	4	2] 3	rationalising rural zones in the Hills Rural Study area.	The City has scheduled funding in 2018/19 to review land capability mapping undertaken by Department of Agriculture.
	,				_		Advocate for the Department of	
							Primary Industries and Regional	
							Development to initiate a study into the agricultural productivity of the	Department of Agriculture land capability mapping has been completed. This is in the process of being reviewed by the City with more detailed analysis needing to be undertaken to justify the "Priority Agriculture" zone.
							Hills Rural Study area for the purpose	
A robust and diversified economy	Hills Rural Study	Hills Rural Study is being achieved	,	,	,	,	of delineating the boundaries of a new "Priority Agriculture" zone.	Department of Water and Environmental Regulation and Water Corporation have provided water information which is in the process of being analysed and incorporated into the Rural Strategy. No further information required from these Departments at this stage.
cconomy	Timo Narai Stady	Timo Natura Study is being deflieved	,	-		<u> </u>	Thomas Agriculture 2011e.	the note of occasion for the first mornitorial required from these organizations are this stage.
A robust and dispersified		Availability of funding researched,					Develop collaborations with State	
A robust and diversified economy	Smart Cities	applications & advocacy undertaken where applicable	2	3	,		and/or other Local Governments to develop Smart Cities deal bids.	The City is developing a SC Deal in conjunction with EMRC Councils. The City has developed collateral to promote smart cities deals for the Forrestfield North development.
			<u> </u>			<u> </u>	·	The second secon
A robust and diversified		Digital Strategy is developed and					Develop and implement a Digital Strategy to attract funding through	
economy	Smart Cities	delivered	3	3	2		the Smart Cities program.	A community consultation process was undertaken in December 2017. The Digital strategy is drafted and under internal review.
							-	

				Strategic	Plan Link		Priority Action - Linked to Corporate	
Performance Area	Project Goal	Expected Outcome	Goal	Outcome	Strategy	Action	Business Plan	Quarterly Status
								The Kalamunda Chamber of Commerce has agreed to develop a panel of business mentors to assist young entrepreneurs and to facilitate new businesses with creative ideas.
							Collaborate with others to encourage	
A robust and diversified		Digital Strategy is developed and					and support the growth of digital	A consultant has been engaged to develop a Digital/Smart City Strategy for the City and consultation concluded with an online survey open until the end of February. A draft
economy	Smart Cities	delivered	3	3	2	1	entrepreneurs within the City.	strategy has been developed for internal review.
								A tourism strategy, including a Destination Marketing Plan and Destination Management Plan, will be developed in 2018 following the Economic Development Strategy being
							Develop a Tourism Strategy, including	endorsed by Council.
							examination of the Local Planning	
A robust and diversified		Tourism Strategy developed and					Scheme to identify changes to	A workshop took place in early May to commence the consultation phase. A follow-up meeting was held to allocate sectors for research and consultation to interested members
economy	Tourism	endorsed	3	4	1	2	support tourism development.	of the group. The next meeting will be in early July.
Accessible, well maintained							Develop a rolling 10 year program of	Draft 10 year capital works program developed after a number of iterations considered at staff workshops in April and May. The draft 10 year capital works program was
and modern public open							detailed projects forming the City's	presented to Councillors at a number of Budget Workshops in May and June resulting in minor changes.
spaces and community	l			_			capital works program for each asset	
facilities	Asset Management	Annual program is delivered	3	2	1	26	class.	The Long Term Financial Plan and Budget adopted by Council at the Special Council Meeting on 25 June 2018.
								The Parks Asset Management Plan was reported to Council in August 2017.
							Develop and regularly review the	
							Asset Management Policy, Strategy	The Drainage Asset Management Plan has been completed and will be reported to Council in July 2018.
							and associated plans for all major	
Accessible, well maintained							asset classes, and implement all	A status report on the Asset Management Strategy will be issued to Council in July 2018.
and modern public open							associated actions to provide	
spaces and community	l	Asset Management Policy, Strategy			١.		strategic direction in the	The Roads Asset Management Plan has been delayed due to the extent of information needed from the road survey, infrastructure valuation, and treatment selection matrix.
facilities	Asset Management	and Plans reviewed and delivered	3	2	1	23	management of all assets.	The intention is to present the plan to Council in September 2018.
Accessible, well maintained and modern public open							Undertake community engagement processes to establish appropriate	Community consultation has been completed for the Levels of Service of Roads, Drainage and Pathways assets. The consultation closed 23 March and results were accepted by Council in June 2018.
spaces and community		Community are satisfied with level					levels of service for relevant asset	Council III Julie 2018.
facilities	Asset Management	of service received	١ ,	2	1	24	classes.	Information from the consultation will be used in future asset management plans, including the Drainage and Roads asset management plans.
lacilities	Asset Wallagement	of service received	3		1	24	Classes.	Information from the Consultation will be used in future asset management plans, including the brainage and roads asset management plans.
							Develop a set of design concepts to	
							reflect the character and uniqueness	
							of the City and develop an entry	
							statement program of work to create	
Accessible, well maintained							new and improve existing entry	
and modern public open		Design concepts developed and					points including hydro-mulching,	
spaces and community		endorsed; program of works					native plants, landscaping and	Initial investigation actioned, however, it was agreed to defer this action until 2018/2019 pending the outcome of a proposed City of Kalamunda Signage Strategy under
facilities	City Branding & Style	developed	3	2	1	11	signage.	development and thereafter, direction in relation to signage scope of work and identification of proposed sign locations.
Accessible, well maintained	, , ,	· ·					Form a corporate team to develop a	
and modern public open							scope and define extent of	
spaces and community							requirements across the City for new	
facilities	City Branding & Style	Report received, scope approved	3	2	1	38	signage.	Team is formed. Scope and requirements determined.
								Significant discussions taking place across various units. Strategy defined, implementation is subject to branding process.
								Asset mapping undertaken of current signage.
							Develop a Signage Strategy and	
							associated guidelines, including	New local law being developed by Development Services, Assets also involved in developing draft directional signage. Local Law has been endorsed by the Signage Working
Accessible, well maintained							branding and Style Guide and "Park	Group.
and modern public open							and Public Location Signs", "Tourism",	
spaces and community		Signage Strategy developed and					"Directional Way Finding and Street	Project progression subject to branding project being finalised, which is on track to be completed in September 2018 as per the revised Council timeframe, following the request
facilities	City Branding & Style	endorsed	3	2	1	37	Signs" and "Parking Control Signs".	from the Kalamunda Arts Advisory Committee. As such this Action is to be rolled over to the next financial year for completion.

				Strategic	Plan Link		Priority Action - Linked to Corporate	
Performance Area	Project Goal	Expected Outcome	Goal	Outcome		Action	Business Plan	Quarterly Status
								Road improvement and construction projects include landscape enhancements to address road safety, orientation, public amenity and water sensitive urban design outcomes. These proposals are reviewed as part of engineering development design and the City's capital works program.
								Officers provide advice relevant to the natural and cultural values of the location to improve the streetscape while limiting Council's exposure to significant ongoing maintenance cost liabilities.
								In 2017/2018 a number of streetscape improvement designs were developed for implementation in Abernethy, Hale and Welshpool Roads. The City reviewed streetscape proposals as part of The Hales and a number of small lot developments in Forrestfield, High Wycombe and Wattle Grove.
								Officers also work closely with Main Roads WA for intersection and road upgrades, which include landscape improvements, for future projects at Kalamunda and Roe Highway through to Roe and Welshpool Road East. Residential road improvements are largely an outcome of local traffic treatments that include pavement and landscape upgrades, and from annual verge tree planting programs.
Accessible, well maintained							Develop design concepts and a program for improved landscaping along the verges and median strips of	In 2017/2018 the completion of planting of more than 200 trees to Sheffield and St John Roads, along with Hardey Road East and Arthur Roads in Wattle Grove has seen a significant improvement in these streets and a positive response from residents. Improved maintenance to ensure better street presentation and young tree survival has also been a focus of the operational teams.
and modern public open spaces and community facilities	City Branding & Style	The City has appealing streetscapes	3	2	1		the major arterial roads throughout the City that reflect a unique image for the City.	In 2018/2019 the City will finalise the development of a master street tree planting plan prioritising higher traffic volume streets and entries into the City. In this year officers will also prepare actions to address any recommendations for the finalised Local Environmental Strategy 2018 in reference to landscaping the City's streets.
Accessible, well maintained and modern public open spaces and community		Availability of funding researched, applications & advocacy undertaken					Seek funding opportunities and innovative partnerships to facilitate construction of the Woodlupine	
facilities	Community Facilities	where applicable	3	2	1	43	Digital Community Hub.	A concept was developed and funding opportunities are being sought after. The project was presented to Federal Ministers during the advocacy trip in September 2017.
Accessible, well maintained and modern public open spaces and community facilities	Community Facilities	Availability of funding researched, applications & advocacy undertaken where applicable		2	1		Secure funding for the Kalamunda Community Centre from Lotterywest, State government and Federal government grants and pledges.	Funding support has been sought from the Federal and State Governments and Lotterywest with a view to securing significant funding towards the development of Kalamunda Community Centre (KCC). Since then, staff have been in regular communication with a number of funding bodies, monitoring the applications and providing additional information as requested. \$2.5 million has been approved by the Lotterywest Board and Minister, subject to a number of conditions. More recently, the State Government has also announced \$3 million toward the project.
Accessible, well maintained and modern public open	Community 1 delittles		,				Following consultation and in line with the approved Building	Toward the project.
spaces and community facilities	Community Facilities	Building Rationalisation Program is delivered	,	2	1		Rationalisation Program, undertake programmed demolitions.	Three demolition projects approved as part of the 2017/2018 Capital Works Budget, with demolition undertaken during September 2017.
Accessible, well maintained	,						, ,	Meeting of the Community Reference Group held on 9 May 2018, with a key recommendation to Council being the location of the new Kalamunda Community Building to be on the site of the existing Kalamunda Community Learning Centre building. This recommendation was subsequently supported by Council at its meeting on 26 June 2018.
and modern public open spaces and community facilities	Community Facilities	Kalamunda Community Centre completed	3	2	1	ı	Design and construct the Kalamunda Community Centre.	Announcement by the State Government on 20 June 2018 of \$3million towards the construction of the Kalamunda Community Centre will now allow the funding agreements with the Federal Government and Lotterywest to be finalised. With the funding partnerships resolved the project can then proceed.
Accessible, well maintained and modern public open spaces and community facilities	Community Facilities	Recommendations on a program to address underutilised facilities		2	1		Develop a program and undertake consultation with community groups impacted by any proposed rationalisation and ensure they have alternative arrangements in place.	The potential rationalisation of Carmel Hall and Toy Library are being considered as part of the Kalamunda Community Learning Centre redevelopment project. Rationalisation projects completed for 2017/18 so far include the Pioneer Park Pavilion, Tennis Club Shelter located at the Pickering Brook Sports Ground and the Administration records storage "Green Room".
Accessible, well maintained and modern public open spaces and community	Community Facilities	Review completed, identified	3	2	1		Undertake a review of the 10 year priority actions outlined within the Community Facilities Plan, on an	records storage dream morn .
facilities	Community Facilities	initiatives implemented	۱ .	1 .	1 .	ı	annual basis.	Annual priorities have been workshopped with Councillors during May and June 2018, as part of the Annual Budget deliberation process and Long Term Financial Plan.

				Strategic	Plan Link		Priority Action - Linked to Corporate	
Performance Area	Project Goal	Expected Outcome	Goal	Outcome	Strategy	Action	Business Plan	Quarterly Status
Accessible, well maintained							Following land acquisitions - design and deliver priority infrastructure with available funds in the	Nardine/Ashby Upgrade & Extension (Portions A & B): Project recommenced following Easter, with status summarised as follows - Portion A - 90% complete with pathway and the remaining 20% of stormwater swales recommenced late June 2018, following completion of street lighting conduit installation works. Works scheduled for completion late July/early August 2018. Portion B - Contractor recommenced on site in May 2018 and has completed the majority of works associated with realignment of the Ashby Close water main however, completion of this work is subject to relocation of a HV Cable by Western Power. It is noted that 75% of the road extension component of the work is completed, with proposed widening of the Ashby Close carriageway to follow on completion of the HV Power and water main works. Works scheduled for completion late August 2018. Nardine/Milner Intersection Upgrade: Land acquisition finalised and Western Power works completed. Certified drawings and specification were to be presented early February 2018, however, the impact of recently installed ATCO Gas and Western Power underground services remains under review, with all design/tender documentation to be presented to the City in early July 2018. Ashby/Berkshire Intersection Upgrade: Relocation of the boundary fence impacted by the change of property boundary completed, with quotations received for the relocation of property water services - works to be undertaken July 2018 subject to quotation evaluation/property owner liaison. Western Power works relating to the existing street lighting completed. Intersection design is currently under review in relation to RAV7 turning movements, with all design/tender documentation to be presented to the City in early July 2018. Dundas/Berkshire/Milner Intersection Upgrade: Land acquisition finalised. Western Power works associated with undergrounding of existing overhead power infrastructure and installation of new street lighting nearing completion. All design/tender documentation to be presented to the City i
and modern public open		Forrestfield/High Wycombe					Forrestfield/High Wycombe Industrial	
spaces and community facilities	Industrial Development	Industrial Area Stage 1 infrastructure is delivered	,	,	1		Area Stage 1 Developer Contributions Plan.	Road 2A: Certified drawings, specification and the construction cost estimate has been received from the City's Design Consultant, with the project placed "On Hold" pending completion of Nardine/Ashby Upgrade & Extension works and receipt of "intersection" tenders in order to review Scheme costs and confirm direction.
Accessible, well maintained and modern public open spaces and community facilities Accessible, well maintained	Recreation Facilities & Spaces	Availability of funding researched, applications & advocacy undertaken where applicable; Stirk Park Masterplan delivered	3	2	1	32	Identify funding and oversee the effective implementation of the Stirk Park Masterplan.	The community consultation period in relation to the proposed inclusion of a skate park within the Stirk Park Master Plan closed on 30 April 2018. Council will now consider the item at the July Ordinary Council Meeting.
and modern public open spaces and community facilities Accessible, well maintained and modern public open	Recreation Facilities & Spaces	Hartfield Masterplan delivered	3	2	1	9	Complete the design and construction of the Hartfield Park Masterplan. Complete and implement the Public	Construction of Hockey Playing Fields completed. Construction of the Hockey Clubrooms continuing, with Practical Completion expected during December 2018. This includes works relating to carpark improvements and associated lighting.
spaces and community		Public Open Space Strategy					Open Space Strategy to identify	
facilities Accessible, well maintained and modern public open spaces and community facilities	Recreation Facilities & Spaces Strategic Planning	developed and endorsed Environmental Planning Strategy developed and endorsed	3	1	1		upgrade and rationalisation options. Prepare an Environmental Planning Strategy to identify key environmental considerations as an input into the new Local Planning Strategy.	Strategy adopted by Council in May. Draft strategy finalised and scheduled for presentation to August OCM for public advertising. Delayed due to the need to workshop small scale clearing on private land with Council at Strategy Session.
								Wimbridge Road Extension: Completed and operational. Woodlupine Brook Pedestrian Bridge: Completed and operational. Hale Road Widening: Project split into two stages with design review currently being advanced. Subject to receipt of final design, associated documentation and public utility services approvals, a tender is to be advertised late August/early September 2018 for the construction of Stage 1 (i.e. the section between Welshpool Road East and the Wimbridge/Arthur Roundabout), with land acquisition relating to the section from the roundabout to Tonkin Highway still to be resolved. Sheffield Road Street Lighting Upgrade: Quotation received from Western Power and is currently under review.
Accessible, well maintained and modern public open spaces and community facilities	Wattle Grove Cell 9 Project Management	Cell 9 infrastructure is delivered Forrestfield North Local Structure	3	2	1	18	Following land acquisitions - design and deliver priority infrastructure with available funds in the Wattle Grove Cell 9 Developer Contributions Plan. Plan for sustainable land use options around the future railway station. Manage consultant team to deliver structure plans to facilitate	Woodlupine Brook Living Stream Upgrade: Design approval received from both the Water Corporation and the Department of Water. Stage 2 "Plant Supply/Delivery" completed. Stage 2 "Living Stream" works (including Lot 35) nearing completion, with Practical Completion scheduled for late July 2018 weather permitting. Stage 3 "Plant Supply/Delivery" tender advertising placed on hold until July/August 2019 given acquisition of land relating to two lots located within the Stage 3 alignment still needing to be finalised. Stage 3 "Living Stream" detailed design to be finalised pending outcome of Acid Sulphate Soils investigation to be commissioned in July 2018, noting that tender advertising has been placed on hold until September 2019 given acquisition of land relating to two lots located within the Stage 3 alignment still needing to be finalised. Consultant team progressing Forrestfield North Local Structure Plans. Local Structure Plan documentation for Residential Precinct out for public advertising. Information sessions, workshops and one-on-one meetings have been carried out with landowners. Local Structure Plan documentation for TOD Precinct waiting advice from Landcorp and PTA regarding possible improvement plan and car parking. PTA recently announced that the car park will be changed to multi-decked car park. The City is seeking PTA's confirmation on the car park's land requirement (footprint), so that the LSP for TOD Precinct can
modernised	Forrestfield North	Plan finalised	3	1	1	24	subdivision and development.	be progressed accordingly.

				Strategic	Plan Link		Priority Action - Linked to Corporate	
Performance Area	Project Goal	Expected Outcome	Goal	Outcome	Strategy	Action	Business Plan	Quarterly Status
							Develop Activity Centres Plans for	
A -45: -14:							Kalamunda and Forrestfield reflecting sustainability principles into these	Kalamunda Activity Centre Plan in the process of being prepared by consultants Urbis, with key inputs being provided by the City.
Activity centres activated and modernised	Sustainable Activity Centres	Activity Centre Plans developed	,	١ ,	1	18	plans.	Forrestfield Activity Centre Plan on hold pending finalisation of the traffic study into Hale Road.
modernised	Sustainable Activity Centres	Activity centre Flans developed	1 3	_	1	10	pians.	To restrict Activity center than or more perioding minimation of the traine study into trace toda.
							Prepare an Activity Centre Strategy to	
							identify City wide future retail	
								Activity Centre Strategy in the process of being prepared. Retail planning consultant has finalised retail planning analysis with outcomes being incorporated into the report.
								Delayed due to ABS statistical data being released.
Activity centres activated and		Activity Centre Strategy developed		١.	١.		as input for a revised Local Planning	
modernised	Sustainable Activity Centres	and endorsed	3	1	1	26	Strategy.	Activity Centre precinct plans in the process of being finalised. Project timeframes stretched primarily because of resourcing constraints relating to staff movements.
							Utilise the Design Advisory Panel to	To be progressed as part of Activity Centre Plans for Kalamunda and Forrestfield.
High quality and diverse built							develop design guidelines for	, , , , , , , , , , , , , , , , , , , ,
environment	Development Design	Design guidelines developed	3	1	1	35	precincts throughout the City.	Kalamunda currently in the process of preparation. Forrestfield on hold pending finalisation of the traffic study on Hale Road. Deferred to 2019/2020 financial year.
								Information sheets review finalised.
							Regularly review, map, benchmark	
							and improve planning approval	Local planning policy review ongoing, with eight policies adopted this financial year.
High quality and diverse built	n	Community are satisfied with level		١.	١.		processes with a view to increasing customer satisfaction levels.	
environment	Planning Services	of service received	3	1	1	10	customer satisfaction levels.	Development application checklist and general application information updated.
							Gather, monitor and examine	
							customer feedback through regular	Customer feedback response for all approval letters completed.
							surveys and feedback processes to	
							continually identify and improve the	Application checklist forms to better inform applicants of City requirements have been updated.
High quality and diverse built		Community are satisfied with level					customer interface with planning	
environment	Planning Services	of service received	3	1	1	4	processes.	Tracking of planning applications and online lodgement of planning applications now available to the community.
								Prepared customer information sheets to accompany the development application checklists.
							Davidan systemar friendly process	Information Choose socioused and improved to assist the system or an planning soluted matters
High quality and diverse built		Community are satisfied with level					Develop customer friendly process maps and guidelines and make them	Information Sheets reviewed and improved to assist the customer on planning related matters.
environment	Planning Services	of service received	3	1 1	1	,	readily available to the public.	Process mapping has been undertaken for statutory planning and building.
			<u> </u>		<u> </u>		,	On line tracking of planning applications now available to the public.
High quality and diverse built		Community are satisfied with level					Implement online self-service building	
environment	Planning Services	of service received	3	1	1	5	and planning approval software.	Lodgement of Building Permits has now been improved through the City's website portal.
								Key Performance Indicators for 2017/18 finalised. Reporting monthly to ensure statutory timeframes are met.
							Develop, monitor and report KPIs to ensure all approvals are processed	Local Planning Policy P-DEV 45 Public Notifications has been reviewed and changes made to ensure more effective advertising of applications, particularly in relation to
		Identified timeframe and					within agreed timeframes and are	Local riaming routy P-D2 v3 y-Duoin kountications has been reviewed and changes made to be issure more entertive advertising or applications. The Policy was adopted by Council at the December 2017 OCM and is now being implemented.
High quality and diverse built		improvement in agreed planning					advertised and communicated	asgimicant applications. The Folicy was adopted by Council at the December 2017 Octor and is now being implemented.
environment	Planning Services	categories reported to Council	3	1	1	3	broadly and effectively.	For significant planning applications, community information session are now held.
								Approval Services are currently reviewing all existing planning policies, and preparing new policies where appropriate.
								Planning Policies Adopted:
								P-DEV 60 - Design Advisory Committees - Adopted by Council July OCM.
								P-DEV 61 - Retention and Upgrades of existing bld Creat Popular No. 1997.
			1	1				P-DEV 56 - Family Day Care Centres and Child Care Premises - Adopted by Council November OCM P-DEV 54 - Dual Density Guidelines - Adopted by Council November OCM.
								P-DEV 34 - Dublic Notification of Planning Proposals -Adopted by Council at the December OCM. P-DEV 45 - Public Notification of Planning Proposals -Adopted by Council at the December OCM.
								P-DEV 20 - Outbuildings and Sea Containers - Adoption at the February OCM.
			1	1				P-DEV 55 - Place of Worship - adopted May OCM
								P-DEV 57 - Street Fences, Walls and Gates - Adopted June OCM. Planning
			1	1				
								Policies under review:
								P-DEV 42 - Signage on Private Property
								P-DEV 22 - Commercial Vehicle Parking
			1	1				New Planning Policies:
								New raming rollies. Tiny Houses
								Consulting Rooms
			1	1	1			Aged Accommodation
							Undertake regular biennial reviews of	
							all Planning policies to ensure they	Minor Development
High quality and diverse built		Review completed, identified					are current, relevant and work in the	Tourism Development
environment	Planning Services	initiatives implemented	3	1	1	15	interest of the community.	Home Occupation and Home Business

		I		Chunchanda	Diam Limb		Building Saking Limbert & Community	
Performance Area	Project Goal	Expected Outcome	Goal	Strategic Outcome		Action	Priority Action - Linked to Corporate Business Plan	Quarterly Status
renormance Area	Project doar	Expected Outcome	Goai	Outcome	Juliategy	Action	Dusiliess Flati	Geographical Information System mapping being prepared.
								Strategy actions identified, currently in the process of being refined.
							Prepare a Housing Strategy to identify	
		Strategy is developed and					future density and redevelopment	Draft strategy documentation in the process of being prepared and reviewed.
Sustainable built environments	Diverse & Sustainable Housing	endorsed; Density targets are	,	١ ,	١ ,	25	areas as input for a revised Local Planning Strategy.	Project timeframes stretched primarily because of resourcing constraints relating to staff movements.
Sustainable built environments	Diverse & Sustamable Housing	delivered	3	1	1	23	Flamming Strategy.	Project unienames stretched primarny because or resourcing constraints relating to stan movements.
							Undertake an annual review of the	
								DCP annual review advertising complete, submissions in the process of being considered along with revisions to detailed cost estimates. Shawmac have been engaged to finalise
							Area Stage 1 Developer Contributions	cost estimates.
		Contribution scheme is managed					Plan including effective regular	
Sustainable built environments	Industrial Development	correctly	3	1	1	34	consultation with landowners.	A final review of the finalised DCP will also be undertaken by Woodsome prior to presentation to Council.
							Facilities to and a servicinia and a servicinia	All priority agreements finalised.
		Forrestfield/High Wycombe					Facilitate land acquisitions and works agreements for Forrestfield/High	Outstanding acquisitions, waiting additional funds:
		Industrial Area Stage 1					Wycombe Industrial Area Stage 1	Outstaning acquisitions, waiting auditional futures. Lot 50 Sultana Road West United States and St
Sustainable built environments	Industrial Development	infrastructure is delivered	3	1	1	20	scheme infrastructure.	Lot 51 Sultana Road West
							Prepare an Industrial Development	
							Strategy to identify and justify future	Draft document has been prepared. Scheduled for presentation to Council for public advertising June OCM.
		Industrial Development Strategy					industrial land in the City as an input	
Sustainable built environments	Industrial Development	developed and endorsed	3	1	1	28	into the new Local Planning Strategy.	Council resolved to adopted the Strategy for advertising purposes. Community engagement will commence 3 July 2018.
							Commence feasibility investigations	
							for a new urban cell in the Wattle	Feasibility report finalised and scheduled to be presented to Council July OCM.
Sustainable built environments	Strategic Planning	Feasibility study completed	3	1	1	16	Grove East area.	Council report finalised to be presented.
Sastamasic Bane crivil orinieries	ou decide richning	reasionity study completed		<u> </u>	-	10	STOVE East area.	Committee to be presented.
							Develop and implement an	
							Infrastructure and Servicing Strategy	
							to inform future transport and	
							infrastructure planning within the	Draft mapping prepared. Scope of works has been developed, with the initial drafting of the document underway.
							City, ensuring an emphasis on	Products allowables have poledy and for 2010/10 for accounting an extension for the Cityle Lord Newsian Country
		Infrastructure and Servicing					alternative transport modes and utility service provision in the City's	Budget allocation has been scheduled for 2018/19 for progression as part of the City's Local Planning Strategy.
Sustainable built environments	Strategic Planning	Strategy developed and endorsed	3	1	1	19	future growth areas.	Timeframes stretched due to staffing changes and resources.
Sastamable Bane environments	ou decide i idining	Strategy developed and endorsed	,		-	13	Tatale grown areas.	Amendment 83 report finalised and was adopted by Council at the December 2017 Ordinary Council Meeting.
							Undertake a review of Local Planning	Documentation has been sent to the Western Australian Planning Commission (WAPC). Officers are working through detailed drafting edits with WAPC before it is presented to
Sustainable built environments	Strategic Planning	Local Planning Scheme is current	3	1	1	32	Scheme No 3 (Amendment 83).	WAPC for adoption.
							Investigate and advocate for	
		Availability of funding researched,					opportunities and partnerships for	Meetings have been held with relevant members of parliament seeking funds for the Kalamunda Trails Loop project - no funding is available to date.
Containable built and an annia	T	applications & advocacy undertaken	,	١,	١,	١,	securing grants to improve cycle ways	The Rills Plant was and for white any lastic in Double 2027 Committee Collins Reference and this last 2027 to avoid a wide last and a way
Sustainable built environments	rransport Options	where applicable	3	1 2	²	3	and trails.	The Bike Plan was approved for public consultation in December 2017. Community Cycling Reference was established in July 2017 to consider suitable cycle routes.
		Availability of funding researched,					Investigate funding opportunities and	
		applications & advocacy undertaken					partnerships for Travel Smart	
Sustainable built environments	Transport Options	where applicable	3	2	2	4	initiatives to be implemented.	The PTA have been approached and are reviewing bus routes to increase public transport availability to coincide with the Forrestfield train line.
							Develop relationships with key	The City has written to the PTA to seek a status on any future bus planning for Kalamunda, and was advised that as part of the FAL project, 26 new buses will be purchased. This
							Ministers and officers in the Public	as well as more bus kilometres will provide better feeder services to both Belmont and Forrestfield stations.
							Transport Authority and seek to	
				1			undertake a review of bus services throughout Kalamunda, as well as	Transperth will carry out further modelling closer to the opening of the Forrestfield Line to ensure we use up to date population / usage figures. The analysis will include consultation with local residents. A similar process was done for both the Joondalup and Mandurah Lines.
		Review of bus services undertaken					feed in services to the Forrestfield	consultation with rocal residents. A similar process was done for both the boundaring and mandural lines.
Sustainable built environments	Transport Options	and reported	3	2	2	2	railway station.	PTA have assured that there will be improvements to the bus feeder services in Forrestfield.
			آ ا		<u> </u>		·	Agreements being progressed: Priority acquisitions have been finalised.
							Facilitate land acquisitions and works	Lot 2 Hale Road - negotiating with landowner, dispute over land valuation.
	Wattle Grove Cell 9 Project			1			agreements for Wattle Grove Cell 9	
Sustainable built environments	Management	Cell 9 infrastructure is delivered	3	1	1	21	scheme infrastructure.	Lot 28 Hale Road - negotiating with landowner, dispute over land valuation.

				Strategic I	Plan Link		Priority Action - Linked to Corporate	
Performance Area	Project Goal	Expected Outcome	Goal	Outcome	Strategy	Action	Business Plan	Quarterly Status
								2017/18 annual review in the process of being prepared.
								Land valuations complete.
								Infrastructure estimate being reviewed by the City's Assets team. Project held up due to infrastructure estimate inputs. Asset Delivery advises that the cost estimate will be
	Wattle Grove Cell 9 Project						Undertake an annual review of the	delayed to early August.
Sustainable built environments		Review completed	3	1	1	33	Cell 9 Developer Contributions Plan.	Administration costs have been reconciled by the City's finance team.
								Creative ADM were appointed and the review is complete. Team have been working on concepts to refresh based on the review recommendations.
Corporate capacity and		Review completed, identified					Undertake a review of the City's	Branding project being finalised, which is on track to be completed in September 2018 as per the revised Council timeframe, following the request from the Kalamunda Arts
capability	City Branding & Style	initiatives implemented	4	1	1	24		brationing project being minarises, which is not not to be configured in experiment 2026 as per the revised council uniterraine, following the request non-time rational ratios. Advisory Committee. As such this Action is to be rolled over to the next financial year for completion.
.,	,	,						
							Undertake annual service reviews of	
Corporate capacity and		Agreed target service level					all service areas to identify operational improvements in	
capability	Continuous Improvement	improvements	4	1	2	132	efficiency or organisational capacity.	Service reviews completed and presented to the Councillors in February.
,	·						, , ,	
							Continue to implement the	
Corporate capacity and							Kalamunda GROW program to develop a resilient, well trained and	
capability	Continuous Improvement	Annual training program delivered	4	1	2	137	highly effective organisation.	GROW deliverables for 2018/19 are complete.
	·							
								The City of Kalamunda has launched a new customer service strategy for residents and ratepayers, following its adoption in November 2017. For the first time the City of Kalamunda has introduced the new strategy to assist with ongoing initiatives for better working relationships. The Customer Service Strategy 2017 – 2021 (the Strategy) is the
								catalyst for bringing together an ongoing program of initiatives to focus the City on continually improving the customer service experience in all spaces.
								The strategy outlines the key principles, strategies, actions, and performance measures for improved customer service standards over the next four years.
								Strive to achieve a new customer service ethos and deliver on the customer service promise and principles To culturally optimise the organisation to achieve best practice customer service outcomes
								To support and train staff to feel empowered, be proactive and work collaboratively toward business objectives and customer service excellence
								To effectively communicate with our customers, internally and externally.
								The strategy responds to consistent feedback themes from internal and external customer bases around: • Customer service standards
								Timely and effective communication
								Consistently reviewing enquiry handling processes
								Respect, honesty and professionalism
								Self-service options and accessibility through technology enablement Automated transactions
								Less referrals across the organisation
							Develop, resource and regularly	Offering options and customised services
							review the Customer Service Strategy	
							service delivery that provides for	The Strategy addresses these under five key principles and outlines, objectives, actions and measures within three focus areas. 1. Service Standards: Methods for setting standards and working together better.
Corporate capacity and		Customer Service Strategy					ongoing improvements to customer	2. Communication & Culture: Staff engagement, motivation and skill development.
capability	Customer Service	developed, endorsed and delivered	4	1	2	23	services for the whole City.	3. Technology: Systems, tools and processes to support customer service delivery.
Corporate capacity and							Oversee an annual training program for all customer service staff across	
capability	Customer Service	Training program delivered	4	1	2	27	the City.	Customer Service Training was successfully undertaken in accordance with the GROW program.
								The City of Kalamunda's main IT site is now in Shenton Park, with the disaster recovery site 400km North in Geraldton. This provides us with flexibility of access, and ensures that
							Develop and regularly review the	if the administration building is knocked out, that access to vital city information will still be possible.
							City's Business Continuity Plan, to	IT Business Continuity and Disaster Recovery plans will be linked together under the overarching City Business Continuity Plan. Currently reviewing with Community Safety to
							provide an effective response to	ensure the City's Business Continuity Plan is supported.
Corporate capacity and	<u>.</u>	Business Continuity Plan reviewed					major risks that may significantly	
capability	Emergency Management	and implemented	4	1	2	103	threaten business operations. Create a team to review, map and	Consulted with City of Geraldton to study how their environment has been developed.
							reengineer where possible for	
							improvements in corporate efficiency	
							all business processes and document	
Corporate capacity and capability	Information Technology Development	Business processes identified and entered into the Promapp system		1	, ,	97	in readiness to upgrade corporate systems.	Process Mapping training will be provided in two parts. One, with the Grow Program, where staff will learn about Process Mapping. The second will be training on use of the Promapp software, to make full use of the system. Both have commenced.
	1 - 2 - 2 - 2 - 2 - 2 - 2 - 2 - 2 - 2 -					- 57	-,	The state of the state of the space of the s

				Strategic	Plan Link		Priority Action - Linked to Corporate	
Performance Area	Project Goal	Expected Outcome	Goal	Outcome		Action	Business Plan	Quarterly Status
								General Ledger visioning exercises have been completed, and process maps have been provided to IT Vision.
C	Information Technology	Current Corporate Systems					Continue to work positively within the	
Corporate capacity and capability	Information Technology Development	reviewed, issues or gaps identified, solutions developed in collaboration	١,	1	,	92	Altus Collaboration Consortium to upgrade all key corporate systems.	There have been delays, with the Inspections Module predominantly, as it has been delivered via new project methodology.
саравшеу	Development	Solutions developed in conaboration	-			- 32	apprade an key corporate systems.	Focus still remains on the Altus Project and Information Security.
							Implement the Information	,
							Communication Technology Strategy	Tenders Management module is now live, and the Inspections Module is nearing completion. The General Ledger project is now underway with a number of workshops already
Corporate capacity and	Information Technology	Information Communication					and report progress against the plan	being held to obtain business requirements. Workshops held have been Accounts Payable, Accounts Receivable and Bank Reconciliation and the overarching Core Financials
capability	Development	Technology Strategy is delivered	4	1	2	110	quarterly.	Project workshop.
							Investigate, identify, test and	Mobility first is still a guiding principle when developing Altus products.
							implement the use of mobile	A final Fire Inspections workshop meeting was held the week beginning 2 July 2018 to finalise and refine Fire Inspections requirements, this is scheduled to be released end of
Corporate capacity and	Information Technology	Mobile applications developed and					technology applications to drive	September 2018.
capability	Development	implemented	4	1	2	112	efficiency for officers in the field.	
								Implemented the new Records System. The next stage is to ensure that the system is used to its full potential.
								An Altus Electronic Content Management system (ECM) Working Group has been created, with Power Users involved. This will investigate issues, suggest enhancements, and
							Investigate and replace/upgrade the	help with the changing of processes to reflect the greater capabilities of the new system.
							City's records management system	
Corporate capacity and	Information Technology	New records management system					with a modern and highly efficient	Altus ECM Working Group has commenced working on the Altus ECM Implementation Phase 2. This will take 18 months as each business unit is brought across to ECM in a
capability	Development	implemented	4	1	2	111	and effective system.	staged manner.
							Faculty the Cityle accords and	New Records System has been implemented.
Corporate capacity and	Information Technology	New records management system					Ensure the City's records are maintained in accordance with the	A pour Decord Kenning Dan will be submitted to the State Records Office by the and of September 2019, to show the charge to processor. This work is continuing
capability	Development	implemented	4	1	2	109	State Records Act.	A new Record Keeping Plan will be submitted to the State Records Office by the end of September 2018, to show the change to processes. This work is continuing.
. ,		·						The Building Online submissions system will be available to all residents from 2 July 2018. The Planning Application Tracking System will also be available to all residents from 2
							Develop and implement online	July 2018.
							application services to streamline and	
Corporate capacity and capability	Information Technology Development	Online "self-service" applications developed and implemented	١,	1	,	101	improve customer access to all transactional services.	Both systems will improve transparency, and will help residents understand the process of approval. These two systems are now live.
capability	Development	developed and implemented	-	-		101	Design and implement an electronic	Altus Electronic Content Management system (ECM) has been implemented.
							archiving process to transfer City	A section of the sect
Corporate capacity and	Information Technology	Process is developed and					records from paper format to	The next stage is to get approval for the process of destruction of source records through the State Records Office. This work is continuing.
capability	Development	implemented	4	1	2	98	electronic.	
							Develop and deliver an annual rolling performance audit program of	The Auditors have completed the Annual Audit work for the 2016/17 Financial Year.
Corporate capacity and		Annual audit program is delivered					policies, processes, systems and	The factor factor of the factor for the factor for the factor for the factor factor for the factor factor for the factor factor factor for the factor factor for the factor facto
capability	Internal Audit	and reported	4	1	2	13	financial controls.	The Internal Audit function has been outsourced and the City is currently in the process of awarding an Audit contract for two years.
							Undertake a system audit of key	
							financial controls every two years and	
Corporate capacity and capability	Internal Audit	System audit completed and reported	۱ ,	1	,	17	report through the Audit and Risk Committee.	The City has completed a system audit of key financial controls and is planning the Audit program for the next round of financial control audits.
саравшеу	Internal Addit	reported		<u> </u>		17	committee.	The City has completed a system about or key minimum controls and as planning the About program for the fresh found of minimum control abouts.
							Design and develop a legal	
							framework, including policies and	Introduced internal General Counsel Advice Request forms and procedures, Legal and Governance file protection and allocation/recording system established.
Corporate capacity and		Legal Framework developed and					procedures for ensuring legal advice	
capability	Legal Services	implemented	4	1	1	47	is managed effectively. Identify and proactively pursue	Security/ permissions allocation upgraded and refined to necessary staff.
							improvements to workplace safety	
Corporate capacity and							through the Occupational Safety &	
capability	Occupational Safety & Health	Regular meetings are held	4	1	2	140	Health Committee.	All OSH Committee actions are on track. Committee activities for 2018/19 are complete.
							Monitor and report on all OSH issues	
Corporate capacity and		Safety Management Plan					and the progress of all mitigation	
capability	Occupational Safety & Health	maintained and reported	4	1	2	142	actions.	All current issues reported have been responded to.
		Induction; Ongoing training					Ensure that ongoing training and	
		sessions; Policy Register maintained						Ongoing as necessary, or otherwise as policies are reviewed or introduced.
Corporate capacity and		and all staff and Councillors aware					policies is provided to Staff and	
capability	Policies	of how to access	4	1	1	51	Council.	All policies and procedures presently under review. Preparation of global policy review report to be expected early to mid 2018.
		Baylou completed Palin Pari					Undertake a complete review of all	
Corporate capacity and		Review completed; Policy Register maintained and all staff and					Council and City policies every two years and ensure all policies are easily	
capability	Policies	Councillors aware of how to access	4	1	1	60	accessible.	All policies and procedures presently under review. Preparation of global policy review report to be expected early to mid 2018.
	1					- 50		

				Strategic	Plan Link		Priority Action - Linked to Corporate	
Performance Area	Project Goal	Expected Outcome	Goal	Outcome	Strategy	Action	Business Plan	Quarterly Status
							Ensure all local laws are current and	
C		All level level and device devices					relevant, either by developing new or	
Corporate capacity and	Statutory Compliance	All local laws reviewed within statutory timeframe	١.	١.,	١.,	40	amending existing local laws, as required.	All local laws subject to appains review
capability	Statutory Compliance	All local laws reviewed within	4	1	1	45	Ensure local laws and land use	All local laws subject to ongoing review.
		statutory timeframe; Land use					compliance in accordance with	Local law review progressing and ongoing, including review of guiding plan.
Corporate capacity and		compliance monitored and					relevant legislation and City assets are	
capability	Statutory Compliance	breaches acted on	١,	١,	1	25	protected.	Parking local law under review in the context of future parking at new station in Forrestfield (High Wycombe South).
capability	Statutory Compilance	Annual Audit and Annual Report			1		Ensure the annual audit and annual	Audit report signed off on 13 October 2017. The report and Financial Statements have been sent to the Department in line with the regulations.
Corporate capacity and		completed within statutory					report are completed before	The second state of the se
capability	Statutory Compliance	timeframes	4	1	2	53	December each year.	The Annual Report was endorsed by Council in December 2017.
.,	, , , ,						, , ,	The Annual Budget timetable has been presented to management, detailing key dates and the first and mid term budget reviews.
								Strategic Service work commencing in January 2018.
							Prepare and adopt an Annual Budget	Capital Budgets updated with actuals as of December 2017 and released to Operations staff for review.
							to guide the distribution of funding	Incorporated Business Unit Planning and Performance metrics into budget planner.
Corporate capacity and		Budget variance within 10% and					for City operations in line with Local	WFP costings are being confirmed by managers.
capability	Statutory Compliance	completion by May	4	1	2	61	Government Financial Regulations.	Rates Modelling draft complete.
							Ensure the Compliance Audit Return	
		Compliance Audit completed					is completed and lodged on time in	
Corporate capacity and		accurately within statutory					accordance with the Local	
capability	Statutory Compliance	timeframe	4	1	1	53	Government Act.	Compliance Audit Return was lodged on Thursday 29 March 2018, as required by regulation 15 of the Local Government (Audit) Regulations 1996 (WA).
							Ensure financial ratios are closely	Under review each month. Asset Ratios are heavily impacted with the higher depreciation for the infrastructure category.
1							monitored and used to drive budget	
Corporate capacity and		Financial ratios determined and					decisions and are regularly reported	Adoption of new Revenue standards will have a negative impact on Current and Own Source Ratios as prepaid Rates will no longer be required to be recognised as income in the
capability	Statutory Compliance	reported	4	1	2	49	to Council.	year of receipt.
		B					Ensure the gift register is maintained	
Corporate capacity and	Statutary Consultaria	Register kept in accordance with	١.	١.	١.		and Staff and Councillors are aware of their requirements to disclose.	
capability	Statutory Compliance	Local Government Act	4	1	1	55	Ensure the Delegations Register is	Ongoing. Process under review to ensure online versions available at all times.
Corporate capacity and		Review completed within statutory					reviewed annually, in line with the	
capability	Statutory Compliance	timeframe	۱ ,	1	1	5/	Local Government Act.	Reviewed once every financial year pursuant to section 5.46(2) of the Local Government Act.
capability	Statutory Compilance	timename			1	J-	Undertake an employee perceptions	neverted once every minimal year paradint to section 3-4027 of the total doternment sect
							and satisfaction survey	
Corporate capacity and		Survey distributed to all staff for					(Organisational Health Check) every	
capability	Workforce Planning	completion every two years	4	1	2	146	two years.	Survey complete.
							Develop strategies to address issues	
							arising from the staff survey and	
Corporate capacity and		Survey results reported, strategies					incorporate into the Workforce Plan	
capability	Workforce Planning	developed	4	1	2	138	reviews.	2018/19 deliverables are complete.
							Implement the actions outlined in the	
							Workforce Plan, monitor progress	
		Workforce Plan is delivered, actions					against actions and report progress	
Corporate capacity and		entered into interplan for					against actions through the corporate	
capability	Workforce Planning	monitoring	4	1	2	141	reporting systems.	Workforce Plan activities for 2018/19 are complete
Corporate carit							Annually review and refine the City's	
Corporate capacity and capability	Workforce Planning	Workforce Plan review completed		1	2	125	Workforce Plan and undertake a major review every four years.	Finalised, preparing for final review and Council approval.
capability	Workforce Planning	Workforce Plan review completed	4	1		135	major review every rour years.	Finalised, preparing for final review and Council approval.
							Davidan and implement an Adversary	The Advocacy Program is underway, key messages and flagship projects have been identified and collateral developed.
		Advocacy Strategy developed and					Strategy to support the City's	The Autocacy Frogram a underway, key messages and nagamp projects have been identified allo conditional developed.
Outstanding leadership	Advocacy	endorsed	Ι ,	,	,	.	approach to professional advocacy.	An advocacy mission was undertaken in September 2017.
totanama reductionip		5.1401364		 	<u> </u>	T 1	are out to professional advocacy.	, and the state of
							Maintain a regular annual program of	
							engagement with all local State and	Meetings with the new State Government Ministers have been occurring. Monthly meetings with Local Members have occurred.
		Increase in project ready plans					Federal politicians, all Ministers and	, , , , , , , , , , , , , , , , , , , ,
Outstanding leadership	Advocacy	identified for funding opportunities	4	2	2	6	all Shadow Ministers.	All meetings are reported to Council via the weekly Councillors Information Bulletin.
, i	<u>'</u>							
							Continue to participate in activities	The City attends all Perth Airport activities and meeting of the PAMG.
Outstanding leadership	Advocacy	Regular meetings are held	4	2	2	4	concerning the Perth Airport.	Meetings are held quarterly.
		·					· · · · · · · · · · · · · · · · · · ·	

				Strategic	Plan Link		Priority Action - Linked to Corporate	
Performance Area	Project Goal	Expected Outcome	Goal	Outcome		Action	Business Plan	Quarterly Status
		Representation on external bodies					Actively seek City representation on external bodies and provide support to Elected Members and Senior Officers to actively participate in professional and/or industry disciplines that will further enhance	The City has broad representation on external committees including WALGA State Council, EMRC, RDA, IPWEA, LGMA, Parks and Leisure Australia, Kalamunda Chamber of Commerce, IPWEA Asset Management Group, LG Chief Officers group, Perth Airport Management Group, Planning Institute Australia, and supports many local groups through
Outstanding leadership	Advocacy	maintained or increased	4	2	2	2	the image of the City.	its community development efforts.
Outstanding leadership	Councillor Support	All new Councillors receive induction, at least one training session held per year	4	1	1	50	Ensure effective induction and ongoing training is provided to Elected Members.	Ongoing training is available to Councillors and updates on relevant legal and governance matters are provided as required, or on instruction from the Chief Executive Officer.
Outstanding leadership	Councillor Support	Governance & Policy Framework review undertaken	4	1	1	52	Ensure that the Governance & Policy Framework is used to guide Councillors and is reviewed every two years prior to Council elections.	The Governance and Policy Framework has been reviewed and was accepted by Council in November 2017.
Outside and in a local description	Disk Management	The City has a transparent risk framework that is constantly being	_		,	45	Implement the City's Risk Management Plan and identify major risks, determine risk tolerance levels	
Outstanding leadership	Risk Management	monitored Code of Conduct reviewed and	4	1	2	15	and apply mitigation responses. Review the City's current Code of Conduct in alignment with the release of a Model Code of Conduct for local government and implement through induction, ongoing training and	Council will review the Risk Profile as part of February's Strategic Review. Code of Conduct for Elected Members and City Staff was reviewed in March 2017 and is currently again under review. People Services is conducting an initial review at present, after which, General Counsel will finalise and present to the Chief Executive Officer and to Council.
Outstanding leadership	Statutory Compliance	endorsed	4	1	2	84	awareness-raising.	Ongoing training and awareness raising to be provided through in house seminar series.
Participation & consultation	Community Consultation, Communication & Engagement	Annual perception survey is undertaken and reported to Council	4	1	2	19	Conduct a biennial survey of residents to measure community perception of City services.	Catalyse perception survey market research phase complete. Report finalised.
Participation & consultation	Community Consultation, Communication & Engagement	Improvement in community engagement perception	4	2	1	8	Implement the actions outlined in the Community Engagement Strategy, to deliver best practice approaches for community engagement initiatives.	All actions in the Community Engagement Strategy, Kalamunda Engages, have been utilised for engagement campaigns. The Strategy is being used as tool to deliver the City's community engagement activities.
Participation & consultation	Community Consultation, Communication & Engagement	Improvement in community engagement perception	4	2	1	15	Utilising the GROW program, develop an ongoing training program for all staff involved in community engagement, raising awareness of the City's Strategy and processes.	Work is complete for this financial year. Induction process is including a significant focus on Community Engagement for all new staff, with the policy, procedure and strategy and tools all explained and sent to all new staff. Also available via the intranet and sent to all Managers post adoption. Formal training across the organisation has taken place regarding Kalamunda Engages, along with IAP2 training to ensure staff understand the theory behind the processes. New Community engagement template implemented and rolled out for all campaigns using the strategy and model.
Participation & consultation	Community Consultation, Communication & Engagement	New website implemented, other digital platforms investigated and developed as appropriate	4	1	2	25	Improve communication with the community through the ongoing review and development of the website and other digital platforms.	Web review and maintenance ongoing. New developments include the expansion of our Community Engagement Software and Mapping Functionality for the community. Engagement HQ has allowed for increased two way communication that the City has previously not had in an electronic medium. It has been very well received with positive feedback from the community, as well as a high level of use. The use of the City's social media platforms has proven to be a valuable two-way communication tool for a large section of the community. A dedicated digital officer has seen the City's profile grow to over 5,000 followers, information reaching into the tens of thousands of viewers over week-long time frames and the vast majority of community enquiries being responded to in under 24 hours.
Participation & consultation Participation & consultation	Community Consultation, Communication & Engagement Community Consultation, Community Consultation & Engagement	Program of engagement developed Social Media Strategy developed and implemented	4	2	2	3	Continue to hold regular meetings with stakeholders as part of an ongoing process of building and maintaining better stakeholder relations within the local community. Develop guidance and training for use of social media applications and technologies.	A Stakeholder Community Engagement Plan is complete and will be presented to Council in April 2018. Ongoing guidance is available through a dedicated resource.

				Strategic	Plan Link		Priority Action - Linked to Corporate	
Performance Area	Project Goal	Expected Outcome	Goal	Outcome		Action	Business Plan	Quarterly Status
	,							
							Develop a social media strategy that	Social media officer has developed and is now implementing Social Media plans for key contact centres including Libraries, Recreation, Kalamunda Performing Arts Centre.
	Community Consultation,	Social Media Strategy developed					clearly shows how social media will	
Participation & consultation	Communication & Engagement	and implemented	4	1	2	20	best be deployed.	Social media strategy has proven very effective with a growing trend in community interactions on platforms such as facebook.
		Forrestfield North Community and					Implement the actions outlined in the	
		Stakeholder Engagement and					Forrestfield North Community and	Project currently being undertaken.
		Communications Strategy is					Stakeholder Engagement and	
Participation & consultation	Forrestfield North	delivered	4	2	1	16	Communications Strategy.	Initial consultation complete with submissions closing 2 July 2018.
							Prepare and publish all Agendas and	
							Minutes of Council and Committee	
		Agendas and Minutes published					meetings in accordance with	
Participation & consultation	Meetings of Council	within statutory timeframes	4	1	1	58	legislation.	Ongoing as per legislative requirements.
		Community Perception Survey -					Deliver well-coordinated and targeted	
		increased positive attitude towards		١	١		PR and marketing programs to raise	Continuing with Connect newsletter, new monthly newsletter in local papers, significant focus on community engagement, e-news, timely and relevant media releases and
Participation & consultation	Public Relations & Marketing	the City	4	1	1	20	the profile and image of the City.	responses, as well new digital programs per project that we assist with across the organisation.
								A joint campaign strategy was entered in partnership with the City of Swan and Town of Bassendean with a Call to Nominate campaign. Promotion has been broad.
							Develop and implement campaigns to	, , , , , , , , , , , , , , , , , , , ,
Wide and diverse		Campaign developed and delivered					encourage increased participation in	We also participated in the Midland Councillor Nomination Event and held a nominee information night including a Mock Meeting, that received press coverage. Successful
representation	Elections	prior to election	١.		١.	٦,	Council elections.	
representation	Elections	prior to election	4	1	1	21	Encourage diversity in Council	outcome with participation increased in line with objectives.
Wide and diverse		Campaign developed and delivered					activities from minority groups and	Promotion for all services focus on encouraging diversity, with use of imagery and language targeted at specific groups as a part of communication and engagement undertaken
representation	Elections	prior to election	١,	1	1	22	young citizens.	remotion for an exercise rocus on encouraging oversity, with use of imagery and ranguage rangered at specific groups as a part of communication and engagement undertaken to inform, consult, involve and collaborate with community.
representation	Liections	prior to election	4	1	1 1		young citizens.	to inform, consuit, involve and conductate with community.

Ord	inary Council Meeting - 28 August 2018 At	tachments		Attachm	ent 10.2.1.2
Scorecard Name * Council Scoreca	ırd	Date From 01-Jul-2017	Date To 30-Jun-2018		
LINKED ITEMS		UNIT	TARGET	ACTUAL	INDICATOR
** Customer Serv COMMENTS:	ice N/A				
	stomer requests within 5 working days neasured monthly)	%	90.00	93.75	
COMMENTS:	N/A				
	coming correspondence within 5 directorate, measured monthly)	%	90.00	92.69	
COMMENTS:	N/A				
	ouncillor enquiries within 5 working ate, measured monthly)	%	95.00	100.00	
COMMENTS:	N/A				
statutory timefrar	/Certificates determined within ne	%	95.00	99.83	
COMMENTS:	103 applications received. All application	ons determined within	statutory timeframes	3. 	
* Planning applic timeframe	ations determined within statutory	%	95.00	95.71	
COMMENTS:	N/A				
* Subdivision app statutory timefrar	olications referred to the WAPC within mes	%	95.00	85.92	
COMMENTS:	8 applications processed, 6 within the st provide further information.	tatutory time frame. 2	applications required	d the applicant	to
* Compliance					
COMMENTS:	N/A				
* Risk mitigation mitigated	- number of identified risks not	#	5.00	0.00	
COMMENTS:	All risks mitigated				

%

%

%

100.00

100.00

100.00

100.00

100.00

112.22

* All Purchase Orders are compliant to the purchasing

Compliant

Compliant

* All tenders compliant with regulations

policy and legislation

Overall Performance

COMMENTS:

COMMENTS:

CITY OF KALAMUNDA STATEMENT OF FINANCIAL ACTIVITY BY NATURE AND TYPE FOR THE MONTH ENDED 31 JULY 2018

	31/07/2018	31/07/2018			
	YTD	YTD			
	Actual	Budget	Annual Budget	Var. \$	Var. %
	(b) \$	(a) \$	Sudget	(b)-(a) \$	(b)-(a)/(b) %
Net current assets at start of financial year -	•	Ť	· ·	Ť	,,
surplus/(deficit)	4,063,137	3,581,226	3,581,226	481,911	12%
	4,063,137	3,581,226	3,581,226	481,911	12%
Revenue from operating activities (excluding					
rates) Operating Grants and Subsidies	10,266	114,757	1,451,728	(104,491)	(1017.8%)
Contributions, Reimbursements and Donations	351,226	75,791	2,579,972	275,435	78.4%
	,		_,_,_,_	,	
Profit on Asset Disposal	9,416	0	0	9,416	100.0%
Fees and Charges Interest Earnings	12,568,049	12,224,123 108,472	15,759,810	343,926	2.7%
Other Revenue	20,819 1,973	6,620	1,301,727 79,473	(87,653) (4,647)	(421.0%) (235.5%)
Ex Gratia Rates Revenue	0	0	193,331	0	(200.070)
Total (Excluding Rates)	12,961,749	12,529,763	21,366,041	431,986	
Expenditure from operating activities					
Employee Costs	(1,871,720)	(1,867,264)	(24,447,883)	(4,456)	(0.2%)
Materials and Contracts Utilities Charges	(1,475,569) (135,480)	(1,752,472)	(21,933,028)	276,903	18.8% 13.8%
Depreciation (Non-Current Assets)	(853,109)	(154,169) (902,968)	(1,850,990) (10,835,774)	18,689 49,859	5.8%
Interest Expenses	(26,939)	(26,391)	(316,697)	(548)	(2.0%)
Insurance Expenses	(570,357)	(570,800)	(570,800)	443	0.1%
Other Expenditure	(2,636)	(33,060)	(1,698,699)	30,424	1154.2%
Total	(4,935,810)	(5,307,124)	(61,653,871)	371,314	
Operating activities excluded Depreciation (Non-Current Assets)	853,109	902,968	10.835.774	(49,859)	(5.8%)
(Profit)/Loss on Asset Disposal	(9,416)	902,900	10,833,774	(9,416)	100.0%
EMRC Contribution (Non-cash)	Ó	0	(1,630,348)	0	
Deferred Loan (non-current) FUSC	0	(329)	(337)	329	(100.0%)
Movement in Provisions	(40,044)	35,000	773,634	(75,044)	187.4%
Pensioners Deferred Rates Movement Total	0	0	(33,000)	0	
Total _	803,649	937,639	9,945,723	(133,990)	
Amount attributable to operating activities	12,892,725	11,741,504	(26,760,881)	1,151,221	
Investing Activities					
Proceeds from Disposal of Assets	9,416	0	0	9,416	100.0%
Non-operating Grants, Subsidies and					
Contributions	0	26,803	5,571,227	(26,803)	(100.0%)
Land and Buildings New	(126,073)	0	(2,839,154)	(126,073)	100.0%
Land and Buildings Replacement Plant and Equipment New	(952) (82,412)	(22.057)	(2,118,703)	(952) (58,455)	100.0% 70.9%
Plant and Equipment Replacement	(02,412)	(23,957) (4,166)	(287,500) (1,203,500)	4,166	(100.0%)
Furniture and Equipment	0	(4,583)	(838,300)	4,583	(100.0%)
Infrastructure Assets - Roads New	(17,768)	(200,000)	(3,361,282)	182,232	(1025.6%)
Infrastructure Assets - Roads Renewal	(327)	0	(6,323,072)	(327)	100.0%
Infrastructure Assets - Drainage New	0	0	(254,043)	0	(400.40()
Infrastructure Assets - Drainage Renewal Infrastructure Assets - Footpaths New	(127,056) (6,041)	(300,000)	(1,450,070) (830,699)	172,944 (6,041)	(136.1%) 100.0%
Infrastructure Assets - Footpaths Renewal	(49,336)	0	(435,021)	(49,336)	100.0%
Infrastructure Assets - Car Parks New	0	0	(302,895)	0	
Infrastructure Assets - Car Parks Renewal	(4,154)	0	(1,329,680)	(4,154)	100.0%
Infrastructure Assets - Parks and Ovals New	(12,375)	0	(896,458)	(12,375)	100.0%
Infractructure Accets - Barks and Ovals Banawal	(00.045)	2	(4.050.440)	(00.045)	400.00/
Infrastructure Assets - Parks and Ovals Renewal	(22,915)	0	(1,252,149)	(22,915)	100.0%
Infrastructure Assets - Capital Work-in progress	(431,231)	0	(6,257,671)	(431,231)	100.0%
Amounts attributable to investing activities	(871,224)	(505,903)	(24,408,970)	(365,321)	
Financing Activities Repayment of borrowings	(74.60.0)	(40.0==)	(057.010)	(0.4.000)	(40.10)
Self-Supporting Loan Principal	(74,624) 1,141	(40,255) 1,232	(657,818) 34,492	(34,369) (91)	(46.1%) (8.0%)
Proceeds from new borrowings	0	0	2,520,000	0	(0.070)
Capital (Developer) - Contributions	0	0	4,759,393	0	
Transfers from cash backed reserves (restricted					
assets)	102,173	32,667	12,514,813	69,506	68.0%
Transfers to cash backed reserves (restricted assets)	(6,371)	0	(1 602 060)	(6.271)	(100.09/)
Amounts attributable to financing activities	22,319	(6,356)	(1,693,069) 17,477,811	(6,371) 28,675	(100.0%)
	22,010	(0,000)	,4.1,011		
Surplus / (deficiency) before general rates	12,043,821	11,229,245	(33,692,040)	814,574	
Pata Payanua	24.045	25 705 222	20.550.010	(050.050)	(0.10)
Rate Revenue	34,915,114	35,765,392	36,556,916	(850,278)	(2.4%)
Net current assets at end of the period -					
surplus/(deficit)	46,958,935	46,994,637	2,864,875	(35,704)	(0.1%)
-					

CITY OF KALAMUNDA STATEMENT OF FINANCIAL ACTIVITY (STATUTORY REPORTING PROGRAM) FOR THE MONTH ENDED 31 JULY 2018

	24/07/2049	24/07/2049			
	31/07/2018 YTD	31/07/2018 YTD			
	Actual (b)	Budget (a)	Annual Budget	Var. \$ (b)-(a)	Var. % (b)-(a)/(b)
	\$	\$	\$	(b)-(a) \$	%
Net current assets at start of financial year					
- surplus/(deficit)	4,063,137 4,063,137	3,581,226 3,581,226	3,581,226	481,911	11.9%
Revenue from operating activities	4,065,157	3,361,220	3,361,220	401,911	
(excluding rates)					
Governance General Purpose Funding	10 43,539	9,620	115,453	(9,610)	(96100.0%)
Law, Order and Public Safety	43,539 24,771	220,614 19,393	4,483,863 572,399	(177,075) 5,378	(406.7%) 21.7%
Health	761,856	532,200	885,584	229,656	30.1%
Education and Welfare	4,379	5,791	69,517	(1,412)	(32.2%)
Community Amenities Recreation and Culture	11,642,887 84,918	11,499,309 164,408	12,444,246	143,578	1.2% (93.6%)
Transport	04,910	2,500	1,853,668 30,000	(79,490) (2,500)	(93.6%)
Economic Services	18,147	30,485	365,887	(12,338)	(68.0%)
Other Property and Services	378,750	45,443	545,423	333,307	88.0%
Total (Excluding Rates) Expenditure from operating activities	12,959,257	12,529,763	21,366,040	429,494	
Governance	(329,590)	(276,414)	(3,594,931)	(53,176)	(16.1%)
General Purpose Funding	(109,138)	(156,767)	(661,650)	47,629	43.6%
Law, Order and Public Safety	(189,241)	(166,917)	(2,107,835)	(22,324)	(11.8%)
Health Education and Welfare	(84,545)	(150,768)	(1,888,329)	66,223	78.3%
Community Amenities	(27,432) (1,726,663)	(38,281) (1,669,223)	(493,503) (16,024,638)	10,849 (57,440)	39.5% (3.3%)
Recreation and Culture	(932,482)	(1,740,508)	(20,753,961)	808,026	86.7%
Transport	(1,267,333)	(1,029,503)	(12,417,844)	(237,830)	(18.8%)
Economic Services	(71,250)	(96,736)	(1,222,528)	25,486	35.8%
Other Property and Services Total	(195,645) (4,933,319)	(5,307,124)	(2,488,653) (61,653,872)	(213,638) 373,805	(109.2%)
Operating activities excluded	(1,000,010)	(0,00.,12.)	(01,000,012)	0.0,000	
Depreciation (Non-Current Assets)	853,109	902,968	10,835,774	(49,859)	(5.8%)
(Profit)/Loss on Asset Disposal	(9,416)	0	0	(9,416)	100.0%
EMRC Contribution (Non-cash) Deferred Loan (non-current) FUSC	0	0 (329)	(1,630,348) (337)	0 329	(100.0%)
Movement in Provisions	(40,044)	35,000	773,634	(75,044)	187.4%
Pensioners Deferred Rates Movement	Ó	0	(33,000)	0	
Total _	803,649	937,639	9,945,723	(133,990)	
Amount attributable to operating activities	12,892,724	11,741,504	(26,760,883)	1,151,220	
Investing Activities	0.440			0.440	400.00/
Proceeds from Disposal of Assets Non-operating grants, subsidies and	9,416	0	0	9,416	100.0%
contributions	0	26,803	5,571,227	(26,803)	(100.0%)
Land and Buildings New	(126,073)	0	(2,839,154)	(126,073)	100.0%
Land and Buildings Replacement	(952)	0	(2,118,703)	(952)	100.0%
Plant and Equipment New Plant and Equipment Replacement	(82,412) 0	(23,957)	(287,500) (1,203,500)	(58,455) 4,166	70.9% (100.0%)
Furniture and Equipment	0	(4,166) (4,583)	(838,300)	4,583	(100.0%)
Infrastructure Assets - Roads New	(17,768)	(200,000)	(3,361,282)	182,232	(1025.6%)
Infrastructure Assets - Roads Renewal	(327)	0	(6,323,072)	(327)	100.0%
Infrastructure Assets - Drainage New Infrastructure Assets - Drainage Renewal	0 (127,056)	(300,000)	(254,043) (1,450,070)	172 044	(126 10/)
Infrastructure Assets - Footpaths New	(6,041)	(300,000)	(830,699)	172,944 (6,041)	(136.1%) 100.0%
Infrastructure Assets - Footpaths Renewal	(49,336)	0	(435,021)	(49,336)	100.0%
Infrastructure Assets - Car Parks New	0	0	(302,895)	0	
Infrastructure Assets - Car Parks Renewal	(4,154)	0	(1,329,680)	(4,154)	100.0%
Infrastructure Assets - Parks and Ovals New	(12,375)	0	(896,458)	(12,375)	100.0%
Infrastructure Assets - Parks and Ovals	(-=,,	-	(555, 155)	(,,	
Renewal	(22,915)	0	(1,252,149)	(22,915)	100.0%
Infrastructure Assets - Capital Work-in	(424 224)	0	(C 257 C74)	(424.224)	100.0%
progress Amounts attributable to investing	(431,231)	0	(6,257,671)	(431,231)	100.0%
activities	(871,224)	(505,903)	(24,408,970)	(365,321)	
Financing Activities Self-Supporting Loan Principal Income	1,141	4 222	24 402	(01)	(0.00/)
Proceeds from new borrowings	1,141	1,232 0	34,492 2,520,000	(91) 0	(8.0%)
Capital (Developer) - Contributions	0	0	4,759,393	0	
Transfers from cash backed reserves					
(restricted assets) Repayment of borrowings	102,173	32,667	12,514,813	69,506	68.0%
Transfers to cash backed reserves (restricted	(74,624)	(40,255)	(657,818)	(34,369)	(46.1%)
assets)	(6,371)	0	(1,693,069)	(6,371)	(100.0%)
Amounts attributable to financing					
activities _	22,319	(6,356)	17,477,811	28,676	
Surplus / (deficiency) before general rates _	12,043,821	11,229,245	(33,692,041)	814,574	
Rate Revenue	34,915,114	35,765,392	36,556,916	(850,278)	(2.4%)
Net current assets at end of the period -					
surplus/(deficit)	46,958,935	46,994,637	2,864,875	(35,704)	(0.1%)

1,207,260

1,669,463

1,495,383

1,526,398

Positive=Surplus (Negative=Deficit)

CITY OF KALAMUNDA NOTES TO AND FORMING PART OF THE FINANCIAL REPORT FOR THE MONTH ENDED 31 JULY 2018

NET CURRENT FUNDING POSITION

Add:

Provision for Long Service Leave

Provision for Annual Leave

	31/07/2018 \$	31/07/2017 \$
Current Assets		
Cash and Cash Equivalents (Unrestricted)	8,653,060	10,068,423
Cash and Cash Equivalents - Reserves (Restricted)	18,125,367	18,762,419
Receivables - Rates	33,350,256	31,934,880
Receivables - Sundry	581,079	166,056
Receivables -Other	17,048,482	16,116,604
Inventories	96,665	140,870
(* exclude loan receivable)	77,854,909	77,189,251
Less: Current Liabilities		
Payables	(12,770,608)	(11,215,844)
Provisions	(3,021,781)	(2,876,723)
(* exclude loan payable)	(15,792,389)	(14,092,566)
Net Current Asset Position	62,062,521	63,096,685

Less: Cash and Cash Equivalents - Reserves (Restricted) (18,125,367) (18,762,419) **Net Current Funding Position** 46,958,935 47,210,990

Chq/EFT	Date	Name	Description	Amount
1263	03/07/2018	LES MILLS ASIA PACIFIC INDUSTRIES	MONTHLY LICENCE FEE	1284.42
1264	09/07/2018	FLEETCARE PTY LTD	STAFF CONTRIBUTIONS TO NOVATED / OPERATING LEASING	4479.35
1265	10/07/2018	IINET TECHNOLOGIES PTY LTD	INTERNET ACCESS	1114.96
1275	11/07/2018	AUSTRALIAN TAXATION OFFICE	TAXATION	219676.85
1276	11/07/2018	WESTERN AUSTRALIAN TREASURY CORPORATION	LOAN NO. 226 FIXED COMPONENT	43026.44
1277	17/07/2018	COMMONWEALTH BANK - BUSINESS CARD	BUSINESS CORPORATE CARD - VARIOUS COSTS DIRECTOR ASSET SERVICES - \$50.00 PROCUREMENT & FINANCE OFFICER - \$3176.57 FUNCTIONS ASSISTANT - \$1541.03 FUNCTIONS CO-ORDINATOR - \$565.68 FACILITY MAINTENANCE OFFICER - \$4.69 MANAGER PEOPLE SERVICES - \$9912.05 CO-ORDINATOR LIBRARY SERVICES - \$2642.98 MANAGER CUSTOMER PUBLIC RELATIONS - \$1172.88 SUPERVISOR FACILITY MAINTENANCE - \$741.31 SENIOR PROCUREMENT OFFICER - \$516.96 DIRECTOR CORPORATE & COMMUNITY SERVICES - \$69.00 DIRECTOR DEVELOPMENT SERVICES - \$475.00	20868.15
1278	17/07/2018	WESTERN AUSTRALIAN TREASURY CORPORATION	LOAN NO. 220 FIXED COMPONENT	1290.12
1279	17/07/2018	WESTERN AUSTRALIAN TREASURY CORPORATION	LOAN NO. 221 FIXED COMPONENT	96590.44
1280	17/07/2018	WESTERN AUSTRALIAN TREASURY CORPORATION	LOAN NO. 222 FIXED COMPONENT	33950.58
1281	25/07/2018	AUSTRALIAN TAXATION OFFICE	TAXATION	206552.00
1282	26/07/2018	EASIFLEET MANAGEMENT	STAFF CONTRIBUTIONS TO NOVATED / OPERATING LEASES	3430.13
EFT64122	03/07/2018	ELEMENT ADVISORY PTY LTD	PROFESSIONAL PLANNING SERVICES FOR FORRESTFIELD NOIRTH STRUCTURE PLAN	63563.51

Chq/EFT	Date	Name	Description	Amount
EFT64123	12/07/2018	WEX AUSTRALIA PTY LTD - WRIGHT EXPRESS FUEL CARDS AUSTRALIA LTD	FUEL - PERIOD ENDING 09 JULY 2018	2281.97
EFT64124	12/07/2018	SHAWMAC PTY LTD	CONSULTING CIVIL & TRAFFIC ENGINEERS SERVICES AT FORRESTFIELD / HIGH WYCOMBE INDUSTRIAL AREA	1581.80
EFT64125	12/07/2018	SALMAT MEDIAFORCE PTY LTD	DISTRIBUTION OF FLYERS FOR EVENTS WITHIN THE CITY	1137.07
EFT64126	12/07/2018	NEVERFAIL SPRINGWATER LTD (KALA LIB)	BOTTLED WATER SUPPLIES / MAINTENANCE FOR KALAMUNDA LIBRARY	15.14
EFT64127	12/07/2018	KALAMUNDA GLASS & WINDSCREENS ON WHEELS	GLASS REPAIRS / MAINTENANCE FOR VARIOUS LOCATIONS	5186.49
EFT64128	12/07/2018	CARDNO (WA) PTY LTD	LOCAL AREA TRAFFIC MANAGEMENT ASSESSMENTS AND SOLUTION SERVICES & BLACK SPOT SUBMISSIONS	28556.00
EFT64129	12/07/2018	FREESTYLE NOW	SKATEPARK COACHING SESSION AT FORRESTFIELD SKATE PARK 26 JUNE 2018	363.00
EFT64130	12/07/2018	NEVERFAIL SPRINGWATERLTD (FORRESTFIELD LIB)	BOTTLED WATER SUPPLIES / MAINTENANCE FOR FORRESTFIELD LIBRARY	15.14
EFT64131	12/07/2018	SYRINX ENVIRONMENTAL P/L	PROGRESS PAYMENTS FOR WOODLUPINE BROOK LIVING STREAM UPGRADES	212890.39
EFT64132	12/07/2018	ELEMENT ADVISORY PTY LTD	PROFESSIONAL PLANNING SERVICES FOR FORRESTFIELD NOIRTH STRUCTURE PLAN	27343.53
EFT64133	12/07/2018	VE GRAPHICS PTY LTD	SUPPLY OF BANNERS FOR VARIOUS EVENTS	907.50
EFT64134	12/07/2018	CHILD EDUCATION SERVICES	LIBRARY SUPPLIES FOR LESMURDIE LIBRARY	482.41
EFT64135	12/07/2018	WHITE ROOM FRAMING STUDIOS	FRAMING SERVICES	425.00
EFT64136	12/07/2018	GIRL GUIDES WESTERN AUSTRALIA INC	KIDSPORT FUNDING FOR VARIOUS PLAYERS	150.00
EFT64137	12/07/2018	KOORI KIDS PTY LTD	SUPPLIES OF BEANIES & WRISTBANDS FOR NAIDOC RESOURCES	1071.90
EFT64138	12/07/2018	GUIDO & ANGELA PADULA	FOOTPATH DEPOSIT REFUND	2500.00

Chq/EFT Date	Name	Description	Amount
EFT64139 12/07/202	8 ROBYN BEARDSELL	CONSIGNMENT SUPPLIER - ZIG ZAG CULTURAL CENTRE - 01/06/18 - 30/06/18	133.00
EFT64140 12/07/203	8 DALE WARNER	DEVELOPMENT APPLICATION FEE REFUND	147.68
EFT64141 12/07/201	8 AVERIL ANNE BAKER	CONSIGNMENT SUPPLIER - ZIG ZAG CULTURAL CENTRE - 01/06/18 - 30/06/18	28.00
EFT64142 12/07/201	8 MARILYN KEYS	REFUND OF SUPPLIES PURCHASED FOR NAIDOC ACTIVITIES ART WORKSHOP	379.63
EFT64143 12/07/203	8 GILL BAXTER	CONSIGNMENT SUPPLIER - ZIG ZAG CULTURAL CENTRE - 01/06/18 - 30/06/18	26.60
EFT64144 12/07/203	8 BERYL BAINES	BUILDING APPLICATION FEE REFUND	61.65
EFT64145 12/07/20:	8 AUSTRALIAN SERVICES UNION	PAYROLL DEDUCTIONS	54.90
EFT64146 12/07/203	8 CITY OF KALAMUNDA STAFF SOCIAL CLUB	PAYROLL DEDUCTIONS	152.00
EFT64147 12/07/203	8 CHILD SUPPORT AGENCY	PAYROLL DEDUCTIONS	1158.82
EFT64148 12/07/20:	8 AUSTRALIA POST	POSTAL EXPENSES / COUNTER BILLPAY TRANSACTION FEES	3029.69
EFT64149 12/07/20:	8 BUNNINGS BUILDING SUPPLIES	HARDWARE SUPPLIES FOR VARIOUS LOCATIONS	813.78
EFT64150 12/07/203	8 COVS PARTS PTY LTD	PLANT / VEHICLE PARTS	575.30
EFT64151 12/07/203	8 LANDGATE	LAND ENQUIRIES FOR VARIOUS LOCATIONS	75.90
EFT64152 12/07/20:	8 KALAMUNDA AUTO ELECTRICS	PLANT / VEHICLE PARTS	2972.70
EFT64153 12/07/201	8 CLEANAWAY	WASTE / RECYCLING & BULK BIN DISPOSAL SERVICES FEES	217081.15
EFT64154 12/07/202	8 LANDGATE - VALUATIONS	GROSS RENTAL VALUATION FEES FOR VARIOUS LOCATIONS	3749.56
EFT64155 12/07/203	8 WALKERS HARDWARE (MITRE 10)	HARDWARE SUPPLIES	156.14
EFT64156 12/07/202	8 MCKAY EARTHMOVING PTY LTD	PLANT EQUIPMENT AND OPERATOR HIRE FOR VARIOUS LOCATIONS	150079.45
EFT64157 12/07/203	8 K-LINE FENCING GROUP	FENCING SUPPLIES / REPAIRS	19747.20
EFT64158 12/07/202	8 EASTERN METROPOLITAN REGIONAL COUNCIL	BOND REFUND FOR THE USE OF THE SEMINAR ROOM AT THE ZIG ZAG CULTURAL CENTRE	83.85

Chq/EFT	Date	Name	Description	Amount
EFT64159	12/07/2018	BORAL CONSTRUCTION MATERIALS GROUP	ROAD MATERIALS FOR VARIOUS LOCATIONS	911.74
EFT64160	12/07/2018	DOMUS NURSERY	GARDEN SUPPLIES FOR VARIOUS LOCATIONS	989.34
EFT64161	12/07/2018	VODAFONE HUTCHISON AUSTRALIA PTY LTD	COMMUNICATION EXPENSES FOR EMERGENCY SERVICES - JULY 2018	2027.41
EFT64162	12/07/2018	FASTA COURIERS	COURIER FEES	156.67
EFT64163	12/07/2018	SG ENVIRO	SEPTIC / GREASE TANK CLEAN OUT SERVICES AT VARIOUS LOCATIONS	597.74
EFT64164	12/07/2018	MAJOR MOTORS PTY LTD	PLANT / VEHICLE PARTS	154.50
EFT64165	12/07/2018	ALSCO LINEN SERVICE	LINEN HIRE / LAUNDRY SERVICES / CLEANING SUPPLIES	407.94
EFT64166	12/07/2018	BRADOCK PODIATRY SERVICES PTY LTD	PODIATRY SERVICES AT JACK HEALEY CENTRE	1288.55
EFT64167	12/07/2018	KALA BOB KATS PTY LTD	PLANT EQUIPMENT AND OPERATOR HIRE FOR VARIOUS LOCATIONS	5445.00
EFT64168	12/07/2018	SYNERGY	POWER CHARGES	121921.05
EFT64169	12/07/2018	ALINTA ENERGY	GAS CHARGES	133.10
EFT64170	12/07/2018	STEWART & HEATON CLOTHING CO PTY LTD	FIRE PROTECTION WEAR / SUPPLIES	1374.47
EFT64171	12/07/2018	DEPARTMENT OF PREMIER & CABINET - STATE LAW PUBLISHER	GOVERNMENT GAZETTE ADVERTISING	296.84
EFT64172	12/07/2018	GRONBEK SECURITY	SECURITY KEY SERVICES TO VARIOUS LOCATIONS	2250.58
EFT64173	12/07/2018	GRIMES CONTRACTING PTY LTD	CONTRACTOR BUILDING MAINTENANCE FOR VARIOUS BUILDINGS	10292.01
EFT64174	12/07/2018	WESTSIDE FIRE SERVICES	TESTING AND INSPECTION OF FIRE EQUIPMENT / SUPPLIES	970.01
EFT64175	12/07/2018	KALAMUNDA STATE EMERGENCY SERVICE (SES)	REIMBURSEMENT - GOODS AND SERVICES	5711.49
EFT64176	12/07/2018	AUSTRALASIAN PERFORMING RIGHTS ASSOCIATION (APRA)	LICENCE FEE FOR THE USE OF COPYRIGHT MUSIC AT HARTFIELD PARK & HIGH WYCOMBE RECREATION CENTRE	1525.26
EFT64177	12/07/2018	MARKETFORCE PTY LTD	ADVERTISING FOR VARIOUS JOBS / EVENTS	5062.21

Chq/EFT	Date	Name	Description	Amount
EFT64178	12/07/2018	IT VISION AUSTRALIA PTY LTD	2018/2019 ANNUAL LICENCE FEE SYNERGYSOFT DATABASE	98804.42
EFT64179	12/07/2018	KALAMUNDA YOUTH SWING BAND	HALL & GRAND PIANO BOND REFUND	910.00
EFT64180	12/07/2018	LESMURDIE SENIOR HIGH SCHOOL	REIMBURSEMENT FOR PAYMENTS RECEIVED FOR LOST & DAMAGED SCHOOL STOCK	45.60
EFT64181	12/07/2018	LO-GO APPOINTMENTS	HIRE OF TEMPORARY STAFF FOR DEPOT / ADMIN	3527.92
EFT64182	12/07/2018	STAFF AUSTRALIA	HIRE OF TEMPORARY STAFF FOR DEPOT / ADMIN	4756.69
EFT64183	12/07/2018	WESTERN AUSTRALIAN TREASURY CORPORATION	GOVERNMENT GUARANTEE FEE INVOICE - JUNE 2018	20052.82
EFT64184	12/07/2018	GREEN SKILLS (ECOJOBS)	LABOUR ASSISTANCE FOR TREE PLANTING	1895.30
EFT64185	12/07/2018	AUSTRALIAN INSTITUTE OF MANAGEMENT	TWO X TWO HOUR WORKSHOPS - PERFORMANCE MANAGEMENT 'THE PERFORMANCE' AND PROCESS MAPPING TRAINING	14410.00
EFT64186	12/07/2018	LOVEGROVE TURF SERVICES	TURF MAINTENANCE / SERVICES AT VARIOUS LOCATIONS	550.05
EFT64187	12/07/2018	KALAMUNDA & DISTRICTS HISTORICAL SOCIETY	CONSIGNMENT SUPPLIER - ZIG ZAG CULTURAL CENTRE - 01/06/18 - 30/06/18	90.30
EFT64188	12/07/2018	KALAMUNDA CHRISTIAN SCHOOL	KIDSPORT FUNDING FOR VARIOUS PLAYERS	165.00
EFT64189	12/07/2018	CRABBS KALAMUNDA (IGA)	GROCERY SUPPLIES FOR VARIOUS FUNCTIONS	319.91
EFT64190	12/07/2018	STAGE FX	TECHNICIAN SERVICES FOR AUSTRALIA DAY 2018 CEREMONY	800.00
EFT64191	12/07/2018	FORRESTFIELD FOOTBALL CLUB	KIDSPORT FUNDING FOR VARIOUS PLAYERS	130.00
EFT64192	12/07/2018	VENTURA HOMES PTY LTD	FOOTPATH DEPOSIT REFUND	2500.00
EFT64193	12/07/2018	1ST WALLISTON SCOUT GROUP	KIDSPORT FUNDING FOR VARIOUS PLAYERS	900.00
EFT64194	12/07/2018	DALE ALCOCK HOMES PTY LTD	FOOTPATH DEPOSIT REFUND	2500.00
EFT64195	12/07/2018	KALAMUNDA VOLUNTEER BUSHFIRE BRIGADE	REIMBURSEMENT COSTS FOR VOLUNTEER BUSHFIRE BRIGADE	855.02
EFT64196	12/07/2018	COUNTRY LEISURE CENTRE	DEVELOPMENT APPLICATION FEE REFUND	147.00

Chq/EFT	Date	Name	Description	Amount
EFT64197	12/07/2018	OCE CORPORATE PTY LTD - OFFICE CLEANING EXPERTS PTY LTD	CLEANING SERVICES / CONSUMABLES FOR VARIOUS LOCATIONS	37593.12
EFT64198	12/07/2018	HILLS BMX CLUB (INC)	KEY BOND REFUND	50.00
EFT64199	12/07/2018	WATTLE GROVE VETERINARY HOSPITAL	VETERINARY FEES	20.00
EFT64200	12/07/2018	PLUNKETT HOMES (1903) PTY LTD	FOOTPATH DEPOSIT REFUND	2500.00
EFT64201	12/07/2018	GCS SERVICES	PLUMBING SERVICES TO VARIOUS LOCATIONS	143.00
EFT64202	12/07/2018	MIDWAY FORD (WA)	SUPPLY OF 2 NEW VEHICLES & PLANT / VEHICLE PARTS	50203.10
EFT64203	12/07/2018	TOTAL EDEN PTY LTD	IRRIGATION DESIGN TO PROVIDE TENDER DOCUMENTATION FOR WOODLUPINE BROOK STAGE 2	4150.00
EFT64204	12/07/2018	HAWLEY'S BOBCAT SERVICE	PLANT EQUIPMENT AND OPERATOR HIRE FOR VARIOUS LOCATIONS	5954.85
EFT64205	12/07/2018	KALAMUNDA & DISTRICTS BASKETBALL ASSOCIATION INC	KIDSPORT FUNDING FOR VARIOUS PLAYERS	80.00
EFT64206	12/07/2018	LOCAL GOVERNMENT PROFESSIONALS AUSTRALIA (WA DIVISION)	REGISTRATION FOR 6 STAFF TO ATTEND INDUCTION TO LOCAL GOVERNMENT	2010.00
EFT64207	12/07/2018	TECHNOLOGY ONE LTD	REGISTRATION FOR 6 STAFF TO ATTEND QGIS KICKSTART TRAINING	5808.00
EFT64208	12/07/2018	SCANLAN SURVEYS PTY LTD	SURVEYING CONSULTING SERVICES AT 63 GOOSEBERRY HILL ROAD GOOSEBERRY HILL	2035.00
EFT64209	12/07/2018	GHD PTY LTD	ENGINEERING, ARCHITECTURE & ENVIRONMENTAL CONSULTING SERVICES FOR VARIOUS LOCATIONS	24999.70
EFT64210	12/07/2018	ANNA HAMERSLEY	CONSIGNMENT SUPPLIER - ZIG ZAG CULTURAL CENTRE - 01/06/18 - 30/06/18	58.45
EFT64211	12/07/2018	AMEREX FIRE (WA) (E FIRE AND SAFETY)	FIRE EQUIPMENT MAINTENANCE FOR VARIOUS LOCATIONS	1287.00
EFT64212	12/07/2018	HILL TOP GROUP PTY	CONTRACTOR BUILDING MAINTENANCE FOR VARIOUS BUILDINGS	22384.33

Chq/EFT	Date	Name	Description	Amount
EFT64213	12/07/2018	BUILDING COMMISSION - DEPARTMENT OF MINES, INDUSTRY REGULATION & SAFETY	BUILDING LEVY - JUNE 2018	10730.16
EFT64214	12/07/2018	LIFTING BY DESIGN PTY LTD	PLANT / VEHICLE PARTS	435.60
EFT64215	12/07/2018	MOIRA A COURT	CONSIGNMENT SUPPLIER - ZIG ZAG CULTURAL CENTRE - 01/06/18 - 30/06/18	3.50
EFT64216	12/07/2018	ENGIE MECHANICAL SERVICES AUSTRALIA PTY LTD	AIRCONDITIONING MAINTENANCE / REPAIRS FOR VARIOUS LOCATIONS	3337.88
EFT64217	12/07/2018	AUTO ONE KALAMUNDA	PLANT / VEHICLE PARTS	738.85
EFT64218	12/07/2018	A KAPPELLA MUNDA CHOIR	HALL & KEY BOND REFUND	550.00
EFT64219	12/07/2018	WEST AUSTRALIAN NEWSPAPERS HOLDINGS LTD	ZIG ZAG GALLERY ADVERTISING - WHAT'S ON IN THE WEST	353.10
EFT64220	12/07/2018	MCDOWALL AFFLECK PTY LTD	HARTFIELD PARK HOCKEY FIELDS – CARPARK LAYOUT AND DESIGN	5390.00
EFT64221	12/07/2018	KANYANA WILDLIFE REHABILITION CENTRE INC	CONSIGNMENT SUPPLIER - ZIG ZAG CULTURAL CENTRE - 01/06/18 - 30/06/18	373.60
EFT64222	12/07/2018	PERRY ENVIRONMENTAL CONTRACTING	WEED CONTROL AT VARIOUS LOCATIONS	7000.00
EFT64223	12/07/2018	BIG W (AR W1.C3.U.07)	SUPPLIES FOR USE IN SCHOOL HOLIDAY PROGRAMS	398.00
EFT64224	12/07/2018	FOOD TECHNOLOGY SERVICES PTY LTD	HIRE OF TEMPORARY STAFF FOR HEALTH DEPARTMENT	2691.15
EFT64225	12/07/2018	OZSCOT HORTICULTURE	ASSORTED TUBE STOCK FOR INFILL PLANTING ACROSS CATEGORY 2 RESERVES.	970.20
EFT64226	12/07/2018	RECORDS AND INFORMATION MANAGEMENT PROFESSIONALS AUSTRALASIA	MEMBERSHIP RENEWAL FEES 1 JULY 2018 TO 30 JUNE 2019	495.00
EFT64227	12/07/2018	LINDA V NAPIER	CONSIGNMENT SUPPLIER - ZIG ZAG CULTURAL CENTRE - 01/06/18 - 30/06/18	14.00
EFT64228	12/07/2018	PORTER CONSULTING ENGINEERS	ENGINEERING CONSULTING SERVICES FOR HALE ROAD/WOOLWORTHS DRIVE INTERSECTION AND COMMERCIAL ACCESS REVIEW & ARTHUR RD	6382.20

Chq/EFT	Date	Name	Description ROUNDABOUT & ROAD EXTENSION INFRASTRUCTURE PROJECT	Amount
EFT64229 EFT64230 EFT64231		WOOLWORTHS GROUP LIMITED AFFORDABLE LIVING HOMES FORRESTFIELD TENNIS CLUB (INC)	GROCERY SUPPLIES FOR VARIOUS FUNCTIONS FOOTPATH DEPOSIT REFUND FORRESTFIELD TENNIS CLUB HIRE FEES FROM HARTFIELD PARK RECREATION CENTE - 01/06/18 - 30/06/18	79.93 2500.00 8.00
EFT64232 EFT64233 EFT64234	12/07/2018 12/07/2018 12/07/2018	GLENDA DAWN CHARLTON (PODIATRY)	SECURITY SERVICES TO VARIOUS LOCATIONS PODIATRY SERVICES AT JACK HEALEY CENTRE STAFF CONTRIBUTIONS TO NOVATED / OPERATING LEASES	7116.31 1017.59 7101.31
EFT64235 EFT64236	12/07/2018 12/07/2018	BOYA EQUIPMENT PTY LTD TOM CAIRNS	SUPPLY OF 1 NEW TRACTOR FOR OPERATIONS CENTRE CONSIGNMENT SUPPLIER - ZIG ZAG CULTURAL CENTRE - 01/06/18 - 30/06/18	55990.00 4.20
EFT64237	12/07/2018	WOOD & GRIEVE ENGINEERS LTD	PROFESSIONAL SERVICES - MUNDARING WEIR RD UPGRADE DESIGN, SURVEY AND DOCUMENTATION	25113.61
EFT64238	12/07/2018	SHIRLEY SPENCER	CONSIGNMENT SUPPLIER - ZIG ZAG CULTURAL CENTRE - 01/06/18 - 30/06/18	94.50
EFT64239	12/07/2018	HARVEY NORMAN AV/IT SUPERSTORE MIDLAND	SUPPLY OF A REPLACEMENT MICROWAVR FOR FALLS FARM	164.00
EFT64240	12/07/2018	KALAMUNDA MENS SHED INC	CONSTRUCT & SUPPLY RECYCLE BENCH FOR VESTIBLE AT FRONT COUNTER	400.00
EFT64241 EFT64242 EFT64243	12/07/2018	CANNING MEWS STRATA DRAINFLOW SERVICES PTY LTD GUMNUTS & LAVENDER	KEY BOND REFUND CLEANING / MAINTAINING STORM WATER DRAINS CONSIGNMENT SUPPLIER - ZIG ZAG CULTURAL CENTRE - 01/06/18 - 30/06/18	50.00 4881.80 17.50

EFT64244	Chq/EFT	Date	Name	Description	Amount
EFT64246	EFT64244	12/07/2018	STATE WIDE TURF SERVICES	·	1155.00
BUILDINGS CANSIGNMENT SUPPLIER - ZIG ZAG CULTURAL CANSIGNMENT SU	EFT64245	12/07/2018	KOTT GUNNING LAWYERS	LEGAL EXPENSES	16909.54
CENTRE - 01/06/18 - 30/06/18 EFT64248 12/07/2018 BEAVER TREE SERVICES TREE REMOVAL / PRUNING FOR VARIOUS 9098.10 LOCATIONS EFT64249 12/07/2018 MAGGIES NETBALL CLUB KIDSPORT FUNDING FOR VARIOUS PLAYERS 300.00 EFT64250 12/07/2018 WEST-SURE GROUP PTY LTD CASH IN TRANSIT SERVICES - JUNE 2018 SERVICES 1577.51 EFT64251 12/07/2018 DONNA JEBB CONSIGNMENT SUPPLIER - ZIG ZAG CULTURAL 18.90 CENTRE - 01/06/18 - 30/06/18 EFT64252 12/07/2018 SEWING AND CRAFT WITH MEMA DRY CLEANING / WASHING SERVICES FOR HARTFIELD PARK RECREATION CENTRE EFT64253 12/07/2018 SHENAYE HUMMERSTON NAIA TEMPLATE ASSESSMENTS FOR TOP RESERVES 20000.00 EFT64254 12/07/2018 ALISON MULCAHY CONSIGNMENT SUPPLIER - ZIG ZAG CULTURAL 6.70 CENTRE - 01/06/18 - 30/06/18 EFT64255 12/07/2018 THE PETAL PRESS CONSIGNMENT SUPPLIER - ZIG ZAG CULTURAL 17.64 CENTRE - 01/06/18 - 30/06/18 EFT64256 12/07/2018 BELMONT LITTLE ATHLETIC CENTRE KEY BOND REFUND 350.00 EFT64257 12/07/2018 KATHY ANN HASTIE HALL & KEY BOND REFUND 550.00 EFT64258 12/07/2018 KATHY ANN HASTIE HALL & KEY BOND REFUND 550.00 EFT64259 12/07/2018 CLAIRE O'NEILL - CLAIRE'S EMBROIDERY CONSIGNMENT SUPPLIER - ZIG ZAG CULTURAL 73.85 CENTRE - 01/06/18 - 30/06/18 EFT64260 12/07/2018 LINDA STONES CONSIGNMENT SUPPLIER - ZIG ZAG CULTURAL 73.85 CENTRE - 01/06/18 - 30/06/18 EFT64260 12/07/2018 LINDA STONES CONSIGNMENT SUPPLIER - ZIG ZAG CULTURAL 73.85 CENTRE - 01/06/18 - 30/06/18 EFT64261 12/07/2018 INDA STONES CONSIGNMENT SUPPLIER - ZIG ZAG CULTURAL 93.10 CENTRE - 01/06/18 - 30/06/18 EFT64261 12/07/2018 INDA STONES CONSIGNMENT SUPPLIER - ZIG ZAG CULTURAL 93.10 CENTRE - 01/06/18 - 30/06/18 EFT64261 12/07/2018 INDA STONES CONSIGNMENT SUPPLIER - ZIG ZAG CULTURAL 93.10 CENTRE - 01/06/18 - 30/06/18 EFT64261 12/07/2018 INDA STONES CONSIGNMENT SUPPLIER - ZIG ZAG CULTURAL 93.10 CENTRE - 01/06/18 - 30/06/18 EFT64261 12/07/20	EFT64246	12/07/2018	BENCHMARK MAINTENANCE SERVICES		1441.00
EFT64249	EFT64247	12/07/2018	CHRISTINE VITLER		23.10
EFT64250 12/07/2018 WEST-SURE GROUP PTY LTD CASH IN TRANSIT SERVICES - JUNE 2018 SERVICES 1577.51 EFT64251 12/07/2018 DONNA JEBB CONSIGNMENT SUPPLIER - ZIG ZAG CULTURAL CENTRE - 01/06/18 - 30/06/18 18.90 EFT64252 12/07/2018 SEWING AND CRAFT WITH MEMA DRY CLEANING / WASHING SERVICES FOR CENTRE - 01/06/18 - 30/06/18 58.00 EFT64253 12/07/2018 SHENAYE HUMMERSTON NAIA TEMPLATE ASSESSMENTS FOR TOP RESERVES ACUSTOR OF RESERVES CONSIGNMENT SUPPLIER - ZIG ZAG CULTURAL CENTRE - 01/06/18 - 30/06/18 6.70 EFT64254 12/07/2018 THE PETAL PRESS CONSIGNMENT SUPPLIER - ZIG ZAG CULTURAL CENTRE - 01/06/18 - 30/06/18 17.64 EFT64255 12/07/2018 BELMONT LITTLE ATHLETIC CENTRE KEY BOND REFUND SOLO REFUND SOLO REFTOR SOLO REFUND SOLO REFTOR SOLO REFTOR SOLO REFUND SOLO REFTOR SOLO REFTOR SOLO REFUND SOLO REFTOR SOLO	EFT64248	12/07/2018	BEAVER TREE SERVICES	•	9098.10
EFT64251 12/07/2018 DONNA JEBB CONSIGNMENT SUPPLIER - ZIG ZAG CULTURAL CENTRE - 01/06/18 - 30/06/18	EFT64249	12/07/2018	MAGGIES NETBALL CLUB	KIDSPORT FUNDING FOR VARIOUS PLAYERS	300.00
EFT64252 12/07/2018 SEWING AND CRAFT WITH MEMA DRY CLEANING / WASHING SERVICES FOR HARTFIELD PARK RECREATION CENTRE 58.00 EFT64253 12/07/2018 SHENAYE HUMMERSTON NAIA TEMPLATE ASSESSMENTS FOR TOP RESERVES 20000.00 EFT64254 12/07/2018 ALISON MULCAHY CONSIGNMENT SUPPLIER - ZIG ZAG CULTURAL CENTRE - 01/06/18 - 30/06/18 6.70 EFT64255 12/07/2018 THE PETAL PRESS CONSIGNMENT SUPPLIER - ZIG ZAG CULTURAL CENTRE - 01/06/18 - 30/06/18 17.64 EFT64256 12/07/2018 BELMONT LITTLE ATHLETIC CENTRE KEY BOND REFUND 50.00 EFT64257 12/07/2018 KATHY ANN HASTIE HALL & KEY BOND REFUND 350.00 EFT64258 12/07/2018 FIONA PULIAR HALL & KEY BOND REFUND 550.00 EFT64259 12/07/2018 CLAIRE O'NEILL - CLAIRE'S EMBROIDERY CONSIGNMENT SUPPLIER - ZIG ZAG CULTURAL CENTRE - 01/06/18 - 30/06/18 73.85 EFT64260 12/07/2018 LINDA STONES CONSIGNMENT SUPPLIER - ZIG ZAG CULTURAL CENTRE - 01/06/18 - 30/06/18 93.10 EFT64261 12/07/2018 IAN MOSS CONSIGNMENT SUPPLIER - ZIG ZAG CULTURAL CENTRE - 01/06/18 - 30/06/18 91.00	EFT64250	12/07/2018	WEST-SURE GROUP PTY LTD	CASH IN TRANSIT SERVICES - JUNE 2018 SERVICES	1577.51
HARTFIELD PARK RECREATION CENTRE	EFT64251	12/07/2018	DONNA JEBB		18.90
EFT64254 12/07/2018 ALISON MULCAHY CONSIGNMENT SUPPLIER - ZIG ZAG CULTURAL CENTRE - 01/06/18 - 30/06/18 6.70 EFT64255 12/07/2018 THE PETAL PRESS CONSIGNMENT SUPPLIER - ZIG ZAG CULTURAL CENTRE - 01/06/18 - 30/06/18 17.64 EFT64256 12/07/2018 BELMONT LITTLE ATHLETIC CENTRE KEY BOND REFUND 50.00 EFT64257 12/07/2018 KATHY ANN HASTIE HALL & KEY BOND REFUND 350.00 EFT64258 12/07/2018 FIONA PULJAR HALL & KEY BOND REFUND 550.00 EFT64259 12/07/2018 CLAIRE O'NEILL - CLAIRE'S EMBROIDERY CONSIGNMENT SUPPLIER - ZIG ZAG CULTURAL CENTRE - 01/06/18 - 30/06/18 73.85 EFT64260 12/07/2018 LINDA STONES CONSIGNMENT SUPPLIER - ZIG ZAG CULTURAL CENTRE - 01/06/18 - 30/06/18 93.10 EFT64261 12/07/2018 IAN MOSS CONSIGNMENT SUPPLIER - ZIG ZAG CULTURAL 91.00	EFT64252	12/07/2018	SEWING AND CRAFT WITH MEMA	•	58.00
CENTRE - 01/06/18 - 30/06/18 THE PETAL PRESS CONSIGNMENT SUPPLIER - ZIG ZAG CULTURAL CENTRE - 01/06/18 - 30/06/18 17.64 17.6	EFT64253	12/07/2018	SHENAYE HUMMERSTON	NAIA TEMPLATE ASSESSMENTS FOR TOP RESERVES	20000.00
CENTRE - 01/06/18 - 30/06/18 EFT64256 12/07/2018 BELMONT LITTLE ATHLETIC CENTRE KEY BOND REFUND 50.00	EFT64254	12/07/2018	ALISON MULCAHY		6.70
EFT64257 12/07/2018 KATHY ANN HASTIE HALL & KEY BOND REFUND 350.00 EFT64258 12/07/2018 FIONA PULJAR HALL & KEY BOND REFUND 550.00 EFT64259 12/07/2018 CLAIRE O'NEILL - CLAIRE'S EMBROIDERY CONSIGNMENT SUPPLIER - ZIG ZAG CULTURAL CENTRE - 01/06/18 - 30/06/18 73.85 EFT64260 12/07/2018 LINDA STONES CONSIGNMENT SUPPLIER - ZIG ZAG CULTURAL CENTRE - 01/06/18 - 30/06/18 93.10 EFT64261 12/07/2018 IAN MOSS CONSIGNMENT SUPPLIER - ZIG ZAG CULTURAL 91.00	EFT64255	12/07/2018	THE PETAL PRESS		17.64
EFT64258 12/07/2018 FIONA PULIAR HALL & KEY BOND REFUND 550.00 EFT64259 12/07/2018 CLAIRE O'NEILL - CLAIRE'S EMBROIDERY CONSIGNMENT SUPPLIER - ZIG ZAG CULTURAL CENTRE - 01/06/18 - 30/06/18 73.85 EFT64260 12/07/2018 LINDA STONES CONSIGNMENT SUPPLIER - ZIG ZAG CULTURAL CENTRE - 01/06/18 - 30/06/18 93.10 EFT64261 12/07/2018 IAN MOSS CONSIGNMENT SUPPLIER - ZIG ZAG CULTURAL 91.00	EFT64256	12/07/2018	BELMONT LITTLE ATHLETIC CENTRE	KEY BOND REFUND	50.00
EFT64259 12/07/2018 CLAIRE O'NEILL - CLAIRE'S EMBROIDERY CONSIGNMENT SUPPLIER - ZIG ZAG CULTURAL CENTRE - 01/06/18 - 30/06/18 73.85 EFT64260 12/07/2018 LINDA STONES CONSIGNMENT SUPPLIER - ZIG ZAG CULTURAL CENTRE - 01/06/18 - 30/06/18 93.10 EFT64261 12/07/2018 IAN MOSS CONSIGNMENT SUPPLIER - ZIG ZAG CULTURAL 91.00 91.00	EFT64257	12/07/2018	KATHY ANN HASTIE	HALL & KEY BOND REFUND	350.00
CENTRE - 01/06/18 - 30/06/18 EFT64260 12/07/2018 LINDA STONES CONSIGNMENT SUPPLIER - ZIG ZAG CULTURAL 93.10 CENTRE - 01/06/18 - 30/06/18 EFT64261 12/07/2018 IAN MOSS CONSIGNMENT SUPPLIER - ZIG ZAG CULTURAL 91.00	EFT64258	12/07/2018	FIONA PULJAR	HALL & KEY BOND REFUND	550.00
CENTRE - 01/06/18 - 30/06/18 EFT64261 12/07/2018 IAN MOSS CONSIGNMENT SUPPLIER - ZIG ZAG CULTURAL 91.00	EFT64259	12/07/2018	CLAIRE O'NEILL - CLAIRE'S EMBROIDERY		73.85
• •	EFT64260	12/07/2018	LINDA STONES		93.10
	EFT64261	12/07/2018	IAN MOSS		91.00

Chq/EFT	Date	Name	Description	Amount
EFT64262	12/07/2018	LEWIS FAMILY TRUST T/A DATA TECH SERVICES	BUILDING MAINTENANCE TELEPHONE / SECURITY LINE REPAIR WORK AT WOODLUPINE CENTRE	605.00
EFT64263	12/07/2018	PETER FALCONER	CONSIGNMENT SUPPLIER - ZIG ZAG CULTURAL CENTRE - 01/06/18 - 30/06/18	2.10
EFT64264	12/07/2018	JANICE PITTMAN	CONSIGNMENT SUPPLIER - ZIG ZAG CULTURAL CENTRE - 01/06/18 - 30/06/18	15.40
EFT64265	12/07/2018	SAFE T CARD AUSTRALIA PTY LTD	MONTHLY MONITORING CHARGES FOR VARIOUS LOCATIONS	99.00
EFT64266	12/07/2018	TOURISM COUNCIL WA	ATAP RENEWAL MEMBERSHIP FEE 2018/19	1579.00
EFT64267	12/07/2018	MASUDUR RAHMAN	HALL & KEY BOND REFUND LESS SECURITY CALL OUT FEE	267.50
EFT64268	12/07/2018	BANG THE TABLE	ENGAGEMENT HQ LICENCE - 01/07/18 - 30/06/19	20350.00
EFT64269	12/07/2018	KALAMUNDA ELECTRICS	ELECTRICAL REPAIRS / MAINTENANCE FOR VARIOUS LOCATIONS	95954.60
EFT64270	12/07/2018	DAVID GREEN	CONSIGNMENT SUPPLIER - ZIG ZAG CULTURAL CENTRE - 01/06/18 - 30/06/18	41.79
EFT64271	12/07/2018	JB HI-FI COMMERCIAL	VARIOUS ELECTRICAL / COMPUTER / ACCESSORY SUPPLIES	466.15
EFT64272	12/07/2018	HILLS DISTRICT CALISTHENICS CLUB	KIDSPORT FUNDING FOR VARIOUS PLAYERS	150.00
EFT64273	12/07/2018	KALAMUNDA DISTRICTS RUGBY UNION CLUB	KIDSPORT FUNDING FOR VARIOUS PLAYERS	330.00
EFT64274	12/07/2018	SILK ON SILK (ROSEMARY LONSDALE)	CONSIGNMENT SUPPLIER - ZIG ZAG CULTURAL CENTRE - 01/06/18 - 30/06/18	80.50
EFT64275	12/07/2018	MAVIS PASKULICH	CONSIGNMENT SUPPLIER - ZIG ZAG CULTURAL CENTRE - 01/06/18 - 30/06/18	39.90
EFT64276	12/07/2018	PUBLIC SPEAKING DYNAMICS	REGISTRATION FOR EIGHT PEOPLE TO ATTEND WINNING PRESENTATION SKILLS & SEVEN STAFF TO ATTEND THINKING & SPEAKING OFF THE CUFF SEMINAR	5692.50
EFT64277	12/07/2018	A1 TROJAN PEST CONTROL	PEST CONTROL SERVICES FOR VARIOUS LOCATIONS	595.00

Chq/EFT	Date	Name	Description	Amount
EFT64278	12/07/2018	EQUIFAX AUSTRALASIA CREDIT RATINGS PTY LTD (CORPORATE SCORECARD PTY) LTD	INDEPENDENT FINANCIAL AND PERFORMANCE ASSESSMENT FOR VARIOUS COMPANIES	5004.12
EFT64279	12/07/2018	SCORPION TRAINING SOLUTIONS	REGISTRATION FOR 1 STAFF TO ATTEND HEALTH & SAFETY REPRESENTATIVES 5 DAYS COURSE	880.00
EFT64280	12/07/2018	NEVERFAIL SPRINGWATER LTD (ADMIN OFFICE)	BOTTLED WATER SUPPLIES / MAINTENANCE	55.30
EFT64281	12/07/2018	TALIS CONSULTANTS PTY LTD ATF TALIS UNIT TRUST	PROGRESS PAYMENT - CONSULTING SERVCIES - KALAMUNDA TREATMENT DECISION MATRIX	11000.00
EFT64282	12/07/2018	OFF PEN PUBLISHING - BETH BAKER	CONSIGNMENT SUPPLIER - ZIG ZAG CULTURAL CENTRE - 01/06/18 - 30/06/18	11.70
EFT64283	12/07/2018	STAN THE TYRE MAN (STAN'S TYRE SERVICE WA)	PLANT / VEHICLE PARTS	902.00
EFT64284	12/07/2018	SAMUEL CLAY	CROSSOVER CONTRIBUTION	428.00
EFT64285	12/07/2018	GRAHAM STIMSON	CONSIGNMENT SUPPLIER - ZIG ZAG CULTURAL CENTRE - 01/06/18 - 30/06/18	21.00
EFT64286	12/07/2018	BALLIGART - HELEN LOCK	CONSIGNMENT SUPPLIER - ZIG ZAG CULTURAL CENTRE - 01/06/18 - 30/06/18	35.00
EFT64287	12/07/2018	FLEETCARE PTY LTD	STAFF CONTRIBUTIONS TO NOVATED / OPERATING LEASING	4095.59
EFT64288	12/07/2018	PETER WEBB	CONSIGNMENT SUPPLIER - ZIG ZAG CULTURAL CENTRE - 01/06/18 - 30/06/18	20.86
EFT64289	12/07/2018	CATHERINE AURUBIND	CONSIGNMENT SUPPLIER - ZIG ZAG CULTURAL CENTRE - 01/06/18 - 30/06/18	11.30
EFT64290	12/07/2018	LINDAS BOOKS / ROLEYSTONE COURIER	CONSIGNMENT SUPPLIER - ZIG ZAG CULTURAL CENTRE - 01/06/18 - 30/06/18	75.60
EFT64291	12/07/2018	BRENDAS CLAY CRAFT	CONSIGNMENT SUPPLIER - ZIG ZAG CULTURAL CENTRE - 01/06/18 - 30/06/18	10.01
EFT64292	12/07/2018	IRENE YOUNG	CONSIGNMENT SUPPLIER - ZIG ZAG CULTURAL CENTRE - 01/06/18 - 30/06/18	19.60
EFT64293	12/07/2018	NICKY WINTER - KASZAZZ IN KALAMUNDA	CONSIGNMENT SUPPLIER - ZIG ZAG CULTURAL CENTRE - 01/06/18 - 30/06/18	80.50

Chq/EFT	Date	Name	Description	Amount
EFT64294	12/07/2018	HERB & ESSENCE	CONSIGNMENT SUPPLIER - ZIG ZAG CULTURAL CENTRE - 01/06/18 - 30/06/18	4.90
EFT64295	12/07/2018	YI FAN & EVA NG	BOND REFUND	200.00
EFT64296	12/07/2018	I.E. MARKETING	FREE LANCING MARKETING CONSULTING FEES	4230.00
EFT64297	12/07/2018	RIVERSIDE CHRISTIAN FOOTBALL CLUB INC	KIDSPORT FUNDING FOR VARIOUS PLAYERS	150.00
EFT64298	12/07/2018	BAND & ENTERTAINMENT BOOKING OFFICES	PERFORMANCE AT MORNING MUSIC FOR MAY & JUNE 2018	1050.00
EFT64299	12/07/2018	TELSTRA SNP MONITORING PTY LTD	SECURITY MONITORING, EQUIPMENT AND REPAIRS TO VARIOUS LOCATIONS	4533.38
EFT64300	12/07/2018	ROSEMARY (ROSE) HANCOCK	CONSIGNMENT SUPPLIER - ZIG ZAG CULTURAL CENTRE - 01/06/18 - 30/06/18	13.72
EFT64301	12/07/2018	KEITH WATSON	FOOTPATH DEPOSIT REFUND	2500.00
EFT64302	12/07/2018	NEXTRA PAPER PLACE	SUPPLY OF VARIOUS MAGAZINES AND COMICS	44.46
EFT64303	12/07/2018	INSTANT WASTE MANAGEMENT	WASTE TRANSPORTATION SERVICES, HOOK LIFT BINS	17050.00
EFT64304	12/07/2018	BLUE FORCE PTY LTD	SUPPLY / INSTALLATION & MAINTAINENCE OF SECURITY SERVICES AT VARIOUS LOCATIONS	13443.45
EFT64305	12/07/2018	MARKET CREATIONS	MARKETING & TECHNOLOGY SERVICE FEES & MONTHLY CLOUD HOSTING SERVICES	48934.91
EFT64306	12/07/2018	ANUSHKA VAN DER VEEN	KIDS COOKING CLUB PROGRAM PART REFUND	26.50
EFT64307	12/07/2018	SANDARUWAN INDRAJITH RATHNAYAKE MUDIYANSELAGE	FOOTPATH DEPOSIT REFUND	4000.00
EFT64308	12/07/2018	HELLO PERTH	ADVERT FOR PERTH HILLS VISITOR CENTRE - HELLO PERTH FOLD-OUT MAP JULY/AUGUST/SEPTEMBER 2018	975.00
EFT64309	12/07/2018	LE GROVE LANDSCAPING	PROGRESS CLAIM # 6 - LANDSCAPING WORKS FOR THE DEVELOPMENT OF THE GRASS HOCKEY FIELDS AT HARTFIELD PARK, FORRESTFIELD	6204.41

Chq/EFT	Date	Name	Description	Amount
EFT64310	12/07/2018	CURNOW GROUP HIRE PTY LTD	PROGRESS PAYMENTS - NARDINE CLOSE WIDENING - SEPRABLE PORTION B REDESIGN	103397.28
EFT64311	12/07/2018	K N JACOBSON YOGA TEACHER	GLOW YOGA CLASSES - 9 WEEKS TERM 2	1125.00
EFT64312	12/07/2018	UNWINED T/A POSSUM CREEK LODGE	CONSIGNMENT SUPPLIER - ZIG ZAG CULTURAL CENTRE - 01/06/18 - 30/06/18	406.00
EFT64313	12/07/2018	TREASURES OF AUSTRALIA	CONSIGNMENT SUPPLIER - ZIG ZAG CULTURAL CENTRE - 01/06/18 - 30/06/18	68.46
EFT64314	12/07/2018	KERB DIRECT KERBING PTY LTD	SUPPLY OF KERBING AT VARIOUS LOCATIONS	8855.70
EFT64315	12/07/2018	ALINTA ENERGY (ELECTRICITY ACCOUNT)	POWER CHARGES	13382.19
EFT64316	12/07/2018	HELENA CULTURAL AND SPORTING ASSOCIATION INC T/A HELENA HORNETS NETBALL CLUB	KIDSPORT FUNDING FOR VARIOUS PLAYERS	150.00
EFT64317	12/07/2018	HELEN JONES	SALE OF ARTWORK - AFFINITY - CROSS CURRENTS EXHIBITION	210.00
EFT64318	12/07/2018	GLENNIS HALL	SALE OF ARTWORK - AFFINITY - CROSS CURRENTS EXHIBITION	584.50
EFT64319	12/07/2018	IRENE MCBRIDE	SALE OF ARTWORK - AFFINITY - CROSS CURRENTS EXHIBITION	227.50
EFT64320	12/07/2018	PAMELA MANIKA	SALE OF ARTWORK - AFFINITY - CROSS CURRENTS EXHIBITION	105.00
EFT64321	12/07/2018	ROLEYSTONE LANDSCAPING	FOOTPATH DEPOSIT REFUND	2500.00
EFT64322	12/07/2018	WESTERN AUSTRALIAN KANNADA SANGHA	HALL BOND REFUND	400.00
EFT64323	12/07/2018	SPICK AND SPAN COMMERCIAL PROPERTY MAINTENANCE PTY LTD	VARIOUS LOCATIONS - CLEANING SERVICES - NORTH ZONE - TO SUPPLY CLEANING SERVICES	5856.04
EFT64324	12/07/2018	BORRELLO GRAHAM LAWYERS (LSV BORRELLO LAWYERS)	LEGAL EXPENSES	4058.45
EFT64325	12/07/2018	SARAH MOODY & IAN FITZPATRICK	FOOTPATH DEPOSIT REFUND	2500.00
EFT64326	12/07/2018	BASSENDEAN JUNIOR FOOTBALL CLUB	KIDSPORT FUNDING FOR VARIOUS PLAYERS	196.00
EFT64327	12/07/2018	BENGALI ASSOCIATION OF WA	HALL BOND REFUND	400.00

Chq/EFT	Date	Name	Description	Amount
EFT64328	12/07/2018	NATURES ART FINE CRAFTS	CONSIGNMENT SUPPLIER - ZIG ZAG CULTURAL CENTRE - 01/06/18 - 30/06/18	54.60
EFT64329	12/07/2018	TERRI HILL T/A ABLAZE GLASS STUDIO	CONSIGNMENT SUPPLIER - ZIG ZAG CULTURAL CENTRE - 01/06/18 - 30/06/18	126.00
EFT64330	12/07/2018	DOWSING GROUP PTY LTD	SUPPLY OF CONCRETE FOOTPATHS, DUAL-USE PATHS, CROSSOVERS AND MISCELLANEOUS WORKS AT VARIOUS LOCATIONS	48804.80
EFT64331	12/07/2018	IZRA	4 HALF DAY SESSIONS ON RESILIENCE AND LEADERSHIP WORKSHOPS	1500.00
EFT64332	12/07/2018	RECRUITWEST PTY LTD	HIRE OF TEMPORARY STAFF FOR DEPOT / ADMIN	7142.76
EFT64333	12/07/2018	CONNOR DEVLIN MEDIA	MEDIA SERVICES VIDEO & PHOTO PRODUCTIONS APRIL - JUNE 2018	692.50
EFT64334	12/07/2018	VOICE RECOGNITION COM AU PTY LTD	PRO DRAGON PROFESSIONAL 15 - DOWNLOAD ONLY	374.00
EFT64335	12/07/2018	KHALED AND LAUREN BAGHDADI	CROSSOVER CONTRIBUTION	428.00
EFT64336	12/07/2018	PICKERING BROOK NETBALL CLUB	KIDSPORT FUNDING FOR VARIOUS PLAYERS	150.00
EFT64337	12/07/2018	DANCE MASTERS INTERNATIONAL ASSOCIATION (DMIA)	HALL BOND REFUND	400.00
EFT64338	12/07/2018	BRUCE PAROISSIEN CREATIVE SERVICES	2ND INSTALLMENT - PEARL - THE JANIS JOPLIN SHOW - PERFORMANCE HELD AT KALAMUNDA PERFORMING ARTS CENTRE	6050.00
EFT64339	12/07/2018	ALASTAIR TAYLOR	CONSIGNMENT SUPPLIER - ZIG ZAG CULTURAL CENTRE - 01/06/18 - 30/06/18	12.18
EFT64340	12/07/2018	SYLVANA DOUGLAS	CONSIGNMENT SUPPLIER - ZIG ZAG CULTURAL CENTRE - 01/06/18 - 30/06/18	5.60
EFT64341	12/07/2018	CLASSICAL GUITAR SOCIETY OF WA	HALL BOND REFUND	400.00
EFT64342	12/07/2018	MINDA MIA CONTRACTING	FOOTPATH DEPOSIT REFUND	2500.00
EFT64343	12/07/2018	NYUNGAR.COM (NEVILLE COLLARD)	WELCOME TO COUNTRY FOR THE 2018 NAIDOC WEEK EXHIBITION AT ZIG ZAG GALLERY	500.00

Chq/EFT Da	ate	Name	Description	Amount
EFT64344 12,	2/07/2018	TOPLINE TYRES PTY LTD	REMOVAL AND RECYCLING OF TYRES FROM WALLISTON TRANSFER STATION	864.30
EFT64345 12,	2/07/2018	BELMONT JUNIOR SOCCER CLUB INC	KIDSPORT FUNDING FOR VARIOUS PLAYERS	450.00
EFT64346 12,	2/07/2018	HUMAN SYNERGISTICS PTY LTD	SUPPLY OF 3 X LSI COMPLETE DEBRIEF KITS FOR PEOPLE SERVICES	1665.70
EFT64347 12,		GYMMASTER SOFTWARE - TRESHNA ENTERPRISES LTD	HIGH WYCOMBE STUDIO PACKAGE FOR THE 24/7 GYM MONTHLY CHARGE	80.00
EFT64348 12,	2/07/2018	PEOPLE SOLUTIONS AUSTRALASIA PTY LTD	ON-SITE SUPPORT SERVICES 14 JUNE 2018	165.00
EFT64349 12,	2/07/2018	DENNIS DORMITORIO	CROSSOVER CONTRIBUTION	428.00
EFT64350 12,	2/07/2018	CLINTON PRICE	CONSIGNMENT SUPPLIER - ZIG ZAG CULTURAL CENTRE - 01/06/18 - 30/06/18	10.50
EFT64351 12,	2/07/2018	FOCUS AUDIOVISUAL PTY LTD	REPAIRS TO AUDIO AND VISUAL SYSTEM IN CHAMBERS	258.50
EFT64352 12,	2/07/2018	ASSETVAL PTY LTD	ALUATION SERVICES - INFRASTRUCTURE ASSETS FOR FINANCIAL REPORTING PURPOSES - 30/06/18	7920.00
EFT64353 12,	2/07/2018	INTELLIGENT EDGE PTY LTD	SUPPORT OF PROJECT MANAGEMENT WORKING GROUP - 8 SESSIONS 12/6/2018 - UNTIL 31/12/2018	17600.00
EFT64354 12,	2/07/2018	THERESE MUIRHEAD	SAFETY CONVERSATIONS - INCLUDING MANUALS, FACILITATOR NOTES, ACITIVIES AND LEARNING PROJECTS X 12 HRS TRAINING MEET WITH CHANGE LEADERS	4000.00
EFT64355 12,	2/07/2018	CROWE HORWATH (AUST) PTY LTD	PROFESSIONAL SERVICES - INTERNAL AUDIT FEES	29040.00
EFT64356 12,	2/07/2018	SANDY DAYZ ARTIST - MELISSA SKINNER	CONSIGNMENT SUPPLIER - ZIG ZAG CULTURAL CENTRE - 01/06/18 - 30/06/18	28.00
EFT64357 12,	2/07/2018	A_SPACE AUSTRALIA PTY LTD	SUPPLY AND DELIVERY OF OUTDOOR FITNESS EQUIPMENT AT LENIHAN CORNER WATTLE GROVE	11263.45
EFT64358 12,	2/07/2018	THE PRINTING FACTORY	PRINTING & SUPPLY OF BROCHURES FOR VARIOUS LOCATIONS	5775.55

Chq/EFT Da	ate	Name	Description	Amount
EFT64359 12,	2/07/2018	NATASHA CREESE	REIMBURSEMENT OF VETINARY FEES RELATED TO A FOX TRAPPING INCIDENT	839.85
EFT64360 12,	2/07/2018	STEWART HERBERTSON	PERFORMANCE AT MORNING MUSIC JULY 2018	300.00
EFT64361 12,	2/07/2018	STEVE SMITH	TWO SESSIONS FOR REPORT WRITING TRAINING HELD INHOUSE	1700.00
EFT64362 12,	2/07/2018	FOREST CRESCENT NETBALL CLUB	KIDSPORT FUNDING FOR VARIOUS PLAYERS	150.00
EFT64363 12,	2/07/2018	ASPIRE PERFORMANCE TRAINING	WORKPLACE TRAINING FOR TRAINERS - GROUP FACILITATION AND TRAINING MANUALS FOR 4 HALF DAYS - DEVELOPING SKILLS FOR EFFECTIVE PRESENTATIONS CUSTOMISATION	14795.00
EFT64364 12,	•	MEDIFORCE / AUDIT FIRE & EMERGENCY AUSTRALIA	EVACUSTIONS, DEBRIEFS AND TRAINING GUIDANCE, PLUS WARDEN TRAINING AND EXTINGUISHER TRAINING	2860.00
EFT64365 12,	2/07/2018	MORRIS FAMILY TRUST T/S DIGITAL LIFE MENTORS	UAV CONSULTING, DEMONSTRATION & STRATERGY DOCUMENTATION PROJECT	2970.00
EFT64366 12,	2/07/2018	DK FILMMAKER/ACID FLICKS	HALL & KEY BOND REFUND	350.00
EFT64367 26,	5/07/2018	KALAMUNDA ACCIDENT REPAIR CENTRE	INSURANCE EXCESS FOR REPAIRS TO VEHICLE - 1GHH092	500.00
EFT64368 26,	5/07/2018	THE WORKWEAR GROUP PTY LTD	SUPPLY OF UNIFORM FOR VARIOUS STAFF MEMBERS	10999.35
EFT64369 26,	•	WEX AUSTRALIA PTY LTD - WRIGHT EXPRESS FUEL CARDS AUSTRALIA LTD	FUEL - PERIOD ENDING - 23/07/18	1973.37
EFT64370 26,		NIGHTINGALES PHARMACY & NEWSAGENCY KALAMUNDA	FIRST AID SUPPLIES FOR VARIOUS LOCATIONS	1700.00
EFT64371 26,	5/07/2018	VISION IDZ	OFFICE EQUIPMENT / SUPPLIES	176.00
EFT64372 26,	5/07/2018	RICOH AUSTRALIA PTY LTD	PHOTOCOPYING CHARGES FOR ALL CITY LOCATIONS	4569.33
EFT64373 26,	5/07/2018	DVA FABRICATIONS	VARIOUS SUPPLIES FOR LESMURDIE LIBRARY	631.40

Chq/EFT	Date	Name	Description	Amount
EFT64374	26/07/2018	PLANT FORCE INVESTMENTS PTY LTD T/AS PLANTRITE	PLANT SUPPLY FOR STAGE 2 OF WOODLUPINE LIVING STREAM ENHANCEMENT WORKS & PLANTS FOR THE RESIDENTS PROGRAM 2018	40755.59
EFT64375	26/07/2018	EXTERIA (LANDMARK ENGINEERING AND DESIGN PTY LTD)	SUPPLY 2 X GENERAL WASTE SURROUNDS FOR PUBLIC RECYCLING STATIONS + TRANSPORT & BINS	5819.00
EFT64376	26/07/2018	IMAGE EMBROIDERY	SUPPLY OF UNIFORM FOR VARIOUS STAFF MEMBERS	1173.04
EFT64377	26/07/2018	CA TECHNOLOGY PTY LTD (CAMMS)	RISK MANAGEMENT & INCIDENT REPORTING, AND MIGRATION OF INTERPLAN, PES, WORKFORCE PLANNING TO CAMMS CLOUD	8580.00
EFT64378	26/07/2018	CABCHARGE AUSTRALIA LIMITED	CABCHARGE FEES	257.89
EFT64379	26/07/2018	COLLECTOR OF PUBLIC MONIES (CENTRELINK)	CENTREPAY TRANSACTION FEES	69.96
EFT64380	26/07/2018	OCLC (UK) LTD	SUBSCRIPTION FEES FOR CONTENT DM PACKAGE TO SUPPORT PICTURE KALAMUNDA - 01/07/18 - 30/06/19	3252.70
EFT64381	26/07/2018	SAGE CONSULTING ENGINEERS	PROGRESS PAYMENT - PROFESSIONAL SERVICES - KALAMUNDA SPORTS LIGHTING INVESTIGATIONS	21527.00
EFT64382	26/07/2018	NEVERFAIL SPRINGWATERLTD (FORRESTFIELD LIB)	BOTTLED WATER SUPPLIES / MAINTENANCE FOR FORRESTFIELD LIBRARY	100.14
EFT64383	26/07/2018	VE GRAPHICS PTY LTD	SUPPLY OF BANNERS FOR VARIOUS EVENTS	1372.80
EFT64384	26/07/2018	DEPARTMENT OF PLANNING, LANDS & HERITAGE	RAILWAY RD TOWER - HEAD - LEASE RENTAL PAYMENT - SHARED WITH TELSTRA, VODAFONE & OPTUS	4675.00
EFT64385	26/07/2018	DOT ULIJN (DOT BLASZCZAK)	SALE OF ARTWORK - NAIDOC 2018 EXHIBITION	200.20
EFT64386	26/07/2018	ASSETIC AUSTRALIA PTY LTD	ASSETIC ANNUAL FEE 91 JULY 2018 - 30 JUNE 2019) ASSETIC PREMIUM INC PRODUCT UPGRADES	31148.70
EFT64387	26/07/2018	VIP CARPET AND UPHOLSTERY CLEANING SERVICE	CARPET CLEANING AT RAY OWEN CENTRE	707.00
EFT64388	26/07/2018	CLEVERPATCH PTY LTD	ARTS AND CRAFTS SUPPLIES FOR FORRESTFIELD LIBRARY	266.91

Chq/EFT	Date	Name	Description	Amount
EFT64389	26/07/2018	TOTALLY WORKWEAR	SUPPLY OF PROTECTIVE CLOTHING	8810.48
EFT64390	26/07/2018	DIABETES ASSOCIATION OF WA INC.	KEY BOND REFUND	50.00
EFT64391	26/07/2018	WHITE ROOM FRAMING STUDIOS	FRAMING SERVICES	230.00
EFT64392	26/07/2018	FOCUS CONSULTING WA PTY LTD	ELECTRICAL CONSULTING SERVICES AT HARTFIELD PARK HOCKEY FIELD - SPORTS & CAR PARK LIGHTING DESIGN	2178.00
EFT64393	26/07/2018	ALLAN MORTON	COUNCILLOR ALLOWANCE - 01/07/18 - 31/07/18	2212.51
EFT64394	26/07/2018	LESLEY BOYD	COUNCILLOR ALLOWANCE - 01/07/18 - 31/07/18	2212.51
EFT64395	26/07/2018	PENNY MADDISON	SALE OF ARTWORK - NAIDOC 2018 EXHIBITION	350.00
EFT64396	26/07/2018	KALAMUNDA CLUB INC	REIMBURSEMENT FOR EMERGENCY PLUMBING REPAIR WORK ACCOUNT PAID BY KALAMUNDA CLUB TO TREVOR PRICE PLUMBING	275.00
EFT64397	26/07/2018	SPINE & LIMB FOUNDATION INC	LIBRARY METROPOLITAN COURIER SERVICE FEES FOR 2018 / 2019	6101.70
EFT64398	26/07/2018	ANNA MARIA KUDRAY	PART DOG STERILIZATION FEE REFUND	75.00
EFT64399	26/07/2018	GREGORY TRINNE	PART DOG STERILIZATION FEE REFUND	25.83
EFT64400	26/07/2018	WENDY ANN CRAFT	SALE OF ARTWORK - NAIDOC 2018 EXHIBITION	87.50
EFT64401	26/07/2018	AUSTRALIAN SERVICES UNION	PAYROLL DEDUCTIONS	77.70
EFT64402	26/07/2018	CITY OF KALAMUNDA STAFF SOCIAL CLUB	PAYROLL DEDUCTIONS	207.00
EFT64403	26/07/2018	CHILD SUPPORT AGENCY	PAYROLL DEDUCTIONS	1217.30
EFT64404	26/07/2018	BUNNINGS BUILDING SUPPLIES	HARDWARE SUPPLIES FOR VARIOUS LOCATIONS	1573.73
EFT64405	26/07/2018	COATES HIRE OPERATIONS PTY LTD	PLANT / EQUIPMENT HIRE	345.27
EFT64406	26/07/2018	COVS PARTS PTY LTD	PLANT / VEHICLE PARTS	990.67
EFT64407	26/07/2018	CROMMELINS MACHINERY	PLANT / VEHICLE PARTS	2120.01
EFT64408	26/07/2018	KALAMUNDA TOYOTA	PLANT / VEHICLE PARTS	1496.00
EFT64409	26/07/2018	WA LOCAL GOVERNMENT ASSOCIATION	ASSOCIATION MEMBERSHIP, TAX & PROCUREMENT SERVICES RENEWAL FROM 01/07/18 - 30/06/19 REGISTRATION FOR 2 STAFF TO ATTEND VARIOUS TRAINING COURSES	42395.34

Chq/EFT	Date	Name	Description	Amount
EFT64410	26/07/2018	MCLEODS BARRISTERS & SOLICITORS	LEGAL EXPENSES	2491.41
EFT64411	26/07/2018	WA LIBRARY SUPPLIES PTY LTD	LIBRARY / OFFICE SUPPLIES	240.20
EFT64412	26/07/2018	WALKERS HARDWARE (MITRE 10)	HARDWARE SUPPLIES	1056.95
EFT64413	26/07/2018	ECHO NEWSPAPER	ADVERTISING FOR VARIOUS JOBS / EVENTS	1974.50
EFT64414	26/07/2018	MCKAY EARTHMOVING PTY LTD	PLANT EQUIPMENT AND OPERATOR HIRE FOR VARIOUS LOCATIONS	26675.00
EFT64415	26/07/2018	EASTERN METROPOLITAN REGIONAL COUNCIL	DOMESTIC / WASTE CHARGES - RED HILL TIP & MATTRESS DISPOSAL FEES CHANGES TO & REPRINT OF WASTE & RECYCLING GUIDE 18/19 EASTERN REGION CATCHMENT PROGRAM 17/18 REGIONAL SERVICES PROJECT FUNDING CONTRIBUTION 17/18	408070.11
EFT64416	26/07/2018	BORAL CONSTRUCTION MATERIALS GROUP	ROAD MATERIALS FOR VARIOUS LOCATIONS	2072.13
EFT64417	26/07/2018	DOMUS NURSERY	GARDEN SUPPLIES FOR VARIOUS LOCATIONS	1634.33
EFT64418	26/07/2018	THE WATERSHED WATER SYSTEMS	RETICULATION PARTS FOR VARIOUS RESERVES	1000.16
EFT64419	26/07/2018	RAECO	STATIONERY / OFFICE SUPPLIES	707.96
EFT64420	26/07/2018	MCINTOSH & SON	PLANT / VEHICLE PARTS	140.65
EFT64421	26/07/2018	SUNNY INDUSTRIAL BRUSHWARE	PLANT / VEHICLE PARTS	621.50
EFT64422	26/07/2018	STIHL SHOP MIDLAND	PARTS & EQUIPMENT FOR STATE & EMERGENCY SERVICES	1087.20
EFT64423	26/07/2018	ALSCO LINEN SERVICE	LINEN HIRE / LAUNDRY SERVICES / CLEANING SUPPLIES	1183.34
EFT64424	26/07/2018	BRADOCK PODIATRY SERVICES PTY LTD	PODIATRY SERVICES AT JACK HEALEY CENTRE	1431.72
EFT64425	26/07/2018	CLEAN CLOTH COTTON TRADERS	PROTECTIVE SUPPLIES	202.79
EFT64426	26/07/2018	KALA BOB KATS PTY LTD	PLANT EQUIPMENT AND OPERATOR HIRE FOR VARIOUS LOCATIONS	3782.68
EFT64427	26/07/2018	SYNERGY	POWER CHARGES	10249.65
EFT64428	26/07/2018	ALINTA ENERGY	GAS CHARGES	12.00

Chq/EFT	Date	Name	Description	Amount
EFT64429	26/07/2018	ACTIMED AUSTRALIA PTY LTD	MEDICAL SUPPLIES FOR PODIARTIST	1749.40
EFT64430	26/07/2018	GRONBEK SECURITY	SECURITY KEY SERVICES TO VARIOUS LOCATIONS	140.66
EFT64431	26/07/2018	GRIMES CONTRACTING PTY LTD	CONTRACTOR BUILDING MAINTENANCE FOR VARIOUS BUILDINGS	4046.72
EFT64432	26/07/2018	KENYON & COMPANY PTY LTD	PLANT / VEHICLE PARTS	924.00
EFT64433	26/07/2018	WESTBOOKS	LIBRARY SUPPLIES	578.17
EFT64434	26/07/2018	KENNEDYS TREE SERVICES	TREE REMOVAL / PRUNING FOR VARIOUS LOCATIONS	6290.35
EFT64435	26/07/2018	WINC AUSTRALIA PTY LTD	STATIONERY / OFFICE SUPPLIES	1873.45
EFT64436	26/07/2018	KALAMUNDA STATE EMERGENCY SERVICE (SES)	REIMBURSEMENT - GOODS AND SERVICES	390.27
EFT64437	26/07/2018	MILPRO WA (INCORPORATING HILL TOP TROPHIES)	SUPPLY OF NAME BADGES	874.50
EFT64438	26/07/2018	FULTON HOGAN INDUSTRIES PTY LTD	ROAD MATERIALS FOR VARIOUS LOCATIONS	617.36
EFT64439	26/07/2018	JOHN GIARDINA	COUNCILLOR ALLOWANCE - 01/07/18 - 31/07/18	8093.17
EFT64440	26/07/2018	GEOFF STALLARD	COUNCILLOR ALLOWANCE - 01/07/18 - 31/07/18	2212.51
EFT64441	26/07/2018	IT VISION AUSTRALIA PTY LTD	CONSULTING SERVICES FOR SMART CITIES GRANT APPLICATION BACKUP OF LIVE ACCOUNT CONFUENCE USER LICENCES FOR JUNE 2018 DATABASE MIGRATION ALTUS TENDER MANAGEMENT SYSTEM LICENCE FEE MARCH - JUNE 2018	6866.96
EFT64442	26/07/2018	KALAMUNDA & DISTRICTS JUNIOR FOOTBALL CLUB INC	KIDSPORT FUNDING FOR VARIOUS PLAYERS	319.00
EFT64443	26/07/2018	KALAMUNDA YOUTH SWING BAND	REFUND CREDIT ON DEBTORS ACCOUNT - PAID A KPAC INVOICE TO THEIR DEBTOR ACCOUNT IN ERROR	210.13
EFT64444	26/07/2018	LO-GO APPOINTMENTS	HIRE OF TEMPORARY STAFF FOR DEPOT / ADMIN	3527.92
EFT64445	26/07/2018	STAFF AUSTRALIA	HIRE OF TEMPORARY STAFF FOR DEPOT / ADMIN	8373.86
EFT64446	26/07/2018	BRIDGESTONE AUSTRALIA LTD	PLANT / VEHICLE PARTS	1171.00

Chq/EFT	Date	Name	Description	Amount
EFT64447	26/07/2018	GREEN SKILLS (ECOJOBS)	LABOUR ASSISTANCE FOR TREE PLANTING	1848.00
EFT64448	26/07/2018	BENARA NURSERIES	STAGE 2 WOODLUPINE LIVING STREAM	34337.24
			ENHANCEMENT WORKS & GARDEN / VERGE	
			SUPPLIES	
EFT64449	26/07/2018		DEVELOPMENT APPLICATION FEE REFUND	272.63
EFT64450	26/07/2018	J BLACKWOOD & SON LIMITED	PROTECTIVE WEAR / SUPPLIES	7024.67
EFT64451	26/07/2018	EASTERN HILLS SAWS AND MOWERS	PLANT / VEHICLE PARTS	2484.20
EFT64452	26/07/2018	THE IT VISION USER GROUP	ANNUAL MEMBERSHIP FEES - 01/07/18 - 30/06/19	748.00
EFT64453	26/07/2018	SEBASTIAN BUTCHERS	CATERING SUPPLIES	281.25
EFT64454	26/07/2018	CRABBS KALAMUNDA (IGA)	GROCERY SUPPLIES FOR VARIOUS FUNCTIONS	2323.15
EFT64455	26/07/2018	1ST MAIDA VALE SCOUT GROUP	KIDSPORT FUNDING FOR VARIOUS PLAYERS	150.00
EFT64456	26/07/2018	VENTURA HOMES PTY LTD	FOOTPATH DEPOSIT REFUND	2500.00
EFT64457	26/07/2018	OCE CORPORATE PTY LTD - OFFICE CLEANING	CLEANING SERVICES / CONSUMABLES FOR VARIOUS	1313.44
		EXPERTS PTY LTD	LOCATIONS	
EFT64458	26/07/2018	BIBBULMUN TRACK FOUNDATION	MEMBERSHIP RENEWAL FEES 1 JULY 2018 TO 30 JUNE 2019	125.00
EFT64459	26/07/2018	CAT WELFARE SOCIETY INC	CAT HAVEN REHOMING OF UNCLAIMED CATS FROM THE CITYS POUND	132.00
EFT64460	26/07/2018	ASHMY PTY LTD	FOOTPATH DEPOSIT REFUND	2500.00
EFT64461	26/07/2018	ELLENBY TREE FARM	GARDEN / RESERVE SUPPLIES	6880.50
EFT64462	26/07/2018	MARTIN'S TRAILER PARTS	PLANT / VEHICLE PARTS	91.45
EFT64463	26/07/2018	LANDMARK OPERATIONS LTD	CHEMICALS & SUPPLIES	1561.56
EFT64464	26/07/2018	COMMISSIONER OF POLICE	VOLUNTEER POLICE CHECKS	45.30
EFT64465	26/07/2018	KALAMUNDA PLUMBING & ELECTRICAL	PLUMBING REPAIRS / MAINTENANC FOR VARIOUS LOCATIONS	366.85
EFT64466	26/07/2018	SWAN EVENT HIRE	EQUIPMENT HIRE FOR EMERGENCY SERVICES DINNER	1447.66
EFT64467	26/07/2018	TOTAL EDEN PTY LTD	IRRIGATION CONVERSION - SYNTHETIC BOWLING GREEN- FORRESTFIELD BOWLS CLUB	42557.30

Chq/EFT	Date	Name	Description	Amount
EFT64468	26/07/2018	HAWLEY'S BOBCAT SERVICE	PLANT EQUIPMENT AND OPERATOR HIRE FOR VARIOUS LOCATIONS	5118.85
EFT64469	26/07/2018	WILD SEASONS FLOWERS PTY LTD	FLOWER ARRANGEMENTS	150.00
EFT64470	26/07/2018	CAI FENCES	SUPPLY & INSTALL BOTTOM RAIL TO EXISTING FENCING AT RAY OWEN NETBALL CENTRE	6787.00
EFT64471	26/07/2018	TOTAL PACKAGING (WA) PTY LTD	SUPPLY OF DOG LITTER BAGS	858.00
EFT64472	26/07/2018	AABEL LINE MARKING	LINE MARKING FOR VARIOUS LOCATIONS	1753.40
EFT64473	26/07/2018	CHILDRENS BOOK COUNCIL OF AUSTRALIA - WA BRANCH	VARIOUS SUPPLIES FOR ALL LIBRARIES	372.00
EFT64474	26/07/2018	WA HINO SALES & SERVICE	PLANT / VEHICLE PARTS	106.62
EFT64475	26/07/2018	ALLSTYLE PATIOS - JOEL TONKIN	DEVELOPMENT & BUILDING APPLICATION FEE REFUND	209.33
EFT64476	26/07/2018	DEPARTMENT OF FIRE AND EMERGENCY SERVICES (DFES)	50% COST SHARING FOR THE COMMUNITY FIRE MANAGER FOR THE PERIOD 30/03/18 - 28/06/18	20898.36
EFT64477	26/07/2018	ELIZABETH G HUMPHREYS	SALE OF ARTWORK - NAIDOC 2018 EXHIBITION	196.00
EFT64478	26/07/2018	J CORP PTY LTD	FOOTPATH DEPOSIT REFUNDS	15000.00
EFT64479	26/07/2018	ACCESS ICON PTY LTD T/A CASCADA	DRAINAGE SUPPLIES FOR VARIOUS LOCATIONS	5377.35
EFT64480	26/07/2018	SUITCASE CIRCUS	HOLIDAY PROGRAM ENTERTAINMENY FOR HARTFIELD PARK RECREATION CENTRE	380.00
EFT64481	26/07/2018	HILL TOP GROUP PTY	CONTRACTOR BUILDING MAINTENANCE FOR VARIOUS BUILDINGS	143.00
EFT64482	26/07/2018	KWICKS	SERVICE CALL TO RECTIFY LEAKING HIGH PRESSURE CLEANER	120.94
EFT64483	26/07/2018	ANALYTICAL REFERENCE LABORATORY	LABORATORY TESTING AND ANALYSIS - ASBESTOS IN BULK SAMPLE	60.50
EFT64484	26/07/2018	HAINAULT VINEYARD AND CAFE	WINE SUPPLIES FOR KALAMUNDA PERFORMING ARTS CENTRE	1276.00
EFT64485	26/07/2018	ROAD AND TRAFFIC SERVICES	LINE MARKING AT VARIOUS LOCATIONS	539.00
EFT64486	26/07/2018	QUICK CORPORATE AUST PTY LTD	STATIONERY & OFFICE SUPPLIES	3735.47

Chq/EFT	Date	Name	Description	Amount
EFT64487	26/07/2018	RANGE FORD	SUPPLY OF 1 NEW VEHICLE FOR OPERATIONS CENTRE	30177.65
EFT64488	26/07/2018	RICHARD BLAKE LARSEN	CROSSOVER CONTRIBUTION	428.00
EFT64489	26/07/2018	COMMUNITY NEWSPAPER GROUP LTD	ADVERTISING FOR VARIOUS JOBS AND EVENTS	6815.35
EFT64490	26/07/2018	WREN OIL	WASTE OIL RECYCLING - DISPOSAL FEES	16.50
EFT64491	26/07/2018	DEPARTMENT OF TRANSPORT	VEHICLE SEARCH FEES	20.10
EFT64492	26/07/2018	BT EQUIPMENT P/L T/A TUTT BRYANT EQUIPMENT	PLANT / VEHICLE PARTS	134.78
EFT64493	26/07/2018	BROOKE O'DONNELL	COUNCILLOR ALLOWANCE - 01/07/18 - 31/07/18	2212.51
EFT64494	26/07/2018	ILLION (AUSTRALIA) PTY LTD	DEBT COLLECTION FEES FOR DEBTORS	11.00
EFT64495	26/07/2018	LOCK, STOCK & FARRELL LOCKSMITH PTY LTD	PADLOCKS / KEYS SUPPLIES	1027.20
EFT64496	26/07/2018	PARKERS YELLOWMETAL PTY LTD T/A METAL WORKS PERTH	BOLLARD REPAIRS / MAINTENANCE	72.60
EFT64497	26/07/2018	MICHAEL ANDREW FERNIE	COUNCILLOR ALLOWANCE - 01/07/18 - 31/07/18	2212.51
EFT64498	26/07/2018	1ST GOOSEBERRY HILL SCOUT GROUP	KIDSPORT FUNDING FOR VARIOUS PLAYERS	121.00
EFT64499	26/07/2018	PERTH AUDIOVISUAL (PAV)	HIRE & OPERATION OF VIDEO EQUIPMENT	1406.25
EFT64500	26/07/2018	CORDELL INFORMATION PTY LTD	SUBSCRIPTIONS FOR COMMERCIAL & HOUSING BUILDING COSTS GUIDE 01/07/18 - 30/06/19	3696.00
EFT64501	26/07/2018	G FORCE PRINTING	SUPPLY OF PRINTED STATIONERY STOCK	1120.24
EFT64502	26/07/2018	PERTH AIRPORT PTY LTD	HALL & KEY BOND REFUND	455.00
EFT64503	26/07/2018	MIRACLE RECREATION EQUIPMENT	PLAYGROUND VANDALISM REPAIRS FOR FLEMING RESERVE	9537.00
EFT64504	26/07/2018	HOSECO	PLANT / VEHICLE PARTS	788.27
EFT64505	26/07/2018	SWAN TOWING SERVICE PTY LTD	TOWING SERVICES	539.00
EFT64506	26/07/2018	HYDROQUIP PUMPS	SUPPLY OF PUMPS & IRRIGATION PARTS / REPAIRS AT VARIOUS LOCATIONS	6321.70
EFT64507	26/07/2018	ABAXA (WH LOCATION SERVICES)	SUPPLY UNDERGROUND SERVICE LOCATIONS AT VARIOUS LOCATIONS	2038.30
EFT64508	26/07/2018	ACROMAT	GYM EQUIPMENT SUPPLIES	900.90
EFT64509	26/07/2018	DIRECT TRADES SUPPLY PTY LTD	HARDWARE SUPPLIES	880.13

Chq/EFT	Date	Name	Description	Amount
EFT64510	26/07/2018	SPECIALISED SECURITY SHREDDING	SECURE DOCUMENT DISPOSAL BIN REMOVAL AND REPLACEMENT	88.00
EFT64511	26/07/2018	DISCUS DIGITAL PRINT	REMOVAL OF DAMAGED BANNER AT FORRESTFIELD	544.50
EFT64512	26/07/2018	MARGARET THOMAS	COUNCILLOR ALLOWANCE - 01/07/18 - 31/07/18	2212.51
EFT64513	26/07/2018	SARA LOHMEYER	COUNCILLOR ALLOWANCE - 01/07/18 - 31/07/18	2212.51
EFT64514	26/07/2018	DEPARTMENT OF BIODIVERSITY, CONSERVATION AND ATTRACTIONS	MERCHANDISE SUPPLIES FOR RESALE AT THE ZIG ZAG CULTURAL CENTRE	1207.35
EFT64515	26/07/2018	CABLE LOCATES & CONSULTING	LOCATION SERVICES FOR VARIOUS AREAS	24955.48
EFT64516	26/07/2018	MAYDAY EARTHMOVING	PLANT AND EQUIPMENT HIRE	5720.00
EFT64517	26/07/2018	INSIGHT CCS PTY LTD	AFTER HOURS ANSWERING SERVICES - MAY 2018	50.05
EFT64518	26/07/2018	PLANNING INSTITUTE AUSTRALIA	PLACEMENT OF AN AD ON PLANNING INSTITUTE WEBSITE - PACKAGE 1 FOR PRINCIPAL STATUTORY PLANNER.	330.00
EFT64519	26/07/2018	BLUEPRINT HOMES (WA) PTY LTD	FOOTPATH DEPOSIT REFUNDS	9000.00
EFT64520	26/07/2018	MONUMENTAL SERVICES T/A A BALANCED VIEW LEISURE CONSULTANCY SERVICES	PROGRESS PAYMENTS 3 & 4 - MAIDA VALE RESERVE MASTER PLAN	24950.75
EFT64521	26/07/2018	WOOLWORTHS GROUP LIMITED	GROCERY SUPPLIES FOR VARIOUS FUNCTIONS	3279.49
EFT64522	26/07/2018	HILLIANS NETBALL CLUB	KIDSPORT FUNDING FOR VARIOUS PLAYERS	150.00
EFT64523	26/07/2018	GLENDA DAWN CHARLTON (PODIATRY)	PODIATRY SERVICES AT JACK HEALEY CENTRE	733.61
EFT64524	26/07/2018	ECHELON AUSTRALIA PTY LTD	RISK MANAGEMENT SERVICES, ERGONOMIC ASSESSMENTS FEB & MAR 2018	2574.00
EFT64525	26/07/2018	ST IVES VILLAGES PTY LTD	PENSION BIN DISCOUNT FOR RESIDENCE AT ST IVES VILLAGE 2017 / 2018	730.26
EFT64526	26/07/2018	STRUCTERRE CONSULTING GROUP	VISUAL INSPECTION TO DETERMINE STRUCTURAL ADEQUACY OF KALAMUNDA ROLLERAMA ROOF STRUCTURE WITH REGARD TO ITS ABILITY TO WITHSTAND PROPOSED LOADS FROM SOLAR PANELS TO HEAT KALAMUNDA WATER PARK	797.50
EFT64527	26/07/2018	BOYA EQUIPMENT PTY LTD	PLANT / VEHICLE PARTS	51.70

Chq/EFT	Date	Name	Description	Amount
EFT64528	26/07/2018	INSTITUTE OF PUBLIC WORKS ENGINEERING AUST. (NAT)	PRACTICE NOTE 3: BUILDINGS SUPPLIES	297.00
EFT64529	26/07/2018	360 ENVIRONMENTAL PTY LTD	LEDGER ROAD RESERVE ASBESTOS EMU PICK & REPORTING KALAMUNDA HISTORY VILLAGE LOCOMOTIVE DAWSON AVE & BRAND RD ANALYSIS	6933.70
EFT64530	26/07/2018	ECOSCAPE	UNDERTAKE THE CONSULTANCY OF THE DEVELOPMENT AND DESIGN OF THE LOCAL ENVIRONMENT STRATEGY	18999.75
EFT64531	26/07/2018	WOOD & GRIEVE ENGINEERS LTD	MUNDARING WEIR RD UPGRADE DESIGN, SURVEY AND DOCUMENTATION	1650.00
EFT64532	26/07/2018	SHIRLEY SPENCER	SALE OF ARTWORK - NAIDOC 2018 EXHIBITION	315.00
EFT64533	26/07/2018	FLEXIGLASS CHALLENGE PTY LTD	PLANT / VEHICLE PARTS	2365.00
EFT64534	26/07/2018	AJ BAKER & SONS PTY LTD	ICE MACHINE SERVICE / MAINTENANCE	932.01
EFT64535	26/07/2018	ECL GROUP (FUELQUIP AUSTRALIA)	BOWSER AND TRANSPONDER REPAIRS AT DEPOT	228.25
EFT64536	26/07/2018	HOLCIM AUSTRALIA PTY LTD	ROAD MATERIALS FOR VARIOUS LOCATIONS	715.44
EFT64537	26/07/2018	DAVID K ALMOND	COUNCILLOR ALLOWANCE - 01/07/18 - 31/07/18	2212.51
EFT64538	26/07/2018	DRAINFLOW SERVICES PTY LTD	CLEANING / MAINTAINING STORM WATER DRAINS	5547.85
EFT64539	26/07/2018	LOCHNESS LANDSCAPE SERVICES	MOWING OF VARIOUS RESERVES	16738.38
EFT64540	26/07/2018	WEST COAST SHADE PTY LTD ATF THE WEST COAST SHADE TRUST	SUPPLY AND INSTALL SHADE SAIL AT LEDGER ROAD RESERVE	17721.00
EFT64541	26/07/2018	DYLAN O'CONNOR	COUNCILLOR ALLOWANCE - 01/07/18 - 31/07/18	3519.34
EFT64542	26/07/2018	BOWDEN TREE CONSULTANCY	ARBORICULTURAL CONSULTANCY / ASSESSMENT	1430.00
EFT64543	26/07/2018	LIBERTY OIL AUSTRALIA PTY LTD	SUPPLY OF FUEL	35150.11
EFT64544	26/07/2018	CONTRAFLOW	TRAFFIC MANAGEMENT FOR VARIOUS LOCATIONS	65835.71
EFT64545	26/07/2018	SAFETY BARRIERS WA PTY LTD	SUPPLY & REPAIR OF SAFETY BARRIERS AT VARIOUS LOCATIONS	7706.60
EFT64546	26/07/2018	GUNDRY'S CARPET CHOICE	SUPPLY AND LAY CARPET AT KALAMUNDA TENNIS CLUB	7700.00

Chq/EFT	Date	Name	Description	Amount
EFT64547	26/07/2018	STATE WIDE TURF SERVICES	TURF SUPPLIES / MAINTENANCE FOR VARIOUS LOCATIONS	6608.58
EFT64548	26/07/2018	GISSA	ANNUAL SUBSCRIPTION FEE TO A-SPEC INCLUDING SUPPORT AND MAINTENANCE FOR D-SPEC, B-SPEC, O-SPEC & R-SPEC FOR 2018 / 2019	3446.30
EFT64549	26/07/2018	NEROLIES ART - NEROLIE BLURTON	SALE OF ARTWORK - NAIDOC 2018 EXHBITION	175.00
EFT64550	26/07/2018	STEPHEN SUN	LIVING LONGER LIVING STRONGER APPRAISAL FEE - TO BE REFUNDED	40.00
EFT64551	26/07/2018	BEAVER TREE SERVICES	TREE REMOVAL / PRUNING FOR VARIOUS LOCATIONS	66125.40
EFT64552	26/07/2018	DELL AUSTRALIA	COMPUTER PARTS / ACCESSORY SUPPLIES	3234.00
EFT64553	26/07/2018	CENTURION TEMPORARY FENCING	TEMPORARY FENCING HIRE	1148.13
EFT64554	26/07/2018	ACCESS OFFICE INDUSTRIES	LIBRARY SUPPLIES	1730.41
EFT64555	26/07/2018	A & B CANVAS AUSTRALIA	SUPPLY AND INSTALL BARREL VAULT STRUCTURE FOR HAYNES STREET KALAMUNDA	9837.30
EFT64556	26/07/2018	EAE HOLDINGS P/L T/A STANLEE WA	CATERING / KITCHEN SUPPLIES	383.95
EFT64557	26/07/2018	KALAMUNDA BULLDOGS RUGBY LEAGUE FOOTBALL CLUB	KIDSPORT FUNDING FOR VARIOUS PLAYERS	300.00
EFT64558	26/07/2018	RAJI BABU NARAYAN	KEY BOND REFUND	50.00
EFT64559	26/07/2018	CAPTIVATE GLOBAL (DIGITAL MARKETING ATC MPH UNIT TRUST)	FRONT COUNTER - HOLD MESSAGES 1/2 YEARLY CHARGES	1313.40
EFT64560	26/07/2018	RHONDA HARDY	REFUND OF EMPLOYMENT CONTRACT ALLOWANCE	1068.10
EFT64561	26/07/2018	WILD EYED PRESS	SUPPLY OF VARIOUS MERCHANDISE FOR RESALE AT THE ZIG ZAG CULTURAL CENTRE	811.95
EFT64562	26/07/2018	PERTH SPECIAL CHILDREN'S CHRISTMAS PARTY	ADVERTISING AND SPONSORSHIP SUPPORT FOR THE PERTH SPECIAL SCHILDREN'S CHRISTMAS PARTY	350.00
EFT64563	26/07/2018	HEALTHEZONE PTY LTD T/AS BAD BACKS WA	OFFICE FURNITURE SUPPLIES	479.00
EFT64564	26/07/2018	REMONDIS AUSTRALIA PTY LTD	WALLISTON TRANSFER STATION - FOR THE COLLECTION AND RECYCLING OF CARDBOARD	2047.22

Chq/EFT	Date	Name	Description	Amount
EFT64565	26/07/2018	FOXTEL	MONTHLY SUBSCRIPTION FEE - 28/06/18 - 27/07/18	210.00
EFT64566	26/07/2018	TANGOS NETBALL CLUB	KIDSPORT FUNDING FOR VARIOUS PLAYERS	150.00
EFT64567	26/07/2018	KALAMUNDA ELECTRICS	ELECTRICAL REPAIRS / MAINTENANCE FOR VARIOUS LOCATIONS	15221.67
EFT64568	26/07/2018	AAAC TOWING PTY LTD	TOWING SERVICES FEES	165.00
EFT64569	26/07/2018	DATATEL COMMUNICATIONS PTY LTD T/A ETTIS	ANNUAL TAGGING AND TESTING OF ELECTIRICAL APPLIANCES	2705.78
EFT64570	26/07/2018	JB HI-FI COMMERCIAL	VARIOUS ELECTRICAL / COMPUTER / ACCESSORY SUPPLIES	9120.09
EFT64571	26/07/2018	SAINT BRIGID'S NETBALL CLUB (SBNC)	KIDSPORT FUNDING FOR VARIOUS PLAYERS	300.00
EFT64572	26/07/2018	CLARK RUBBER MIDLAND	SUPPLY OF A BIG RIB RUBBER MATTING ROLL	1000.00
EFT64573	26/07/2018	POWERUP AUTO & INDUSTRIAL T/AS CHEMSOL AUSTRALIA PTY TD	SUPPLY OF QUICK CLEAN HEAVY DUTY SOLUTIOIN	570.00
EFT64574	26/07/2018	TRACY L DESTREE-THOMPSON	COUNCILLOR ALLOWANCE - 01/07/18 - 31/07/18	2212.51
EFT64575	26/07/2018	CUROST MILK SUPPLY	MILK SUPPLY FOR ADMINISTRATION CENTRE AND DEPOT	446.18
EFT64576	26/07/2018	ECOADVANCE	FINAL PAYMENT - AUDIT OF 62 NON-CONTESTABLE ELECTRICITY ACCOUNTS	3300.00
EFT64577	26/07/2018	NATURAL AREA MANAGEMENT & SERVICES	PLANT SUPPLY FOR STAGE 2 OF WOODLUPINE LIVING STREAM ENHANCEMENT WORKS	42022.51
EFT64578	26/07/2018	SMART URBAN PTY LTD	SUPPLY OF PARK / RESERVES SETTINGS	3025.00
EFT64579	26/07/2018	NICHOLAS ROUND	REIMBURSEMENT OF COSTS RELATING TO SHANDY - GRAFFITI WORKING DOG	450.00
EFT64580	26/07/2018	CAMERON BLAIR	COUNCILLOR ALLOWANCE - 01/07/18 - 31/07/18	2212.51
EFT64581	26/07/2018	GRANT THORNTON AUSTRALIA LTD	INTERIM AUDIT FEE FOR THE YEAR ENDED 30 JUNE 2018	2255.00
EFT64582	26/07/2018	A1 TROJAN PEST CONTROL	PEST CONTROL SERVICES FOR VARIOUS LOCATIONS	796.00

Chq/EFT EFT64583	Date 26/07/2018	Name URBIS PTY LTD	Description DESIGN SERVICES FOR KALAMUNDA ACTIVITY CENTRE PLAN & CAMBRIDGE RESERVE COMMUNITY	Amount 22146.57
			ENHANCEMENT PROJECT	
EFT64584	26/07/2018	NEVERFAIL SPRINGWATER LTD (ADMIN OFFICE)	BOTTLED WATER SUPPLIES / MAINTENANCE	27.65
EFT64585	26/07/2018	TALIS CONSULTANTS PTY LTD ATF TALIS UNIT TRUST	CONSULTING SERVICES - PAVEMENT TESTING AT HALE ROAD FORRESTFIELD & NOISE MEASUREMENT AT WALLISTON TRANFER STATION	10661.20
EFT64586	26/07/2018	STAN THE TYRE MAN (STAN'S TYRE SERVICE WA)	PLANT / VEHICLE PARTS	951.50
EFT64587	26/07/2018	CHRIS KERSHAW PHOTOGRAPHY	PHOTOGRAPHY - GAPP LAUNCH HARFIELD PARK 11 JULY 2018	330.00
EFT64588	26/07/2018	GOLDER ASSOCIATES PTY LTD	CONSTRUCTION SUPPORT SERVICES DURING CEMENT STABILISATION OF FOXTON BOULEVARD, HIGH WYCOMBE	5295.13
EFT64589	26/07/2018	HELEN MCCAULEY	HALL & KEY BOND REFUND	550.00
EFT64590	26/07/2018	NEXXIAL ECOLOGY PTY LTD	WEED CONTROL AT VARIOUS LOCATIONS	3740.00
EFT64591	26/07/2018	SUEZ RECYCLING & RECOVERY (PERTH) PTY LTD	BULK BIN SERVICES FOR GREEN AND MIXED WASTE COLLECTIONS AND DISPOSAL	940.23
EFT64592	26/07/2018	LADELLE PTY LTD	MERCHANDISE SUPPLIES FOR RESALE AT THE ZIG ZAG CULTURAL CENTRE	151.40
EFT64593	26/07/2018	FREMANTLE PRESS	12X COPIES OF 'A PLACE IN THE COUNTRY' FOR FRIENDS GROUP EDUCATION AND ENVIRONMENTAL INCENTIVES	599.88
EFT64594	26/07/2018	DAYTONE PRINTING PTY LTD	PRINTING OF BROCHURES / INVITES FOR VARIOUS LOCATIONS	2850.10
EFT64595	26/07/2018	THOMAS THERON	HALL & KEY BOND REFUND	500.00
EFT64596	26/07/2018	ALLPET PRODUCTS	SUPPLIIES OF PET PRODUCTS	121.57
EFT64597	26/07/2018	FINELINE SIGNS	REMOVE & REPLACE REFLECTIVE RED AND YELLOW REFLECTIVE STRIPING ON TWO FIRE APPLIANCES	422.40

Chq/EFT	Date	Name	Description	Amount
EFT64598	26/07/2018	MOKOH DESIGN	ASSORTED MERCHANDISE FOR RESALE AT THE ZIG ZAG CULTURAL CENTRE	385.35
EFT64599	26/07/2018	THE LUCKY CHARM	NEWSPAPERS / MAGAZINES SUPPLIES FOR VARIOUS LOCATIONS	77.95
EFT64600	26/07/2018	FOCUS MUSIC PTY LTD	HALL & GRAND PAINO BOND REFUND	610.00
EFT64601	26/07/2018	SEATADVISOR PTY LTD	MONTHLY TICKET SALES FEES AT KALAMUNDA PERFORMING ARTS CENTRE	201.03
EFT64602	26/07/2018	MARKET SOLUTIONS PTY LTD	AUSTRALIAN LOCAL GOVERNMENT CYCLING PARTICIPATION SURVEY 2018 RESEARCH BASE & ATTITUDINAL SURVEY	7700.00
EFT64603	26/07/2018	CLASSIC HOME & GARAGE INNOVATIONS PTY LTD	FOOTPATH DEPOSIT REFUND	2500.00
EFT64604	26/07/2018	ALPERSTEIN DESIGNS	MERCHANDISE SUPPLIES FOR RESALE AT THE ZIG ZAG CULTURAL CENTRE	221.32
EFT64605	26/07/2018	BLACKTREE TECHNOLOGY PTY LTD	RADIO ID & ACCESS TO THE CENTRAL PARK REPEATER SITE FOR 8 RADIOS	255.20
EFT64606	26/07/2018	NEW WATER WAYS INC	NEW WATER WAYS BUS TOUR	55.00
EFT64607	26/07/2018	BUFFALO GROUP PTY LTD T/A BOSSTON AUTO BODIES	SUPPLY AND FIT TRAY BACK AND TOOL MODULES TO REAR OF 2 FORD RANGER SINGLE CAB UTILILIES	28258.60
EFT64608	26/07/2018	MAIDSTONE (WA) PTY LTD T/AS VOGELS BUILDING	FOOTPATH DEPOSIT REFUND	2500.00
EFT64609	26/07/2018	PROJECT ENGINEERING (WA) PTY LTD	RETRO FIT PEWA HMI REINJECTION CONTROLLER AND ADDITIONAL PRESSURE SENSORS, MAR INJECTION SYSTEM AT HARTFIELD PARK	5908.43
EFT64610	26/07/2018	MSP ELECTRICAL (WA) PTY LTD	SUPPLY DRAWINGS FOR IRRIGATION CABINETS FOR TENDER DOCUMENTS	660.00
EFT64611	26/07/2018	SECURE PAY	TICKET TRANSACTION FEES	11.09
EFT64612	26/07/2018	GREEN PLANET GRASS	SUPPLY & INSTALL TURF AT FORRESTFIELD AND DISTRICTS BOWLING CLUB	39501.00
EFT64613	26/07/2018	JOHN LODGE T/A LANDCARE WEED CONTROL	SPRING WEED CONTROL AT VARIOUS LOCATIONS	1338.81
EFT64614	26/07/2018	VIC PARK JUNIOR FOOTBALL CLUB	KIDSPORT FUNDING FOR VARIOUS PLAYERS	150.00

Chq/EFT	Date	Name	Description	Amount
EFT64615	26/07/2018	TELSTRA SNP MONITORING PTY LTD	SECURITY MONITORING, EQUIPMENT AND REPAIRS TO VARIOUS LOCATIONS	1046.65
EFT64616	26/07/2018	BLUE STEEL ENTERPRISES PTY LTD T/A FRONTLINE FIRE & RESCUE EQUIPMENT	MAINTENANCE OF FIRE AND RESCUE EQUIPMENT	17337.75
EFT64617	26/07/2018	INSTANT WASTE MANAGEMENT	WASTE TRANSPORTATION SERVICES, HOOK LIFT BINS	12705.00
EFT64618	26/07/2018	AUS CHILL TECHNICAL SERVICES PTY LTD	SUPPLY AIR CONDITIONING REPAIRS AND INSTALLATION TO VARIOUS LOCATIONS	258.50
EFT64619	26/07/2018	BLUE FORCE PTY LTD	SUPPLY / INSTALLATION & MAINTAINENCE OF SECURITY SERVICES	13385.35
EFT64620	26/07/2018	LE GROVE LANDSCAPING	LANDSCAPING WORKS FOR THE DEVELOPMENT OF GRASS HOCKEY FIELD AT HARTFIELD PARK FORRESTFIELD	3722.65
EFT64621	26/07/2018	CLEARTECH WASTE MANAGEMENT PTY LTD	DISPOSAL OF HAZARDOUS WASTE AT WALLISTON TRANSFER STATION	1870.00
EFT64622	26/07/2018	CURNOW GROUP HIRE PTY LTD	UPGRADE OF EXISTING STREETLIGHTING AND PROVISION OF NEW STREETLIGHTING IN BOTH NARDINE CLOSE AND ASHBY CLOSE	13785.48
EFT64623	26/07/2018	FORTH CONSULTING PTY LTD	STRUCTURAL & HYDRAULICS SITE INSPECTION CONSULT FOR THE HARTFIELD HOCKEY CLUB UPGRADE FOR ELECTRICAL ENGINEERING CA SERVICE. FOR THE SERVICE DESIGN PHASE, FOR THE PROJECT	1556.50
EFT64624	26/07/2018	SOLARGAIN PV PTY LTD	FOOTPATH DEPOSIT REFUND	4000.00
EFT64625	26/07/2018	TAYLORED EXERCISE SOLUTIONS	KEY BOND REFUND	50.00
EFT64626	26/07/2018	HOUSE OF TICKETS PTY LTD	TICKET STOCK FOR BOCA PRINTER - BLUE, GREEN, YELLOW, PURPLE (1000 EACH)	168.00
EFT64627	26/07/2018	SLIMLINE WAREHOUSE	OFFICE DISPLAY SUPPLIES	96.77

Chq/EFT	Date	Name	Description	Amount
EFT64628	26/07/2018	NEARMAP AUSTRALIA PTY LTD	RENEWAL OF ADVANTAGE LGA TIER 1 JULY 2018 - 30 JUNE 2019	16500.00
EFT64629	26/07/2018	LEDA SECURITY PRODUCTS PTY LTD	SUPPLY AND INSTALLATION OF A BOOM GATE THE WALLISTON TRANSFER STATION	8445.80
EFT64630	26/07/2018	ADAM PACAN - PERTH WEDDING DJ	DJ FOR EMERGENCY SERVICES DINNER 2018	880.00
EFT64631	26/07/2018	E GYMNASTICS PTY LTD T/A SPIRIT GYMSPORTS	KIDSPORT FUNDING FOR VARIOUS PLAYERS	99.00
EFT64632	26/07/2018	DOUGLAS AUTOMOTIVE (WA) PTY LTD	WHEEL ALIGNMENT SERVICES FOR CITY VEHICLES	66.00
EFT64633	26/07/2018	EMBROIDERY HOUSE KALAMUNDA	EMBROIDERY ONTO SUPPLIED CARDIGANS & SHIRTS	99.00
EFT64634	26/07/2018	ABRUZZO & MOLISE SPORTING CLUB INC	FINAL PAYMENT - HIRE OF ABRUZZO MOLISE CLUB & EQUIPMENT FOR THE EMERGENCY SERVICES DINNER, JULY 21 2018	2015.00
EFT64635	26/07/2018	BIBLIOTHECA AUSTRALIA PTY LTD	ANNUAL SUPPORT MAINTENANCE FEE FOR 01/05/18 - 30/04/19	6166.41
EFT64636	26/07/2018	PICASSO PRINT & DESIGN PTY LTD	ARTWORK / PRINTING OF VARIOUS BROCHURES	880.00
EFT64637	26/07/2018	DOWSING GROUP PTY LTD	SUPPLY & LAY FOR CONCRETE PATHWAY MAINTENANCE & MISC. WORKS AT VARIOUS LOCATIONS	65149.37
EFT64638	26/07/2018	PAVEMENT MANAGEMENT SERVICES	PROGRESS PAYMENT - NETWORK DATA COLLECTION & REPORTING ON SEALED ROAD CONDITION SURVEY	57858.45
EFT64639	26/07/2018	WESTERN TREE RECYCLERS	GREEN WASTE PROCESSING SERVICES	11409.20
EFT64640	26/07/2018	BROOK & MARSH PTY LTD	REPLACEMENT OF PEGS AT 7, 31 & 32 HALE ROAD WATTLE GROVE	544.50
EFT64641	26/07/2018	PERTH ANGELS FOOTBALL CLUB INC.	KIDSPORT FUNDING FOR VARIOUS PLAYERS	150.00
EFT64642	26/07/2018	CORSIGN WA PTY LTD	SUPPLIES OF SIGNAGE AND RELATED EQUIPMENT	9405.00
EFT64643	26/07/2018	MANAGED RECHARGE	HYDROGEOLOGICAL CONSULTING FOR INJECTION BORE DESIGN AT HARTFIELD PARK RECREATION CENTRE	4070.00
EFT64644	26/07/2018	RECRUITWEST PTY LTD	HIRE OF TEMPORARY STAFF FOR DEPOT / ADMIN	5169.10

Chq/EFT	Date	Name	Description	Amount
EFT64645	26/07/2018	ANIMAL PEST MANAGEMENT SERVICES	FOX TRAPPING & REMOVAL OF TRAPS AND RABBIT BAITING AT VARIOUS LOCATIONS	4966.80
EFT64646	26/07/2018	HORIZON WEST LANDSCAPE & IRRIGATION PTY LTD	BIBBULMUN TRACK MAINTENANCE WORKSFOR VARIOUS TIMES	968.00
EFT64647	26/07/2018	STEVEN I & DONNA F RIDDELL	FOOTPATH DEPOSIT REFUND	4000.00
EFT64648	26/07/2018	BARRETT EXHIBITION GROUP PTY LTD	MANUFACTURE AND INSTALL REPLACEMENT SIGNS OF THE NORTHERN TERMINUS SIGN PANELS AT BIBBULMUM TRACK	778.68
EFT64649	26/07/2018	NYUNGAR.COM (NEVILLE COLLARD)	WELCOME TO COUNTRY GAPP LAUNCH - HARTFIELD PARK	400.00
EFT64650	26/07/2018	ROAD SPECIALIST AUSTRALIA	PLANT / VEHICLE PARTS - CONVEYOR CHAIN FLIGHT	259.60
EFT64651	26/07/2018	TENDERLINK.COM	TENDERLINK - RELEASE OF PUBLIC TENDERS THOUGH THE E-TENDER PORTAL	165.00
EFT64652	26/07/2018	BELGRAVIA LEISURE GROUP	COST REIMBURSEMENT FOR FACILITY AUDIT FOR KALAMUNDA WATER PARK	1100.00
EFT64653	26/07/2018	PLAY CHECK	SAFETY AUDIT OF PLAYGROUND AT JACARANDA SPRINGS, MAIDA VALE	495.00
EFT64654	26/07/2018	A PROUD LANDMARK PTY LTD	SUPPLY & INSTALL SOFTFALL AT TILLIA COURT RESERVE	902.00
EFT64655	26/07/2018	JBS&G AUSTRALIA PTY LTD	BRAND ROAD LANDFILL AUDIT	6457.00
EFT64656	26/07/2018	A J POWER	LEGAL EXPENSES	6853.00
EFT64657	26/07/2018	LUKE HARRIS	STUDY ASSISTANCE REFUND	800.00
EFT64658	26/07/2018	BUZZ ENTERPRISES PTY LTD T/A SIFTING SANDS	SUPPLY OF CLEAN SAND TO VARIOUS LOCATIONS	3337.40
EFT64659	26/07/2018	PEOPLE SOLUTIONS AUSTRALASIA PTY LTD	JOB SEARCH PROGRAM FOR STAFF	2750.00
EFT64660	26/07/2018	FOCUS AUDIOVISUAL PTY LTD	COUNCIL CHAMBERS VGA SIGNAL REPAIR	616.00
EFT64661	26/07/2018	EMPLOYEECONNECT PTY LTD	MONTHLY SOFTWARE AND SERVICE FOR PRO - JUNE 2018	5309.70
EFT64662	26/07/2018	SERPENTINE SPRING WATER	DRINKING WATER FOR ZZCC	30.00

Chq/EFT	Date	Name	Description	Amount
EFT64663	26/07/2018	ARROW CONTRACTING	REMOVAL OF FOLIAGE AND SPREADING OF MULCH AT WOODLUPINE BROOK RESERVE	5577.00
EFT64664	26/07/2018	LYCOPODIUM INFRASTRUCTURE PTY LTD	DETAIL DESIGN & DOCUMENTATION FOR HALE ROAD WIDENING & ENHANCEMENT	38137.28
EFT64665	26/07/2018	BARONESS HOLDINGS PTY LTD	REFURBISHMENT OF 71 ASSORTED STREET TREES WITHIN THE WATTLE GROVE AREA	6794.70
EFT64666	26/07/2018	TOUCHWOOD NURSERY	SUPPLY OF TREES FOR THE 2018 COMMEMORATIVE TREE PLANTING PROGRAM	5973.66
EFT64667	26/07/2018	IRON TECH INDUSTRIES	SUPPLLY OF 12 GALVANIZED TREE SURROUNDS FRAMES, AND X4 GALVANIZED HOLD DOWN STAKES	5082.00
EFT64668	26/07/2018	FITONIA PTY LTD AS TRUSTEE FOR THE SILVERSPRING TRUST T/A T J DEPIAZZI & SONS	SUPPLY OF MULCH FOR OPERATIONS CENTRE	15928.00
EFT64669	26/07/2018	COAST2COAST MOUNTS	SUPPLIES FOR RANGER SERVICES	516.55
EFT64670	26/07/2018	BRIDGESTONE & IRONMAN 4X4 MIDLAND	SUPPLY OF COMMERCIAL BULL BAR & SIDE STEP FOR RANGERS VEHICLE	2535.00
EFT64671	26/07/2018	BEPASSEY NOMINEES PTY LTD T/A BEACON EQUIPMENT	SUPPLY OF ONE AIR-RIDE SEAT AND FITTING KIT FOR RIDE-ON MOWER	2893.00
EFT64672	26/07/2018	TREE WATERING SERVICES	TREE WATERING SERVICES OF VARIOUS SITES	3584.00
EFT64673	26/07/2018	TAPPS CONTRACTING PTY LTD	REMOVE VERGE TREATMENTS IN PREPARATION FOR WATTLE GROVE STREET PLANTING PROGRAMME	9438.00
EFT64674	26/07/2018	THE PRINTING FACTORY	PRINTING OF BROCHURES FOR VARIOUS EVENTS	617.65
EFT64675	26/07/2018	D.E.C CONTRACTING	MULCH VEGETATION & WEED CONTROL AT VARIOUS LOCATIONS	9592.00
EFT64676	26/07/2018	ONQ DISTRIBUTORS	1 X 60 LT USED COOKING OIL DRUM PICK UP FOR HARTFIELD PARK RECREATION CENTRE	27.50
EFT64677	26/07/2018	SKATEBOARDING WA	SKATEBOARDING CLINIC AT HIGH WYCOMBE SKATE PARK FLEMING RESERVE	522.50
EFT64678	26/07/2018	BGC BUILDERS SUPPLIES PTY LTD	SUPPLY OF RAPID SET CONCRETE BAGS	537.16

Chq/EFT	Date	Name	Description	Amount
EFT64679	26/07/2018	CMG COMMUNICATIONS PTY LTD	PROFESIONAL COMMUNICATION & ADVISORY SERVICES FOR TWO UDIA AWARD SUBMISSIONS FOR HARTFIELD PARK REDEVELOPMENT	4356.00
EFT64680	26/07/2018	PR POWER PTY LTD	SUPPLY OF ONE ONLY PR-ECO L.E.D. LIGHTING TOWER FOR OPERATIONS CENTRE	25934.50
EFT64681	26/07/2018	EUROPEAN FOODS WHOLESALERS PTY LTD	COMPOSTABLE CUTLERY, BOLES, PLATES AND CUPS FOR THE CEO BREAKFAST	761.11
EFT64682	26/07/2018	TOWN TEAM MOVEMENT LTD	SPONSORSHIP OF THE TOWN TEAM MOVEMENT CONFERENCE 2018	2750.00
EFT64683	26/07/2018	BARCLAYS BUILDING SERVICE (WA) PTY LTD	FOOTPATH DEPOSIT REFUND	2500.00
EFT64684	26/07/2018	CURTIN STADIUM PAEDS PROGRAM	KIDSPORT FUNDING FOR VARIOUS PLAYERS	110.00
EFT64685	26/07/2018	MARINA MACHADO	HALL & KEY BOND REFUND	350.00
EFT64686	26/07/2018	CINDY GARLETT	HALL & KEY BOND REFUND	550.00
72285	11/07/2018	HOSPITAL BENEFIT FUND OF WA	PAYROLL DEDUCTIONS	178.10
72286	11/07/2018	MUNICIPAL EMPLOYEES UNION	PAYROLL DEDUCTIONS	809.76
72287	11/07/2018	TELSTRA CORPORATION	TELEPHONE EXPENSES	33020.22
72288	11/07/2018	WATER CORPORATION	WATER USE AND SERVICE CHARGE FEES	10040.59
72289	11/07/2018	BCITF	LEVY FEE - JUNE 2018	129497.65
72290	11/07/2018	CASH - KALAMUNDA LIBRARY	PETTY CASH REIMBURSEMENT	104.58
72291	11/07/2018	CASH - FORRESTFIELD LIBRARY	PETTY CASH REIMBURSEMENT	71.20
72292	11/07/2018	CASH - HARTFIELD PARK	PETTY CASH REIMBURSEMENT	311.60
72293	11/07/2018	LIVING CHURCH OF GOD LTD	KEY BOND REFUND - ID 67158	50.00
72294	25/07/2018	HOSPITAL BENEFIT FUND OF WA	PAYROLL DEDUCTIONS	178.10
72295	25/07/2018	MUNICIPAL EMPLOYEES UNION	PAYROLL DEDUCTIONS	809.76
72296	25/07/2018	TELSTRA CORPORATION	TELEPHONE EXPENSES	214.25
72297	25/07/2018	WATER CORPORATION	WATER USE AND SERVICE CHARGE FEES	22056.64
72298	25/07/2018	TOWN OF VICTORIA PARK	LSL RECOUP - CHARLENE POPPERWELL	11037.53
72299	25/07/2018	OFFICEWORKS SUPERSTORES PTY LTD	OFFICE SUPPLIES / STATIONERY	1216.95
72300	25/07/2018	CASH - ADMIN	PETTY CASH REIMBURSEMENT	915.97

Chq/EFT	Date	Name	Description	Amount
72301	25/07/2018	CASH - KPAC	PETTY CASH REIMBURSEMENT	96.05
DD39081.2	02/07/2018	WA LOCAL GOVERNMENT SUPERANNUATION PLAN	SUPERANNUATION CONTRIBUTIONS	203.47
DD39185.1	10/07/2018	WA LOCAL GOVERNMENT SUPERANNUATION PLAN	SUPERANNUATION CONTRIBUTIONS	105861.83
DD39185.2	10/07/2018	ANZ SMART CHOICE SUPER	SUPERANNUATION CONTRIBUTIONS	365.42
DD39185.3	10/07/2018	ANZ SUPER ADVANTAGE	SUPERANNUATION CONTRIBUTIONS	275.97
DD39185.4	10/07/2018	BENDIGO SMART START PERSONAL SUPER	SUPERANNUATION CONTRIBUTIONS	296.80
DD39185.5	10/07/2018	ESSENTIAL SUPER	SUPERANNUATION CONTRIBUTIONS	290.82
DD39185.6	10/07/2018	MEDIA SUPER	SUPERANNUATION CONTRIBUTIONS	79.79
DD39185.7	10/07/2018	MLC MASTERKEY SUPER GOLD STAR VERSION ACCOUNT	SUPERANNUATION CONTRIBUTIONS	371.68
DD39185.8	10/07/2018	IOOF PORTFOLIO SERVICE PERSONAL SUPERANNUATION	SUPERANNUATION CONTRIBUTIONS	197.96
DD39185.9	10/07/2018	AUSTRALIAN CATHOLIC SUPERANNUATION & RETIREMENT FUND (ACSRF)	SUPERANNUATION CONTRIBUTIONS	271.25
DD39339.1	24/07/2018	WA LOCAL GOVERNMENT SUPERANNUATION PLAN	SUPERANNUATION CONTRIBUTIONS	99601.07
DD39339.2	24/07/2018	ANZ SMART CHOICE SUPER	SUPERANNUATION CONTRIBUTIONS	426.05
DD39339.3	24/07/2018	ANZ SUPER ADVANTAGE	SUPERANNUATION CONTRIBUTIONS	275.97
DD39339.4	24/07/2018	IOOF PORTFOLIO SERVICE PERSONAL SUPERANNUATION	SUPERANNUATION CONTRIBUTIONS	354.28
DD39339.5	24/07/2018	BENDIGO SMART START PERSONAL SUPER	SUPERANNUATION CONTRIBUTIONS	296.80
DD39339.6	24/07/2018	ESSENTIAL SUPER	SUPERANNUATION CONTRIBUTIONS	325.66
DD39339.7	24/07/2018	MLC MASTERKEY SUPER GOLD STAR VERSION ACCOUNT	SUPERANNUATION CONTRIBUTIONS	386.72
DD39339.8	24/07/2018	AUSTRALIAN CATHOLIC SUPERANNUATION & RETIREMENT FUND (ACSRF)	SUPERANNUATION CONTRIBUTIONS	271.25
DD39339.9	24/07/2018	AMP SUPER	SUPERANNUATION CONTRIBUTIONS	61.75
DD39185.10	10/07/2018	POWERWRAP MASTER PLAN	SUPERANNUATION CONTRIBUTIONS	172.92
DD39185.11	10/07/2018		SUPERANNUATION CONTRIBUTIONS	236.67
DD39185.12	10/07/2018	PETER TUCATS SUPERANNUATION FUND	SUPERANNUATION CONTRIBUTIONS	950.65

Chq/EFT	Date	Name	Description	Amount
DD39185.13	10/07/2018	ONEPATH MASTERFUND	SUPERANNUATION CONTRIBUTIONS	240.77
DD39185.14	10/07/2018	THE TRUSTEE FOR DK ALWAYS SUPERANNUATION FUND	SUPERANNUATION CONTRIBUTIONS	505.52
DD39185.15	10/07/2018	UNISUPER	SUPERANNUATION CONTRIBUTIONS	76.21
DD39185.16	10/07/2018	KINETIC SUPERANNUATION LTD	SUPERANNUATION CONTRIBUTIONS	222.66
DD39185.17	10/07/2018	TWU SUPERANNUATION FUND	SUPERANNUATION CONTRIBUTIONS	252.77
DD39185.18	10/07/2018	CBUS SUPERANNUATION	SUPERANNUATION CONTRIBUTIONS	224.92
DD39185.19	10/07/2018	BWMT SUPERANNUATION FUND	SUPERANNUATION CONTRIBUTIONS	254.27
DD39185.20	10/07/2018	HESTA SUPER FUND	SUPERANNUATION CONTRIBUTIONS	95.71
DD39185.21	10/07/2018	REST SUPERANNUATION	SUPERANNUATION CONTRIBUTIONS	1662.65
DD39185.22	10/07/2018	BT SUPER FOR LIFE	SUPERANNUATION CONTRIBUTIONS	1829.64
DD39185.23	10/07/2018	COLONIAL 1ST STATE SUPERANNUATION	SUPERANNUATION CONTRIBUTIONS	538.60
DD39185.24	10/07/2018	AUSTRALIAN SUPERANNUATION	SUPERANNUATION CONTRIBUTIONS	4692.23
DD39185.25	10/07/2018	THE SABLE SUPERANNUATION FUND	SUPERANNUATION CONTRIBUTIONS	734.77
DD39185.26	10/07/2018	HOSTPLUS PTY LTD	SUPERANNUATION CONTRIBUTIONS	1061.04
DD39185.27	10/07/2018	AMPLIFE LIMITED	SUPERANNUATION CONTRIBUTIONS	1029.46
DD39339.10	24/07/2018	POWERWRAP MASTER PLAN	SUPERANNUATION CONTRIBUTIONS	172.92
DD39339.11	24/07/2018	REI SUPER	SUPERANNUATION CONTRIBUTIONS	236.67
DD39339.12	24/07/2018	PETER TUCATS SUPERANNUATION FUND	SUPERANNUATION CONTRIBUTIONS	950.65
DD39339.13	24/07/2018	ONEPATH MASTERFUND	SUPERANNUATION CONTRIBUTIONS	240.77
DD39339.14	24/07/2018	THE TRUSTEE FOR DK ALWAYS SUPERANNUATION FUND	SUPERANNUATION CONTRIBUTIONS	505.52
DD39339.15	24/07/2018	UNISUPER	SUPERANNUATION CONTRIBUTIONS	46.39
DD39339.16	24/07/2018	KINETIC SUPERANNUATION LTD	SUPERANNUATION CONTRIBUTIONS	218.96
DD39339.17	24/07/2018	TWU SUPERANNUATION FUND	SUPERANNUATION CONTRIBUTIONS	236.16
DD39339.18	24/07/2018	CBUS SUPERANNUATION	SUPERANNUATION CONTRIBUTIONS	231.71
DD39339.19	24/07/2018	BWMT SUPERANNUATION FUND	SUPERANNUATION CONTRIBUTIONS	254.27
DD39339.20	24/07/2018	HESTA SUPER FUND	SUPERANNUATION CONTRIBUTIONS	106.07
DD39339.21	24/07/2018	REST SUPERANNUATION	SUPERANNUATION CONTRIBUTIONS	1807.04

Chq/EFT	Date	Name	Description	Amount
DD39339.22	24/07/2018	COLONIAL 1ST STATE SUPERANNUATION	SUPERANNUATION CONTRIBUTIONS	592.05
DD39339.23	24/07/2018	BT SUPER FOR LIFE	SUPERANNUATION CONTRIBUTIONS	853.57
DD39339.24	24/07/2018	AUSTRALIAN SUPERANNUATION	SUPERANNUATION CONTRIBUTIONS	4988.69
DD39339.25	24/07/2018	THE SABLE SUPERANNUATION FUND	SUPERANNUATION CONTRIBUTIONS	489.84
DD39339.26	24/07/2018	HOSTPLUS PTY LTD	SUPERANNUATION CONTRIBUTIONS	948.15
DD39339.27	24/07/2018	AMPLIFE LIMITED	SUPERANNUATION CONTRIBUTIONS	987.55
				5084484.98
		<u>City of Kalamur</u>	nda Payroll	
F807113398479	10/07/2018	CITY OF KALAMUNDA PAYROLL	VARIOUS AWARDS TO 10 July 2018.	662,919.84
F807254121902	24/07/2018	CITY OF KALAMUNDA PAYROLL	VARIOUS AWARDS TO 24 July 2018.	617,421.05
				1,280,340.89

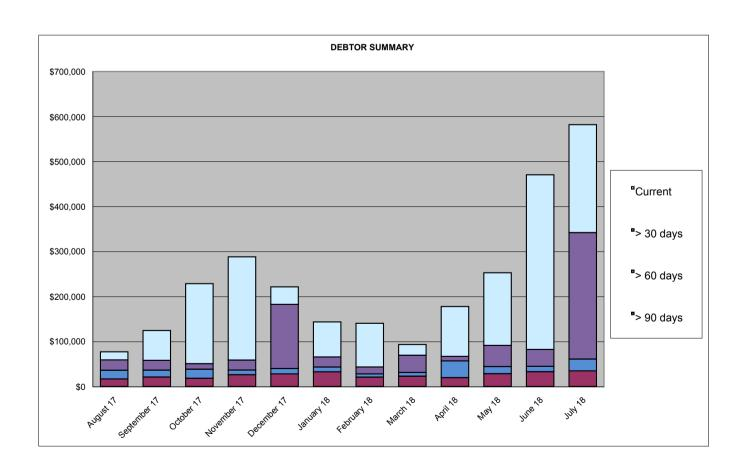
CITY OF KALAMUNDA

SUMMARY OF DEBTORS

FOR THE PERIOD ENDED 31st July 2018

Sundry Debtors Trial Balance - Summary Aged Listing

	> 90 days	> 60 days	> 30 days	Current	Total
August 17	\$16,644	\$19,298	\$22,937	\$17,910	\$76,788
September 17	\$20,928	\$15,367	\$21,633	\$66,214	\$124,143
October 17	\$18,194	\$20,151	\$12,226	\$177,561	\$228,132
November 17	\$26,143	\$10,309	\$22,124	\$229,043	\$287,618
December 17	\$27,840	\$12,063	\$142,304	\$38,766	\$220,973
January 18	\$32,525	\$10,603	\$22,322	\$77,713	\$143,163
February 18	\$20,762	\$7,064	\$15,369	\$96,892	\$140,087
March 18	\$22,834	\$8,284	\$38,129	\$23,773	\$93,020
April 18	\$19,674	\$36,986	\$10,065	\$110,649	\$177,374
May 18	\$28,412	\$15,815	\$46,892	\$161,174	\$252,292
June 18	\$32,833	\$11,788	\$37,582	\$387,557	\$469,760
July 18	\$34,520	\$26,301	\$280,772	\$239,486	\$581,079



	OUTV OF ICAL ANNING									
CITY OF KALAMUNDA										
	SUMMARY OF DEBTORS									
		FOR THE PERIOD ENDED	31st July 2018							
AMOUNT	DEBTOR	DETAILS	STATUS							
>90 days		l								
- Jo days	T	Г								
\$17,262.85	Kalamunda Club	Loan Instalment	Club seeking deferment - currently holding discussions with Finance							
\$7,685.59	Zig Zag Gymnastics^	Hall Hire	Cash Flow issues - Discussions held with Owner - self managed instalments							
\$2,323.25	Evolution Cheer & Dance^	Hall Hire	Cash Flow issues - self managed instalments							
\$1,456.14	Foothills Information and Referral Service	Lease / Electricity Expenses	Change of staff - original invoices not received - now in hand							
\$1,133.00	Keith Mortimer	Replacement cost of damaged street tree	Pending write-off of debt - not economical to pursue debt further							
\$1,047.26	Forrestfield Cricket Club	Electricity Expenses	Statement and copy invoices issued							
\$3,611.66	90+ Days Debts consisting of amounts	15 Debtors - average debt \$240.78	Debtors to be contacted to advise debt recovery action pending / final notices issued /							
, ,	under \$1,000.00.		debt with D&B or possible write-off of debt pending							
\$34,519.75	Total Debts 90+ Days									
>60 days										
\$16,089.00	Water Corporation*	Hazard Reduction Burns	Queries raised regarding purchase order - Business Unit responding							
\$4,731.00		Players Fees - Reserve Hire	Copy invoice emailed							
\$2,500.00		Planning Fees	Copy invoice mailed							
\$1,732.50		Replacement of Verge Tree	Debtor confirmed payment pending							
\$1,248.40		2 Debtors - average debt \$624.20	All debtors contacted by telephone / email / copy invoices mailed.							
\$26,300.90	Total Debts 60+ Days									
>30 days		ı								
\$216,689.85	Satterley Property Group	Works Bond / Maintenance Bond	Bank Guarantee received - invoice to be credited 01/08/18							
\$7,985.13	BMJ Hospitality Pty Ltd	Lease Fees / Water usage	Statement Issued							
\$5,900.54		Electricity usage	Statement Issued							
\$3,302.00	Hills District Callisthenics	Hall Hire	Statement Issued							
\$3,134.84	Department of Fire & Emergency	Fire Officer - Contribution to expenses	Statement Issued							
\$2,923.14	Zig Zag Gymnastics Pty Ltd	Lease Fees	Statement Issued							
\$2,619.50	Evolution Cheer & Dance^	Hall Hire	Statement Issued							
\$2,570.00		Membership Fees / Utility Expenses	Statement Issued							
\$2,491.12	Kalamunda & Districts Junior Football	Utilities	Statement Issued							
\$2,335.07	Dome Coffees Australia	Lease Fees / Water usage	Statement Issued							
\$2,191.12	Forrestfield United Soccer Club	Utilities	Statement Issued							
\$1,943.00	Katherine Rogers	Hall Hire	Statement Issued							
\$1,842.75	Forrestfield Sisdac	Hall Hire	Statement Issued							
\$1,831.05	Brazilian Jiu-Jitsu Legion	Hall Hire	Statement Issued							
\$1,749.02	Kalamunda United FC	Electricity usage	Statement Issued							
\$1,643.10	Early Bird Learning	Hall Hire	Statement Issued							
\$1,285.58	Kalamunda & Districts Football Club	Utilities	Statement Issued							
\$1,084.75	High Wycombe Amateur Football Club	Utilities	Statement Issued							
\$1,066.50	Lesmurdie Senior High School	Hall Hire	Statement Issued							
\$16,184.31	30+ Days Debts consisting of amounts under \$1,000.00.	50 Debtors - average debt \$324.69	Statements issued - large number due to End of Financial Year invoicing							
\$280,772.37	Total Debts 30+ Days									
, ,										
< 30 days										
\$243,778.72	Total of Current Debts									
\$4,292.28	Total of Accounts in Credit									
\$581,079,46	Total - Debtors Trial Balance									
PACKEN INTEREST										

ILY OF POOTNOTES

^{*} Denotes currently in negotiation of invoice amount and / or details

[^] Denotes payment arrangement in place

CITY OF KALAMUNDA

SUMMARY OF CREDITORS

FOR THE PERIOD ENDED 31 JULY 2018

Sundry Creditors Trial Balance - Summary Aged Listing

Month End	> 90 days	> 60 days	> 30 days	Current	Total
7/31/2017	\$7,214	-\$85	\$2,330	\$928,027	\$937,483
8/31/2017	\$11,870	\$24,652	\$232,335	\$1,318,300	\$1,587,157
9/30/2017	\$3,924	\$48,721	\$21,845	\$613,992	\$688,482
10/31/2017	\$9,241	\$3,450	\$25,817	\$1,182,360	\$1,220,868
11/30/2017	-\$806	\$28,733	\$12,953	\$637,757	\$678,637
12/31/2017	-\$56,248	\$112,765	\$45,257	\$796,722	\$898,496
1/31/2018	\$6,710	\$5,258	\$122,852	\$867,737	\$1,002,558
2/28/2018	\$1,890	\$40,937	\$29,239	\$2,798,433	\$2,870,498
3/31/2018	\$38,065	\$24,067	\$75,776	\$1,590,758	\$1,728,666
4/30/2018	\$39,403	\$23,826	\$306,301	\$1,121,313	\$1,490,842
5/31/2018	\$39,334	\$35	\$38,880	\$1,384,603	\$1,462,852
6/30/2018	\$61,398	\$78,812	\$176,898	\$2,688,142	\$3,005,250
7/31/2018	\$39,807	\$239	\$17,773	\$1,044,603	\$1,102,423

Comment

> 90 days Original invoices for YMCA of Perth, Abco Products & North Metropolitan Tafe

not received in Accounts to process

> 60 days Original Invoices not received for Supersonic Science invoices not in Accounts for processing

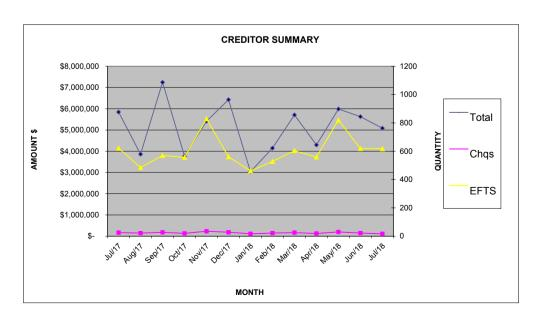
> 30 days These invoices are paid on the third fortnightly payment run.

Creditor Payments made

Month	Amount		Quantity				
WOTHT		\$	Cheques	EFTs	Total		
Jul-17	\$	5,846,091	25	622	647		
Aug-17	\$	3,859,524	22	485	507		
Sep-17	\$	7,246,066	27	570	597		
Oct-17	\$	3,766,484	20	557	577		
Nov-17	\$	5,412,342	35	829	864		
Dec-17	\$	6,427,319	28	561	589		
Jan-18	\$	3,034,896	17	461	478		
Feb-18	\$	4,148,129	22	528	550		
Mar-18	\$	5,709,513	25	604	629		
Apr-18	\$	4,294,934	19	559	578		
May-18	\$	5,988,484	30	820	850		
Jun-18	\$	5,628,881	22	619	641		
Jul-18	\$	5,084,485	17	618	635		

^{*}Excludes net staff payroll

^{*}Local suppliers are paid on 14 day terms.



^{*}Creditors on 30 day terms are paid on the 28th of the month following.

SUMMARY OF OUTSTANDING RATES

FOR THE PERIOD ENDED 31 JULY 2018

Rates Outstanding Debtors

	3rd Previous Year + Outstanding	2nd Previous Year Outstanding	Previous Year Outstanding	Current Outstanding	Total Outstanding	Previous Year Total Outstanding
30-Jun-18		Balance F	orward		\$2,048,010	\$1,413,452
31-Jul-18	\$533,913.35	\$251,718.55	\$1,086,267.97	\$31,926,450.22	\$33,798,350.09	\$32,382,830.26
31-Aug-18					\$0.00	\$19,230,682.84
30-Sep-18					\$0.00	\$17,603,166.06
31-Oct-18					\$0.00	\$14,914,997.96
30-Nov-18					\$0.00	\$13,353,964.59
31-Dec-18					\$0.00	\$8,226,887.75
31-Jan-19					\$0.00	\$6,964,609.49
28-Feb-19					\$0.00	\$3,468,662.49
31-Mar-19					\$0.00	\$2,889,268.43
30-Apr-19					\$0.00	\$2,626,795.46
31-May-19					\$0.00	\$2,531,157.96
30-Jun-19					\$0.00	\$2,048,009.53

\$36,333,316

Rates Outstanding as at 30/06/2018 \$2,048,010

Rate Levied 2018/19

Interim 2018/19 \$0
Back Rates \$0

Total Levies To Date for 2018/19 \$36,333,316

Total Collectable \$38,381,325

Total Collected to date \$4,582,975

Total Rates Outstanding \$33,798,350

Current Deferred Rates Amt (from Rate Reports) \$ 584,269

Total Rates amount to be collected not including deferred \$33,214,081

% of Rates Outstanding : 87.87%

% of Rates Collected : 12.13%

Bush Fire Advisory Committee Minutes 19 July 2018 - 1815

Function Room, City of Kalamunda Administration Building – 2 Railway Road, Kalamunda

1.0 **Opening of Meeting**

Cr Destree opened the meeting at 6:30pm. Welcome to new members Peter Varelis (City of Kalamunda Director Development Services), Warwick Martindale (SES Deputy Unit Manager) and Steve Lake (City of Kalamunda VBFB 1st Lieutenant).

2.0 **Attendance and Apologies**

Members:

Councillor – Cr. Tracy Destree (Presiding Member)	CT
Volunteer Bush Fire Brigade, Deputy Chief Bush Fire Control Officer – David Carroll	DC
Volunteer Bush Fire Brigade, Captain – Duncan Reynolds	DR
Volunteer Bush Fire Brigade, 1st Lieutenant – Steve Lake	SL
Volunteer Fire & Rescue Services, Captain – Tony Moiler	TM
Volunteer Fire & Rescue Services, Foreman – Brian McGinley	BM
Community Emergency Services Manager – Mike Ward	MW
State Emergency Services, Unit Manager – Cynthia Coventry	CC
State Emergency Services, Deputy Unit Manager – Warwick Martindale	WM
City Staff:	
Director Development Services – Peter Varelis	PV
Manager Community Safety Services – Michele Rogers	MR
Manager Parks and Environmental Services – Joanne Smith	JS
Customer Relations Officer – Katelyn Roddy-Dixon (Secretary)	KRD
Visitors:	
Manager Peoples Services – Virginia Miltrup	VM
Councillor – Cr. Michael Fernie (Deputy Member)	MF
Mayor – Cr John Giardina	JG
Apologies:	
Volunteer Bush Fire Brigade, Deputy Chief Bush Fire Control Officer – Sean Winter	SW
Department of Fire and Emergency Services, District Officer South East – Paul Southam	PS
Department of Biodiversity, Conservation and Attractions	

3.0 **Confirmation of minutes of the previous meeting**

Moved the minutes of the Bush Fire Advisory Committee held in Function Room at the City of Kalamunda on 15 March 2018, be confirmed as being true and accurate record, with one amendment. TM amended item 15.4 from "No relevant information to report", to read, "It was a quiet fire season."

Seconded: TM Moved: DR

4.0 Business arising from previous minutes

4.1 Council RESOLVED at 26 June 2018 OCM111/2018

That Council:

- 1) APPROVED the Chief Executive Officer to:
 - a) Investigate the legal and insurance implications of developing a register, as it relates to Bush Fire Brigade volunteers that may have had exposure to PFAS/PFOS chemicals in the course of their volunteer duties; and
 - b) Report findings and recommendation by mid-July to BFAC and then to Council.

The committee noted the legal and insurance implications of developing a register, as it relates to Bush Fire Brigade volunteers that may have had exposure to PFAS/PFOS chemicals (Attachment 1: File note – PFAS Register Response to Council Agenda Item June 2018 OCM).

Actions

- 4.1.1 The City to assist the Bush Fire Brigade with the task of locating former members. MW
- 4.1.2 The City to include SES members potentially exposed to PFAS/PFOS to be MW included within the Register.
- 4.1.3 Confirm with DFES on the status for PFAS Testing Program and its availability for MW members of the Volunteer Bush Fire Brigades.

RECOMMENDATION TO COUNCIL

4.14 Report the findings as noted in the file note to Council.

MR

MW

- 4.2 Action Items Carried Forward
 - 4.2.8 Provide a presentation to Council on the role of Councillors during emergencies MW

The City has requested DFES/OEM provide a presentation at the 18 September 2018 strategic session.

Noted.

4.2.9 DFES to provide a presentation to Council on major evacuation protocols

The City has requested DFES provide a presentation at the 18 September 2018

Noted.

strategic session.

4.2.10 The City of Kalamunda to use the positive outcomes of the Mundaring fire as a success case study to promote bush fire preparedness.

The Manager Customer and Public Relations in consultation with the Manager MR Community Safety Services will use this as a case study in the lead up to this year's fire season, to promote preparedness.

Noted.

5.0 Disclosure of Interests

No interests were declared

6.0 Correspondence

- 6.1 Minutes of Local Emergency Management Committee
 - 6.1.1 Minutes noted as part of the attachment through the Agenda. Both Committees has agreed to share information and minutes with each other.

 Noted.
- 6.2 Minutes of Working Group for TOR Review
 - 6.2.1 Minutes attached to the Agenda.

 Noted.

MR

6.3 Members Reports

6.3.1 Kalamunda BFB Officer Group for 2018 – Report attached (Attachment 2) containing the positions for the next 12 months.

DR

Noted.

6.3.2 The committee noted the City of Kalamunda Bush Fire Control Officer Appointments 2018/2019 (Attachment 3).

MW

Noted.

RECOMMENDATION TO COUNCIL

6.3.3 Submit to Council the Kalamunda Bush Fire Brigade Officer appointments.

MR

6.3.4 Submit to Council the City of Kalamunda Bush Fire Control Officer appointments for 2018/2019.

MW

7.0 Items for Committee Consideration / Discussion / Noting

7.1 Proposed Draft Terms of Reference (Attachment 4)

MR

The Manager Community Safety Services presented on the proposed changes to the committee's terms of reference, including a change of name to the Bush Fire and Emergency Management Advisory Committee. While maintaining its primary responsibility as defined under the *Bush Fires Act 1954*, the proposed changes will increase the committee's scope through the introduction of the following objectives:

- a) Brings the committee into line with Council's other advisory committees.
- b) Influence positive change in emergency preparedness.
- c) Increases the committee's accountability to Council, through improved reporting functions and increased member involvement.
- d) Allows the advisory committee to provide advice to Council on all aspects of emergency management within its sphere of expertise.
- e) Reduces the functional size of the committee to allow all agencies the opportunity to contribute.
- f) Improve the committees focus from agency reporting to making influencing positive change.

The member agencies on the committee discussed the proposed changes and noted the following key points in favour of the amendments:

- i. the main focus of the committee will remain on bush fire prevention and preparedness
- ii. the amendments recognise the broad scope of the committees membership
- iii. amendments provide the committee with a direct reporting mechanism to Council on critical matters
- iv. ensures the committee complies with both the Local Government Act 1995 and Bush Fire Act 1954.

ACTIONS

7.1.1 Brief the Bush Fire Brigade regarding the Draft Terms of Reference at their 7 MR August 2018 meeting.

7.1.2 Finalise the draft Terms of Reference, ensuring the committee maintains its MR primary focus before taking it to Council.

7.1.3 Reword item 6.3 of the draft Terms of Reference to allow deputy members to MR attend all meetings.

RECOMMENDATION TO COUNCIL

7.1.4 Council note BFAC has provided in principal support for the establishment of the Bush Fire Advisory Committee under the *Local Government Act 1995*, while maintaining its legislative mandate under *s67 Bush Fire Act 1954*.

MR

MR

7.1.5 Council approves the amending of the terms of reference to reflect this change.

ALL IN FAVOUR

Moved: TM Seconded: DR

7.2 Bush Fire Notice Gazetted

MR

The committee noted the amended Bush Fire Notice (attachment 5). The City sent the notice out with the rates.

Noted.

7.3 BART System

MW

The CEO provided a \$760 donation to the Volunteer Fire and Rescue Services assisting them fund the acquisition and operation of BART (Broadcast. Alert. Respond. Turnout) for a period of 12 months. BFAC members acknowledged the importance of the BART system with the following key points being noted:

- a) BART provides fire service units with an interactive communication system which allows crew members to receive and send updates on incidents
- b) DFES currently fund BART for the Volunteer Bush Fire Brigade but not for the Volunteer Fire and Rescue Services
- c) the Volunteer Bush Fire Brigade's licence will runout in less than 12 months.

RECOMMENDATION TO COUNCIL

7.3.1 Council write to the Commissioner of Fire and Emergency Services lobbying their support for the Volunteer Fire and Rescue Services to have access BART.

MR

ALL IN FAVOUR

Moved: SL Seconded: MW

7.4 Access to the City's Counselling Service PV

Counselling services provided through the City's Employee Assistance Program are now available to all Volunteers.

ACTION

Community the availability of Employee Assistance Program with the members of the Volunteer Bush Fire Brigade at their 07 August 2018 meeting.

7.5 Legislative Reform TD

VM

MR

Reform to the Occupation Health and Safety Act is beginning to take momentum, with a push to harmonise the laws, which protect the safety of workers across Australia. One of the principle changes proposed will be the recognition of volunteers under the Act.

8.0 Urgent business with the approval of the presiding member

8.1 Swallows at Bush Fire Brigade Station DR

The City of Kalamunda Volunteer Bush Fire Brigade station is experiencing problems with a rare swallow. The birds have nested in the joists and rafters above the station's vehicles. The swallows are defecating on the vehicles and equipment. The Bush Fire Brigade has used a variety of different methods including chilli powders, nest removal and spikes to prevent the birds from nesting. The measures taken have deterred the bids from nesting in the building. The Bush Fire Brigade is seeking assistance from the City resolve the matter.

ACTION

8.1.1 Seek assistance from the City's Facilities Management team to investigate and MR resolve the issue.

8.2 Bush Risk Map Planning (BRMP) JS

The Manager Parks and Environmental Services updated the Committee on the City's progress with the Bush Risk Map Planning (BRMP). Currently, the City is developing asset protection and mapping. City received funding for the development of the BRMP, treatment and assessment. Estimated time of completion June 2019.

ACTION

Presentation for the next meeting to provide an update from the Office of 8.2.1 Bushfire Risk Management (OBRM).

JS

8.3 Lockwood Road MF

Cr Fernie requested BFAC endorsement on the sealing of Lockwood Road. The Department of Biodiversity, Conservation and Attractions maintain the road. BFAC member agencies reported the road does not present a problem for their vehicles.

8.4 Calendar Committee Meetings TD

Cr Destree asked if the City maintained a calendar of committee meetings and other events. There have been a few instances were committee meetings have clashed.

ACTION

City has taken this on notice and will investigate the scheduling of meetings to 8.4.1 prevent were possible scheduling conflicts.

MR

8.5 Community Engagement TM

TM raised a concern that Community Engagement had slipped. All the brigades and the City are 'posting' their own message. The BFAC members agreed to collaborate on messaging to provide a unified and consistent message.

ACTION

8.5.1 The City's Public Relations Team to engage with the members agencies of the committee to create a collaboration to formalise the social media and other communications.

MR

9.0 **Date of Next Meeting**

Thursday the 15 of November 2018 at 6:30pm, City of Kalamunda Function Room Please submit all Reports by Close of Business, 8 November 2018

ALL

10.0 Closure

Presiding member closed the meeting at 8:02pm

File Number:	RA-BFC-019
Date:	11 July 2018
Officer:	Michele Rogers



File Note

Type of Meeting: Response to OCM 111/2018

Date: 11 July 2018

Subject: Legal and Insurance report on PFAs/PFOs register

Background

At its meeting of 26 June 2018, Council approved (resolution OCM 111/2018) to approve the Chief Executive Officer to undertake the following:

- a) Investigate the legal and insurance implications of developing register for the, Bush Fire Brigade volunteers that may have exposure to PFAS/PFOS chemicals in the course of their volunteer duties; and
- b) Report the findings and recommendations by mid-July to BFAC and then to Council.

Details

In response to the Council resolution, the City received the following legal and insurance advice:

- 1.0 Marsh Pty Ltd (City's Insurance Broker) advised:
 - a. there is no risk associated with the City keeping an internal register of potential exposure to PFAs/PFOs
 - b. keeping the register would not require consideration applied to the City's current insurance policy

- c. the City should take a proactive approach to risk reduction and exposure
- d. all claims will be assessed against the wording of the policy and it will be up to the insurer to accept or decline the claim.
- 2.0 The City's General Counsel advised the legal risk is low provided:
 - a. restrict access through a properly managed process where information is not released to the public and can only be accessed by pre-authorised staff
 - b. during the preparation of the register the City should make it clear through a written disclaimer that the City is taking a no liability position when collating data and creating the register. The disclaimer should state the intent of the City is to assist persons concerned about being potentially exposed to PFAs/PFOs, by ensuring they are kept up to date with subsequent information or feedback if it comes to hand in the future.

Conclusion and Recommendations

There is a low legal and insurance liability risk to the City through the creation of the register of volunteers exposed to PFAs/PFOs, provided the City clearly communicates the intent of the register.

Michele Rogers

shugero

Manager Community Safety Services

Kalamunda BFB Officer Group for 2018-19

Duncan Reynolds from Kalamunda BFB presents the management team for the brigade for the next 12 months:

• Captain: Duncan Reynolds

• 1st Lieutenant: Steve Lake

• 2nd Lieutenant: Bryan Martindale

• 3rd Lieutenant: Andrew Haselden

4th Lieutenant: John Idland

• 5th Lieutenant: Chris Hannah

• Training Officer: Kylie Howe

Hazard Reduction Officer: Nathan Miller

• Secretary: Andrew Haselden

• Treasurer: Edward Walter

• Equipment Officer: Andrew Stubbs

• Incident Support Team Officer: Jamie O'Neill

2018-19 Fire Control Officer Appointments

10 November 2017 GOVERNMENT GAZETTE, WA 5571 LG401 BUSH FIRES ACT 1954 City of Kalamunda APPOINTMENTS Restricted Powers It is hereby notified for public information that pursuant to Section 38 (4) of the Bush Fires Act 1954 that the following persons are appointed as Bushfire Control Officers for the City of Kalamunda with all powers of a Fire Control Officer except for control and extinguishment of bush fires— Nicholas Parry FCO 21 Chris Grubba FCO 22

BUSH FIRES ACT 1954 City of Kalamunda APPOINTMENTS It is hereby notified for public information that the following persons are appointed as Bushfire Control Officers for the City of Kalamunda, to administer the provisions of the Bush Fires Act 1954 and Regulations pursuant to section 38(1)—

Chief Bushfire Control Officer

Michael Ward

Deputy Chief Bushfire Control Officers

- Sean Winter—DCBFCO 1
- David Carrol—DCBFCO 2

Bushfire Control Officers City of Kalamunda —Full Powers

- Duncan Reynolds—Kalamunda Volunteer Bush Fire Brigade FCO 1
- Steven Lake Kalamunda Volunteer Bush Fire Brigade FCO 2
- Peter Wilson—FCO 3
- Philip Howe—FCO 4
- Michael Hall FCO 5
- Nicholas Parry FCO 6
- Robert Moiler—FCO 7

City of Kalamunda—Restricted Powers Pursuant to Section 38 (4) of the Bush Fires Act 1954 all powers of a Fire Control Officer except for control and extinguishment of bush fires—

- Tim Parry—FCO 8
- Julian Cole—FCO 9
- Gary MacMillan-Smith-Davies—FCO 10
- Megan Carter—FCO 11
- Sarah Zulberti—FCO 12
- Brenton Pope—FCO 13
- Philip Munckton—FCO 14

City of Kalamunda – Perth Airport – Submissions Summary Table

	Internal Department	City Response
1	Planning Consideration	Grogan Road is proposed to be closed which will result in traffic being diverted through the City's existing road network and in proximity of the City existing and developing industrial areas in Forrestfield. Regional level traffic modelling from Main Roads WA will need to take into consideration the impact of this closure and be accounted for in the planning and upgrades of the applicable road network.
2	Planning Consideration	Noise impacts (projected ANEF contours) including the construction of the new runway were taken into consideration prior to the finalisation of Scheme Amendment 82 – Dual Density Areas and in accordance with State Planning Policy 5.1 Land Use Planning in the Vicinity of Perth Airport (SPP5.1). Upon advice from Perth Airport, areas affected by future ANEF contours due to the proposed expansion were accounted for and in some cases withdrawn from the Dual Density zoning, to protect residents from undue noise exposure.
		While the ANEF contours provide a basis for the consideration of land use proposals, a more accurate reflection of aircraft noise is the N65 noise contours. This was expressed to the City and Council by Perth Airport in their presentation in April 2018. Consideration needs to be given to both ANEF and N65 noise contours when assessing the noise impacts to existing and future land uses.
3	Engineering Consideration	In relation to the construction activities identified in Volumes A Section 6 and Volume B section 18, among others, a Construction Management Plan is required prior to commencing work and is required to include the following impacts as they relate to the City of Kalamunda: 1. Construction vehicle movements and parking. 2. Site signage. 3. Control of access to site. 4. Management and prevention of debris on the road. 5. Drainage, groundwater and dewatering including Dewatering Management Plan. 6. Dust, vibration and noise management. 7. Operating times including presence on the road network.

4	Engineering Consideration	Volume B Section 18 proposes access during the construction period, as coming via Dubs Close, Hudswell Road, and Grogan Road, within the City of Kalamunda. The City requests close consultation to ensure that connections to the road network are to be designed and constructed to the specification and satisfaction of the City of Kalamunda to ensure safe access and egress for construction vehicles.
5	Engineering Consideration	The City requests a Haulage Management Plan be provided, detailing the haulage routes to be used within the City's boundary, volumes and tonnages of materials including subgrade, pavement, runway surface and demolition materials, preventative measures to prevent contaminated materials from leaving haulage vehicles, road capacity, and road safety. The plan should be: a) Prepared and submitted by Perth Airport to the City of Kalamunda to allow due consideration to occur prior to the commencement of associated works, and b) Implemented subject to endorsement of the plan. Works should not proceed if the plan has not been reviewed and endorsed. In addition, it is requested that Perth Airport contributes to the cost of road wear arising from the Haulage Management Plan and associated activities (referenced above), through payment to the City at a cost per tonne-kilometre rate independently calculated for the haulage based on the WALGA User Guide titled "Estimating the Incremental Cost Impact on Sealed Local Roads from Additional Freight Tasks – May 2015/Version No: 1". It is suggested at least 30 days prior to the commencement of haulage activities that Perth Airport enters
		into a Financial Agreement with the City which establishes the method of recording tonnages and volumes, submitting payment claims, and timing of payment.
6	Engineering Consideration	Part B Section 10 Hydrology in relation to dewatering indicates that a Dewatering Management Plan will be developed for the construction activities.
		Section 10.7.6 Environmental Impacts states (page 97) "Any dewatering activities that are required during the construction phase are likely to cause localised groundwater levels to decline." and (page 98) "It should be noted that a DMP would typically outline a regime of groundwater level and quality monitoring for comparison to a set of acceptance criteria. Where these criteria are not met, the mitigation is typically to

		cease dewatering until such a time as the construction dewatering can be carried out without causing the potential impacts". This appears to present an unknown risk to both the construction project and the short and long term impact on the environment. The MDP needs to include further assessment of the groundwater level impacts that can be managed within an accepted range without impacting the local environment, and further, to identify whether this affects the viability of construction overall. Refer also to the submission item regarding the Stormwater Management Plan.
7	Engineering Consideration	The impact of the proposed closure of Grogan Road has not been adequately modelled within the local area, nor have the local businesses and residents been suitably engaged to manage the impact. To determine impact on local traffic it is recommended a local Transport Impact Assessment is submitted to the City in accordance with the WAPC Transport Impact Assessment Guidelines. The recommendations of the assessment should be prepared in liaison with the City and should include reference to: c) The closure of Grogan Road, and d) The local road network including Abernethy Road bounded by Tonkin Highway and Kalamunda Road, and all access streets adjoining Abernethy Road. It is also recommended that a public consultation and engagement plan be prepared and implemented, specifically addressing the impact of the closure of Grogan Road. The consultation should include the businesses within the area bounded by Tonkin Highway, Dundas Road, Kalamunda Road, and Perth Airport. The purpose of the consultation is to ensure the businesses are well informed of the impacts of the closure and options for alternative routes. The consultation could also include the residents within the suburbs of High Wycombe, Forrestfield and Wattle Grove. Crossovers and access ways from Dubs Close, Hudswell Road, and Grogan Road, within the City boundary should be designed and constructed to the City of Kalamunda's specifications. It is requested that Perth Airport liaise with the City prior to any works commencing on roads and intersections within the boundaries of the City.

8	Health/Planning Consideration	The N65 noise events within the City will more than double in the western suburbs and become prevalent in other suburbs previously unaffected (Wattle Grove and Lesmurdie). The airport is requested to employ an independent consultant to conduct noise monitoring and forecasting within affected dwellings to determine the true extent of the noise impacts upon residents. Furthermore, Perth Airport is requested to provide a list of sensitive land uses (eg. child care, schools, aged care etc) that will be affected by the N65 contours and address the N65 impact on these sensitive land uses accordingly. Concurrently, the airport is recommended to explore opportunities to obtain funding for the implementation of an insulation scheme for the worst affected residences based on independent monitoring and analysis. The ground noise modelling indicates High Wycombe residents may experience increased noise from engine run ups and testing. The City recommends keeping these activities to the western side of the airport to eliminate any potential issues arising from this activity.
9	Environment Consideration	In relation to Volume B Section 10, there are a number of aspects of the Hydrology study that require additional analysis to manage the risks and impacts. The City of Kalamunda requires the following actions to address this, via a Stormwater Management Plan or similar: a) Demonstrate the effective management of water volume received from eastern catchments including Crumpet Creek (flowing into Southern Main Drain) and Poison Gully (flowing into Northern Main Drain). b) In respect of the design stormwater and flood levels, demonstrate that no net negative impact to the waterway environment will be experienced upstream of the Northern and Southern Main Drains. c) In respect to Munday Swamp, demonstrate how runway earthworks and inflows will be managed to limit scouring and negative water chemistry impacts on the swamp form, flora and fauna. Part B Section 10 Hydrology in relation to runoff from the runway, Page 97 states "The current runway designs also propose that some stormwater from the taxiway network is directed towards Munday Swamp. This water can carry particulate contaminants including hydrocarbons, surfactants, nutrients and sediments, which, if not intercepted and treated, will impact on the water quality within Munday Swamp and degrade habitat quality." The scope of potential treatment needed has not been identified, and there is a possibility that the proposed bio-filtration swales or similar would not provide suitable treatment and protection for both the groundwater

		and surface runoff. More information is needed to demonstrate the level of potential contaminants coming off the hardstand areas, and the type of treatment that can be introduced, thus preventing adverse impacts on the Munday Swamp, upper and downstream catchments that ultimately flow into the Swan River It is suggested Perth Airport demonstrate the level of potential contaminants carried by overland flow as an outcome of the New Runway Project and detail the type of treatment that will be required to manage and minimise impacts to the receiving environment. In regards to the proposed dewatering it is suggested Perth Aiport undertake further assessment of the groundwater level impacts that can be managed within an accepted range without impacting the local environment, and further, ensure that this does not adversely affect the viability of the overall construction of the New Runway Project.
10	Environment Consideration	 Volume B: Section 11 Flora and Vegetation outlines the removal of 293 hectares of vegetated habitat, of which 129 hectares is assessed as good to better. The loss of this habitat is a significant impact on the local environment and will result in increased fragmentation and limits long term survival of species. In this context, the following is requested: a) The offset proposals for TEC and listed species is considered a priority, and it is requested that Perth Airport acquire local bushland identified in the draft Forrestfield North Residential Precinct Local Structure Plan (the LSP) as Environmental Conservation. The LSP identifies priority species of national and state significance including <i>Conspermum undulatum</i>, TEC Banksia Woodland and Black Cockatoo
		 habitat. This localised acquisition within the neighbouring catchment will contribute to more successful ecological outcomes for local flora and fauna. b) Detailed information regarding the listed species and quantum of TEC impacted quantum is requested to determine the proportion of direct offset acquisition vegetation types and areas required. It is anticipated that at a one to one ratio, the City can accommodate all environmental offset acquisitions and restoration programs, including addressing residual impacts through restoration, research and educational programs.

		c) The City requests that the Australian Minister for Environment and Energy support Perth Airport in acquiring environmental offsets within the locality which is in keeping with the EPBC Act 1999 which encourages offsets to be sourced within the local environment to which it is lost. The City proposes that the land acquisition occur within the LSP area rather than land being purchased remotely from the Airport. Localised offsets is a superior outcome for the long term viability of priority species, the vegetation complexes that support them, and maintains, as best as possible, retention of local environmental benefits for the broader community.
11	Environment Consideration	With regard to Volume B: Sections 11 and 12 Flora and Vegetation, and Fauna:
		 a) The contribution to habitat enhancement within the Forrestfield area of the City in keeping with the Commonwealth Environmental Offsets Policy will assist with reserve and biodiversity corridor protection and restoration to offset loss of vegetated communities within the NRP. b) The City suggests collaboration in shared environmental education and community engagement programs to improve local environmental stewardship and knowledge. The delivery of shared projects and engagement of the local community will strengthen the protection and ongoing management of these important wetland and natural areas. c) The City advises that conservation areas in Forrestfield North are zoned urban under the Metropolitan Region Scheme and therefore worth more as an offset compared to rural zoned land. This means the amount of land Perth Airport requires as an offset may be reduced, thus saving cost and time locating alternative sites. d) The City requests Perth Airport to purchase any offsets required as part of the MDP within the Forrestfield North District Structure Plan precinct. e) The City also requests that a more recent flora and fauna survey be undertaken to fully understand the impacts to existing native flora and fauna and appropriately ascertain offset requirements.
12	Environment Consideration	With regard to Volume B: Section 15 Landscape and Visual, the City requests more information as to how visual amenity is to be addressed through landscaping and built form to the eastern boundary. It is suggested a vegetation buffer be installed on the eastern boundary, including the retention of cockatoo habitat trees and upgraded landscaping to the streetscape be considered in future works.



MINUTES

Kalamunda Aged Care Advisory Committee Held at 4.30pm on Wednesday 1 August 2018 Woodlupine Community Centre Woolworth Drive Forrestfield

1 Opening

The Chairman opened the meeting at 4.30pm.

2 Attendance and Apologies

Members

Malcolm Roberts (Chairman) - Aged Care Today Kalamunda (ACT) Cr Margaret Thomas - City of Kalamunda Cr Lesley Boyd - City of Kalamunda (arrived at 5.08pm) Ian Tarling - Kalamunda Community Learning Centre Ray Maher - Community Representative Helen Dymond - Divisional Manager Aged Care, RISE Beverley Love - Aged Care Today Kalamunda (ACT) Beverly Giumelli - Community Representative

Deputy Members

Cr Michael Fernie - City of Kalamunda

Ex officio Members

Rhonda Hardy - CEO, City of Kalamunda – Ex-Officio Peter Varelis, Director Development Services

Observers

Iris Jones Geof Irvin

2.2 Apologies

Cr John Giardina - Mayor, City of Kalamunda Matthew Hughes - Member for Kalamunda Ken Wyatt – Member for Hasluck

3 Questions or Deputations

Nil.

4 Confirmation of Minutes

That the Minutes of the Kalamunda Aged Care Advisory Committee Meeting held on 2 May 2018 as published and circulated, are confirmed as a true and accurate record of the proceedings.

Moved: Ray Maher

Seconded: Helen Dymond

Vote: CARRIED UNANIMOUSLY

5 Disclosure of Interests

5.1 Disclosure of Financial and Proximity Interest

- a. Members must disclose the nature of their interest in matter to be discussed at the meeting. (Section 5.56 of the *Local Government Act 1995*.)
- b. Employees must disclose the nature of their interest in reports or advice when giving the report or advice to the meeting. (Section 5.70 of the *Local Government Act 1995*.)

Nil.

5.2 Disclosure of Interest Affecting Impartiality

a. Members and staff must disclose their interest in matters to be discussed at the meeting in respect of which the member or employee had given or will give advice.

Nil.

6 Correspondence

6.1 Correspondence In

6.1.1 Letter – Hall & Prior – 20 July 2018 – Commencement Construction Karingal Green.

6.2 Correspondence Out

6.2.1 Nil.

CŒjtyo6K**klalamunda**la 280

7 Presentations

7.1 <u>Cambridge Road Update on Consultation Outcome – Peter Varelis</u>

The results of the visioning process resulted in the concept design that is currently out for public comment and will be the subject of Workshop. Officers advised it was imperative the project has community before the Minister will sign off of the transfer of the land.

KACAC Resolved:

- 1. To support the concept for Cambridge Reserve.
- 2. To submit a submission to be drafted by the CEO, circulated via email to members and submitted on behalf of KACAC.

Moved **Ian Tarling**

Seconded Ray Maher

Vote: Carried unanimously

7.2 <u>Heidelberg Park, Pomeroy Road – update – Peter Varelis</u>

KACAC Resolved:

- 1. To support a concept that would include an aged care facility and independent living units on site.
- 2. To support further feasibility be undertaken for a high and low density options on the site.

Moved **Beverley Love**

Seconded **Beverley Giumelli**

Vote: Carried unanimously

7.3 Wilkins Road Judicial review – Update Simon Di Rosso

A briefing was presented by General Counsel.

On the basis of the information provided by General Counsel KACAC recommends that Council:

CŒjtyo6K**klalamunda**la 2**8**1

Motion for Council Endorsement

The Kalamunda Aged Care Advisory Committee:

- 1. ADVISES Council Kalamunda Aged Care Advisory Committee has reconsidered its view about undertaking a judicial review.
- 2. ADVISES Council the risk and cost associated with undertaking a judicial review without detailed information about how the Minister made the decision is not in the wider public interest to pursue and requests Council not to authorise the Chief Executive Officer to lodge a judicial review into the Wilkins Road Amendment Decision with the Supreme Court of Western Australia.

8 Reports from City of Kalamunda

8.1 Officer Reports

Nil.

8.2 **Site Matrix Update**

8.2.2 Kalamunda Aged Care - Refer updates in Site Matrix

Kalamunda Aged Care - Site Matrix

The Chief Executive Officer provided an update on various sites.

Noting that Satterley Group have advise they are revisiting the aged care site and are speaking with an aged care provider about potential for development of an aged care facility in the site the allocated in the structure plan.

8.2.3 Chairperson to outline investigations of other sites

Malcom Roberts submitted a list of 31 sites/reserves across the City he has identified and requested the CEO to examine the feasibility of these sites for aged care.

9 General Business

9.1 **New Member request**

Cr Giardina has met with Mr Geoff Irvin and can attest to his interest in aged care. Mr Irvin has been invited to present to Kalamunda Aged Care Advisory Committee on his interest in being a member.

Cltityo6f(Klalamundala 282

Motion for Council Endorsement

That Kalamunda Aged Care Advisory Committee:

REQUEST Council to appoint Mr Geof Irvin to the Kalamunda Age Care Advisory Committee.

Moved Lesley Boyd

Seconded **Margaret Thomas**

Vote Carried Unanimously

9.2 **Retirement Living Forum**

Council has approved \$12,000 in the budget to hold a forum. The forum is scheduled for Saturday 3 November 2018.

Forum Guest Speakers:

Mr Ken Wyatt has accepted an invitation to open the forum and give a key note address.

Speaker Invitations issued:

- 1. Mr Chris How CEO Bethanie Accepted.
- 2. State Government Official Provide update on State Interagency working group. To be considered.
- 3. Others

Master of Ceremonies: (TBC)

Suggested Format discussed and a supported with suggestion on the 3rd key note speaker to be provided to the CEO:

Date	Saturday 3 November 2018
	Venue: Kalamunda Performing Arts Centre
9.30 -10.10	Registrations and morning tea
10.05 - 10.10	Opening and Introduction - MC
10.10 -10.15	Welcome from the Mayor
10.15 - 11.00	Key Note Address Ken Wyatt Minister for Aging
11.00 - 11.45	Key note – Mr Chris How CEO Bethanie
11.45 – 12.30	Key Note - TBC
12.30 - 1.15	Lunch break
1.15 – 2.00	State government spokesperson
2.00 - 3.00	Presentation from the City on its work on aged care
	developments to date.
	Q&A session
3.00	Closing and thanks – the Mayor
3.00 - 4.00	Networking

CŒjtyo6K**klalamunda**la 283

Recommendation

That KACAC

- 1. To accept the forum design as outlined and presented.
- 2. Members to provide ideas for a third key note speaker and to email the Chief Executive Officer by 14 August 2018.
- 3. Supports the Forum's afternoon session being in the format of a workshop, conducted by the City, exploring opportunities on progressing sites in Kalamunda for aged care.

10 Date of Next Meeting

Wednesday 31 October 2018

11 Closure

The meeting closed at 5.30pm.

Clītityo6fkklalamundala 264

Bush Fire Advisory Committee Minutes 19 July 2018 – 1815

Function Room, City of Kalamunda Administration Building – 2 Railway Road, Kalamunda

1.0 Opening of Meeting

Cr Destree opened the meeting at 6:30pm. Welcome to new members Peter Varelis (City of Kalamunda Director Development Services), Warwick Martindale (SES Deputy Unit Manager) and Steve Lake (City of Kalamunda VBFB 1st Lieutenant).

2.0 Attendance and Apologies

Members:

Councillor – Cr. Tracy Destree (Presiding Member)	CT
Volunteer Bush Fire Brigade, Deputy Chief Bush Fire Control Officer – David Carroll	DC
Volunteer Bush Fire Brigade, Captain – Duncan Reynolds	DR
Volunteer Bush Fire Brigade, 1 st Lieutenant – Steve Lake	SL
Volunteer Fire & Rescue Services, Captain – Tony Moiler	TM
Volunteer Fire & Rescue Services, Foreman – Brian McGinley	BM
Community Emergency Services Manager – Mike Ward	MW
State Emergency Services, Unit Manager – Cynthia Coventry	CC
State Emergency Services, Deputy Unit Manager – Warwick Martindale	WM
City Staff:	
Director Development Services – Peter Varelis	PV
Manager Community Safety Services – Michele Rogers	MR
Manager Parks and Environmental Services – Joanne Smith	JS
Customer Relations Officer – Katelyn Roddy-Dixon (Secretary)	KRD
Visitors:	
Manager Peoples Services – Virginia Miltrup	VM
Councillor – Cr. Michael Fernie (Deputy Member)	MF
Mayor – Cr John Giardina	JG

Apologies:

Volunteer Bush Fire Brigade, Deputy Chief Bush Fire Control Officer – Sean Winter SW Department of Fire and Emergency Services, District Officer South East – Paul Southam PS Department of Biodiversity, Conservation and Attractions

3.0 Confirmation of minutes of the previous meeting

Moved the minutes of the Bush Fire Advisory Committee held in Function Room at the City of Kalamunda on 15 March 2018, be confirmed as being true and accurate record, with one amendment. TM amended item 15.4 from "No relevant information to report", to read, "It was a quiet fire season."

Moved: DR Seconded: TM

4.0 Business arising from previous minutes

4.1 Council RESOLVED at 26 June 2018 OCM111/2018

That Council:

- 1) APPROVED the Chief Executive Officer to:
 - a) Investigate the legal and insurance implications of developing a register, as it relates to Bush Fire Brigade volunteers that may have had exposure to PFAS/PFOS chemicals in the course of their volunteer duties; and
 - b) Report findings and recommendation by mid-July to BFAC and then to Council.

The committee noted the legal and insurance implications of developing a register, as it relates to Bush Fire Brigade volunteers that may have had exposure to PFAS/PFOS chemicals (Attachment 1: File note – PFAS Register Response to Council Agenda Item June 2018 OCM).

Actions

- 4.1.1 The City to assist the Bush Fire Brigade with the task of locating former members. MW
- 4.1.2 The City to include SES members potentially exposed to PFAS/PFOS to be MW included within the Register.
- 4.1.3 Confirm with DFES on the status for PFAS Testing Program and its availability for MW members of the Volunteer Bush Fire Brigades.

RECOMMENDATION TO COUNCIL

4.14 Report the findings as noted in the file note to Council.

MR

- 4.2 Action Items Carried Forward
 - 4.2.8 Provide a presentation to Council on the role of Councillors during emergencies MW

The City has requested DFES/OEM provide a presentation at the 18 September 2018 strategic session.

Noted.

4.2.9 DFES to provide a presentation to Council on major evacuation protocols

MW

The City has requested DFES provide a presentation at the 18 September 2018 strategic session.

Noted.

4.2.10 The City of Kalamunda to use the positive outcomes of the Mundaring fire as a success case study to promote bush fire preparedness.

The Manager Customer and Public Relations in consultation with the Manager Community Safety Services will use this as a case study in the lead up to this year's fire season, to promote preparedness.

Noted.

5.0 Disclosure of Interests

No interests were declared

6.0 Correspondence

- 6.1 Minutes of Local Emergency Management Committee
 - 6.1.1 Minutes noted as part of the attachment through the Agenda. Both Committees has agreed to share information and minutes with each other.

Noted.

- 6.2 Minutes of Working Group for TOR Review
 - 6.2.1 Minutes attached to the Agenda.

 Noted.

MR

6.3 Members Reports

6.3.1 Kalamunda BFB Officer Group for 2018 – Report attached (Attachment 2) containing the positions for the next 12 months.

DR

Noted.

6.3.2 The committee noted the City of Kalamunda Bush Fire Control Officer Appointments 2018/2019 (Attachment 3).

MW

Noted.

RECOMMENDATION TO COUNCIL

6.3.3 Submit to Council the Kalamunda Bush Fire Brigade Officer appointments.

MR

6.3.4 Submit to Council the City of Kalamunda Bush Fire Control Officer appointments for 2018/2019.

MW

7.0 Items for Committee Consideration / Discussion/ Noting

7.1 Proposed Draft Terms of Reference (Attachment 4)

MR

The Manager Community Safety Services presented on the proposed changes to the committee's terms of reference, including a change of name to the Bush Fire and Emergency Management Advisory Committee. While maintaining its primary responsibility as defined under the *Bush Fires Act 1954*, the proposed changes will increase the committee's scope through the introduction of the following objectives:

- a) Brings the committee into line with Council's other advisory committees.
- b) Influence positive change in emergency preparedness.
- c) Increases the committee's accountability to Council, through improved reporting functions and increased member involvement.
- d) Allows the advisory committee to provide advice to Council on all aspects of emergency management within its sphere of expertise.
- e) Reduces the functional size of the committee to allow all agencies the opportunity to contribute.
- f) Improve the committees focus from agency reporting to making influencing positive change.

The member agencies on the committee discussed the proposed changes and noted the following key points in favour of the amendments:

- i. the main focus of the committee will remain on bush fire prevention and preparedness
- ii. the amendments recognise the broad scope of the committees membership
- iii. amendments provide the committee with a direct reporting mechanism to Council on critical matters
- iv. ensures the committee complies with both the Local Government Act 1995 and Bush Fire Act 1954.

ACTIONS

- 7.1.1 Brief the Bush Fire Brigade regarding the Draft Terms of Reference at their 7 MR August 2018 meeting.
- 7.1.2 Finalise the draft Terms of Reference, ensuring the committee maintains its MR primary focus before taking it to Council.
- 7.1.3 Reword item 6.3 of the draft Terms of Reference to allow deputy members to MR attend all meetings.

RECOMMENDATION TO COUNCIL

7.1.4 Council note BFAC has provided in principal support for the establishment of the Bush Fire Advisory Committee under the *Local Government Act 1995*, while maintaining its legislative mandate under *s67 Bush Fire Act 1954*.

MR

MR

7.1.5 Council approves the amending of the terms of reference to reflect this change.

ALL IN FAVOUR

Moved: TM Seconded: DR

7.2 Bush Fire Notice Gazetted

MR

The committee noted the amended Bush Fire Notice (attachment 5). The City sent the notice out with the rates.

Noted.

7.3 BART System

MW

The CEO provided a \$760 donation to the Volunteer Fire and Rescue Services assisting them fund the acquisition and operation of BART (Broadcast. Alert. Respond. Turnout) for a period of 12 months. BFAC members acknowledged the importance of the BART system with the following key points being noted:

- a) BART provides fire service units with an interactive communication system which allows crew members to receive and send updates on incidents
- b) DFES currently fund BART for the Volunteer Bush Fire Brigade but not for the Volunteer Fire and Rescue Services

c) the Volunteer Bush Fire Brigade's licence will runout in less than 12 months.

RECOMMENDATION TO COUNCIL

7.3.1 Council write to the Commissioner of Fire and Emergency Services lobbying their support for the Volunteer Fire and Rescue Services to have access BART.

MR

ALL IN FAVOUR

Moved: SL Seconded: MW

7.4 Access to the City's Counselling Service

PV

VM

MR

Counselling services provided through the City's Employee Assistance Program are now available to all Volunteers.

ACTION

7.4.1 Community the availability of Employee Assistance Program with the members of the Volunteer Bush Fire Brigade at their 07 August 2018 meeting.

7.5 Legislative Reform

TD

Reform to the Occupation Health and Safety Act is beginning to take momentum, with a push to harmonise the laws, which protect the safety of workers across Australia. One of the principle changes proposed will be the recognition of volunteers under the Act.

8.0 Urgent business with the approval of the presiding member

8.1 Swallows at Bush Fire Brigade Station

DR

The City of Kalamunda Volunteer Bush Fire Brigade station is experiencing problems with a rare swallow. The birds have nested in the joists and rafters above the station's vehicles. The swallows are defecating on the vehicles and equipment. The Bush Fire Brigade has used a variety of different methods including chilli powders, nest removal and spikes to prevent the birds from nesting. The measures taken have deterred the bids from nesting in the building. The Bush Fire Brigade is seeking assistance from the City resolve the matter.

ACTION

8.1.1 Seek assistance from the City's Facilities Management team to investigate and resolve the issue.

8.2 Bush Risk Map Planning (BRMP)

JS

MR

The Manager Parks and Environmental Services updated the Committee on the City's progress with the Bush Risk Map Planning (BRMP). Currently, the City is developing asset protection and mapping. City received funding for the development of the BRMP, treatment and assessment. Estimated time of completion June 2019.

ACTION

8.2.1 Presentation for the next meeting to provide an update from the Office of Bushfire Risk Management (OBRM).

JS

8.3 Lockwood Road

MF

Cr Fernie requested BFAC endorsement on the sealing of Lockwood Road. The Department of Biodiversity, Conservation and Attractions maintain the road. BFAC member agencies reported the road does not present a problem for their vehicles.

8.4 Calendar Committee Meetings

TD

Cr Destree asked if the City maintained a calendar of committee meetings and other events. There have been a few instances were committee meetings have clashed.

ACTION

8.4.1 City has taken this on notice and will investigate the scheduling of meetings to prevent were possible scheduling conflicts.

MR

8.5 Community Engagement

TM

TM raised a concern that Community Engagement had slipped. All the brigades and the City are 'posting' their own message. The BFAC members agreed to collaborate on messaging to provide a unified and consistent message.

ACTION

8.5.1 The City's Public Relations Team to engage with the members agencies of the committee to create a collaboration to formalise the social media and other communications.

MR

9.0 **Date of Next Meeting**

Thursday the 15 of November 2018 at 6:30pm, City of Kalamunda Function Room Please submit all Reports by Close of Business, 8 November 2018

ALL

10.0 Closure

Presiding member closed the meeting at 8:02pm

Application for Written Planning Advice



What information can I ask the City for advice on?

Examples of advice the City is able to provide the following information through a request for written planning advice:

- Zoning of a property/ zone objectives;
- To obtain details and copies of approved land uses and conditions of approval for a particular property;
- Policies that are applicable to a particular development or zone;
- General development requirements, including minimum/ average lot sizes for a particular lot/zone, for subdivision/development potential;
- Details of the level of information required to be submitted with an application for development approval;
- Any other general planning queries.

What information will not be provided through written planning advice?

Examples of information the City is unable to provide the following information through written planning advice include:

- Advice on behalf of another party (eg. A separate government authority).
- Definitive legal advice on planning or civil matters.
- Personal or confidential details, application information, or plans from a neighbour or unrelated person's property.
- Specific advice on proposed variations for a development that has not been formally lodged with the City and if a particular variation would be supported by the City, this can only be dealt with via the development application process.

Conditions

- 1. A fee of \$73.00 applies. (Please note that a surcharge of 0.46% is payable on all credit card payments)
- 2. The information is expected to be provided within 14 days of the next available Development Control Unit meeting, which occurs Tuesdays and Thursdays each week. If the request is complex, detailed, requires advice from an external party, or further investigation is required, it may take longer for the City to respond; in this instance the applicant will be advised as early as possible with an expected timeframe.
- 3. In the instance the requested information cannot be located the above fee is non-refundable.
- 4. To obtain copies of previously approved building permit plans please submit a <u>Building Plan</u> <u>Retrieval Form, which is located on the City's website or in person at the City's Administration Offices.</u>

IF ARRANGING FOR PAYMENT OVER THE PHONE, PLEASE FILL OUT THE LAST PAGE OF THIS DOCUMENT CLEARLY.

APPLICANT DETAILS							
Date://_		Email:					
Full Name:		Address:					
Mobile:		Applicant Signature:					
PROPERTY DETAILS							
Lot No:	Stre	et Name and No.	Suburb				
Applicant relationship to property (builder, owner, real estate agent, etc.):							
Applicant relationship to property (builder, owner, real estate agent, etc.): Please detail the specific advice/ information you are requesting:							

Please Note:

The City of Kalamunda uses information provided by other agencies and organisations to assist in its determination of Planning applications. The City is not the custodian of this information. If this information is requested, the City is not able to verify the accuracy of this information and questions of accuracy should be referred to the relevant custodian.

It is recommended that the following agencies or organisations should be contacted in relation to the following information where applicable:

Scheme Reserve Subdivision/amalgamation Bushfire Requirements Department of Fire and Emergency Services (DFES) Vegetation Removal Department of Environment and Regulation	in relation to the following information wi	пете аррисавте,
Airports Corporation Title searches, Memorial, Covenants, Caveats Notifications, Encumbrances, Land area Development within a Metropolitan Region Scheme Reserve Subdivision/amalgamation Bushfire Requirements Department of Planning / Western Australian Planning Commission Department of Fire and Emergency Services (DFES) Vegetation Removal Environmental licences and works approvals under the Environmental Protection Act 1986 Management of National Parks and State Forests Department of Parks and Wildlife Department of Parks and Wildlife	Public Drinking Water Source Areas (PDWSA)	Department of Water
Development within a Metropolitan Region Scheme Reserve Subdivision/amalgamation Bushfire Requirements Department of Planning / Western Australian Planning Commission Department of Fire and Emergency Services (DFES) Vegetation Removal Environmental licences and works approvals under the Environmental Protection Act 1986 Management of National Parks and State Forests Department of Environment and Regulation (DER) / Environmental Protection Agency (Element of Parks and Wildlife)	Aircraft Noise	· · · · · · · · · · · · · · · · · · ·
Scheme Reserve Subdivision/amalgamation Bushfire Requirements Department of Fire and Emergency Services (DFES) Vegetation Removal Environmental licences and works approvals under the Environmental Protection Act 1986 Management of National Parks and State Forests Planning Commission Department of Fire and Emergency Services (DFES) Department of Environment and Regulation (DER) / Environmental Protection Agency (Element of Parks and Wildlife)	·	Landgate
Vegetation Removal Environmental licences and works approvals under the Environmental Protection Act 1986 Management of National Parks and State Forests Department of Environment and Regulation (DER) / Environmental Protection Agency (El Department of Parks and Wildlife	Scheme Reserve	Department of Planning / Western Australian Planning Commission
Environmental licences and works approvals under the Environmental Protection Act 1986 Management of National Parks and State Forests (DER) / Environmental Protection Agency (El Department of Parks and Wildlife	Bushfire Requirements	
Forests	Environmental licences and works approvals	Department of Environment and Regulation (DER) / Environmental Protection Agency (EPA)
Sewer and water Availability Water Corporation	1	Department of Parks and Wildlife
	Sewer and water Availability	Water Corporation

Disclaimer:

This information produced by the City of Kalamunda in good faith and the City accepts no responsibility for any ramifications or repercussions for providing this information. Verification with the original Local Laws, Planning Schemes and other relevant documents is recommend for detailed references.

Office Use Only	
Officer Name:	DCU Date://
Reply Date://	Officer Signature:

Application Form – Request for Written Planning Advice				
Name on Credit Card:	_			
Card Number:	-			
Card Expiry:/ CVC Number:	-			
Type of Card: MasterCard or Visa (please circle one)				
Amount:\$				
Signature:				
Date:/				



MINUTES

KALAMUNDA ENVIRONMENTAL ADVISORY COMMITTEE 6PM THURSDAY 2 AUGUST 2018 FUNCTION ROOM 2 RAILWAY ROAD KALAMUNDA

1.0 OPENING OF MEETING – Presiding Member

The Chair welcomed all to the meeting at 6:05pm

2.0 ATTENDANCE AND APOLOGIES - Presiding Member

Attendance

Committee Members
Kevin Goss – Presiding Member
Mark Schilling – Deputy Presiding Member
Councillor Cameron Blair – Councillor Delegate
Victoria Laurie – Community Representative
Alison McGilvray – Community Representative
Peter Forrest – Community Representative

Staff

Joanne Smith – Manager Parks & Environmental Services Dallas Lynch – Coordinator Natural Environment Brett Byfield – KEAC Support Officer

Apologies

Councillor Brooke O'Donnell – Councillor Delegate Councillor Sara Lohmeyer – Councillor Delegate Rupert Duckworth – Community Representative

3.0 CONFIRMATION OF MINUTES

Ordinary Meeting of KEAC 3 May 2018

That the Minutes of the Ordinary Meeting of KEAC held on the 3 May 2018, as published and circulated, are confirmed as a true and accurate record of the proceedings.

Moved: Victoria Laurie Seconded: Peter Forrest Voted: Unanimous

Special KEAC Meeting 6 June 2018

That the Minutes of the Special KEAC Meeting held on the 6 June 2018, as published and circulated, are confirmed as a true and accurate record of the proceedings.

Moved: Victoria Laurie Seconded: Mark Schilling Voted: Unanimous

4.0 DISCLOSURE OF INTERESTS

4.1 **Disclosure of Financial and Proximity Interests:**

- a) Members must disclose the nature of their interest in matters to be discussed at the meeting. (Section 5.65 of the *Local Government Act* 1995)
- b) Employees must disclose the nature of their interest in reports or advice when giving the report or advice to the meeting. (Section 5.7 of the *Local Government Act 1995*)

Mark Schilling declared a Proximity Interest for Item 6.5 – Perth Airport Runway Project, as he works for Perth Airport, and is involved in the project. He will not vote in the item.

4.2 **Disclosure of Interest Affecting Impartiality**

a) Members and staff must disclose their interests in matters to be discussed at the meeting in respect of which the member or employee has given or will give advice.

5.0 CORRESPONDENCE

Nil

6.0 ITEMS FOR COMMITTEE CONSIDERATION – Presiding Member

6.1 LOCAL ENVIRONMENT STRATEGY

The Chair and Deputy Chair have worked with Parks & Environmental Services to revise the Local Environment Strategy draft that was discussed at the meeting of the 7th June 2018. At that meeting, the "Committee noted the status of the Local Environment Strategy, and the urgency in finalising the draft document. Rupert Duckworth and Kevin Goss will provide support to develop the Local Environment Strategy further."

Details

A workshop was held on the 5th June 2018, to finalise the Local Environment Strategy. The workshop allowed KEAC members to further refine the document and realign to requirements.

A briefing on the current status of the document will be provided.

Member Comment

The Manager Parks and Environmental provided a demonstration of the current Local Environment Strategy document. It was noted that wording still requires feedback and rewording, however the basic look of the document is appropriate.

A number of suggestions for improvement of the document, to make it more engaging to residents. Photos with people in them, breaking up of the statistics and quotes from residents to be highlighted throughout the document. It was also noted that the City of Kalamunda is starting on the process of rebranding, which may significantly affect the look of the document. Adjusting the title, in a similar manner to Kalamunda Achieving is the Community Strategic Plan, may improve connection with the community.

Overall, the Committee stated that the the document must inspire.

The decision was made that KEAC would nominate a Working Group to review the Local Environment Strategy, the Working Group to consist of:

Victoria Laurie Alison McGilvray Cameron Blair

The revised Local Environment Strategy will be submitted to the Special KEAC Meeting of the 6 September 2018.

6.2 LOCAL BIODIVERSITY STRATEGY

Background

The Local Biodiversity Strategy was approved in 2008. The document's specific actions under section 11, Potential Biodiversity Conservation Actions, were for implementation to 2012 It was to be reviewed and updated in 2013-14, which is yet to be done.

The Local Biodiversity fits underneath the Local Environmental Strategy, as one of the key linked strategies for environmental management in the City of Kalamunda. The full Local Biodiversity Strategy is available on the City of Kalamunda website.

Details

The Local Biodiversity Strategy is listed for review and updating in KEAC's work schedule for 2018, particularly relating to the targets set. It sets a foundation for prioritising future environmental management.

Following KEAC's 22 March 2018 review of the draft Public Open Space Strategy, the Chair and Deputy Chair met with the CEO, the Director Asset Services, Director Development Services, and the Manager of Community Services on the 24 April 2018 concerning identification of ecological viability of reserves. Discussion included:

- The future relationship between the Public Open Space Strategy and the Local Biodiversity Strategy, with the Local Biodiversity Strategy informing planning decisions involving the Public Open Space Strategy
- The Local Biodiversity Strategy explaining the larger story around City of Kalamunda Reserves, much as the Public Open Space Strategy does for recreation - including regional linkages, connectedness and corridors, representation of vegetation / ecological complexes, etc
- The Local Biodiversity Strategy also setting a vision for 'nature space' in the City of Kalamunda.

There was agreement in the meeting with that an updating of the biodiversity of reserves was important. The Manager of Parks & Environmental Services and the Coordinator Natural Areas are now working on a simplified template-driven methodology for updating the ecological assessments.

Member Comment

The Coordinator Natural Environment provided information to the meeting of current actions relating to the Biodiversity Strategy. An investigation of the 200 natural reserves, out of the 400 Reserves in total (the other 200 are active leisure reserves), to create Management Plans for them. Environmental Staff will also be gathering data to be included in the Local Biodiversity Strategy.

Once reserves have been reviewed, the Biodiversity Strategy will then be updated with the priority of the reserves. The updated Biodiversity Strategy will be a technical document, as compared to the Local Environment Strategy which is more an overview document.

There are a number of related plans, including the Street Tree Plan, and Bushfire Risk Masterplan.

Resolution

Noted progress relating to the Biodiversity Strategy.

6.3 SMART CITIES, GREEN CITIES

Smart Cities, Green Cities was discussed in the article at https://ugecviewpoints.wordpress.com/2015/06/11/smart-green-cities-can-we-enable-deeply-sustainable-urbanism-through-new-media-technologies/. An exerpt from the article is:

"Built on the increased scope of our technical understanding of urban emissions, is a change in how we understand the work of governing climate change at the local level. A top-down vision of climate action focused on the regulatory powers

of isolated local government agencies is being replaced by one that is horizontal, relational, and collaborative. This approach transforms relationships both inside and outside of local governments, by linking together traditionally siloized municipal agencies and also forging partnerships with civil-society and business actors (Aylett 2015)."

This item is to suggest ideas regarding how new Information Technology approaches can create a collaborative approach to the reduction of urban emissions.

Resolution

Noted, and will review in a future meeting.

6.4 JOINT MEETING WITH MUNDARING ENVIRONMENTAL ADVISORY COMMITTEE – STRATEGIC DISCUSSION

Background

Instigated by Alison McGilvray and organised by Christine Groom, an informal meeting of KEAC and Mundaring Environment Advisory Committee members was held on 24 June 2018. The purpose of the meeting was to explore what relationship could exist between the two committees and to compare how each operates.

Details

Attached is a record of the meeting, agreed between Kevin Goss on behalf of KEAC and Christine Groom for MEAC, and subsequently augmented by quotations and observations noted down by Vicki Laurie.

In summary, the meeting was largely devoted to hearing MEAC's story and quizzing its members on details, and on what made for their success. KEAC members learnt much from the discussion.

Three points stood out:

- 1. MEAC does much of its work through a subcommittee structure;
- MEAC has successfully incorporated environmental policies and strategies into a revised Local Planning Scheme (version 4) where they have greater strength; and
- MEAC places great store on staying true to its terms of reference and maintaining good relationships with Councillors.

Towards the end of the meeting those present agreed that there is merit in a cooperative KEAC-MEAC relationship that might include information exchange and joint projects, subject to respective Council approvals. Potential topics were nominated (see attached meeting record).

KEAC Members agreed among themselves that a useful first step could be MEAC representative(s) presenting to a KEAC meeting on what environmental strategies

/ policies are carried by Mundaring's LPS4 and how they were able to integrate them into this statutory planning scheme. This could be followed by sharing information on vegetation retention policy and feral pest management. Also, KEAC Members would like to see these meetings continue and believe that MEAC Members would feel the same.

Subsequent to the meeting Christine Groom suggested specific next steps, which are referred to KEAC for consideration:

In the medium term:

- Read minutes from each other's meetings available via LGA websites to keep up to date with current issues and look for opportunities to collaborate. Maybe make it a regular agenda item to briefly summarise KEAC activities at each MEAC meeting (and vice versa)?
- When relevant, make formal requests to attend EAC meetings to give a presentation or to provide advice on particular issues (e.g. bushfire safety vs conservation).
- When relevant, organise informal meetings between MEAC and KEAC members to discuss less controversial matters (eg embedding environmental elements into Kalamunda's town planning scheme).
- Consider collaborating on common issues and cross boundary issues by forming subcommittees or working groups.

In the short term:

- After KEAC's consideration of the issue of fox trapping, share outcomes with MEAC.
- A sit down meeting to be organised between KEAC and Toni Burbidge, Councillor and former planing officer, and Darren Murphy to go through Mundaring's Town Planning Scheme covering what it does today, how its applied and how it came about.

Resolution

KEAC resolves to:

• Take advice from MEAC on what environmental policies Mundaring's LPS4 covers, how they are applied and how this came about.

6.5 PERTH AIRPORT RUNWAY PROJECT

The Perth Airport Runway Project is a significant project that has a number of environmental impacts. The project has a large amount of documentation available at:

https://www.perthairport.com.au/Home/corporate/planning-and-projects/projects/new-runway-project/section-downloads

The documentation under Volume B is the relevant information.

The Manager Strategic Planning provided a presentation on the new Perth Airport Runway Project from a City of Kalamunda planning perspective. When the Perth Airport propose any big development application, then it becomes a major development plan. Legally have to advertise for 60 working days. The proposal has the potential for significant environmental and heritage impacts.

There is expected to be a 12% loss of Munday Swamp. Two listed natural heritage sites in the area, Munday Swamp and Forrestfield bushland. Offsets will need to be identified, and those offsets could potentially be found in Forrestfield North. 280 Conospernum offsets required, with 500 plants in Forrestfield North.

Perth Airport's current offset plan is to purchase land for environmental purposes outside of the metropolitan area, as the land is significantly cheaper. There is no proximity requirement for offsets. The decision making is logical, but it causes a significant effect to the metropolitan area. Conservation should be in proximity, rather than unrelated ecosystems. The issue now requires elevating to a State Government matter. There is an accumulative impact when an area is degraded.

The City of Kalamunda has requested a submission from KEAC. The timeframe for submission is by the 24 August 2018

Resolution

THAT KEAC is concerned about the impact of the New Runway on the local environmental values, and the prospect that the offsets will be outside of the region. KEAC representatives will brief the CEO on its concerns.

6.6 FORRESTFIELD NORTH ADVOCACY PROPOSAL

A briefing will be provided on KEAC's involvement in the Forrestfield North Advocacy.

Noted that information will be provided separately

7.0 URGENT BUSINESS WITH THE APPROVAL OF THE PRESIDING MEMBER

- Wattle Grove South Development
 - Peter raised residents are greatly concerned relating to the change from Special Rural to Industrial
 - Concerns about loss of habitat.
 - The Manager Strategic Planning noted Wattle Grove South was at the investigation stage only. Council now going out to the Community, seeking comment.

The Committee noted the process.

Fox trapping

Resolve that a Working Group consisting of Mark and Kevin work with the City of Kalamunda on the review of Fox Trapping, and provide findings at the November meeting.

Children's Climate Award

Noted that City of Kalamunda won an award for education.

8.0 DATE OF NEXT MEETING

6 September 2018

9.0 **CLOSURE 8:36pm**

To the Presiding Members & Councillors **10.1.1 Lot 95 Sundew Rd, Gooseberry Hill Proposed Retaining**Limestone wall

Having attended the Open Forum Meeting on the 14th August and therein finding it necessary to speak against certain statements that were made erroneously at that time, I believe it has already been decided that the wall will be erected, but to what height I am still not sure as there were conflicting versions given by the Shire representative, myself and Ken Birch.

As that is a 'fate au compli' I believe I have only one course of action to take and that is to appeal to the Council to ask for some consideration as a rate payer in the Kalamunda Shire that the retaining wall be setback 500m/m. This would at least provide some consideration during the construction of the wall as listed below and I cannot see that it would adversely affect achieving what my neighbour is seeking to achieve.

**** (On the boundary at the top end if a necessity to 500m/m at the top of the drive)

Firstly, it would ensure that the construction of the wall could be completed without impacting me by damage to my property.

Secondly, it would allow the builder to complete the wall without any necessity to enter my property. This is mainly to effect the finishing to the wall face that might not be completed otherwise and therefore provide a very substandard finish to what I am sure the Council are expecting when sanctioning the construction.

Thirdly, it will ensure the integrity of the ring drain escape which releases on the boundary at the top of the drive, which was installed together with the previous owner of Lot 95.

Alas, it appears that the view from my front door; which faces directly to the proposed wall and not my garages, has no relevance, but there is nothing I can do about that.

It does seem far more reasonable that all works be completed on my neighbour's property as the wall is for his benefit yet I will be the one left with the eyesore, as are most limestone walls in time.

I sincerely hope you can see that I merely want to reduce the likelihood of damage to my property during construction of the wall, and to negate the necessity of the Builder to enter my property for any purpose.

It does seem unreasonable that I have to allow the builder to enter my property to complete the works on a retaining wall on another property.

Am I disappointed the wall will be built, yes, but I see what my neighbour is trying to achieve, but I do not see why I have to be impacted for the construction be completed.

In time this wall, as with most limestone walls, will look dirty and ugly as shown in one of the photos already provided. I am assuming it is the standard flat block structure that is to be used as at this time but I have no idea what blocks are to be used.

So finally, I make this appeal to the Councillors, please make the setback of 500m/m from the boundary so the construction will impact me as minimally as possible.

Yours sincerely

Barrie Jones 25 Sundew Road, Gooseberry Hill, WA 6076 0418903655 btl@bigpond.net,au